

PUBLIC WORKS COMMITTEE REPORT 19-017

9:30 a.m.
Monday, December 2, 2019
Council Chambers
Hamilton City Hall
71 Main Street West

Present: Councillors L. Ferguson (Chair), J.P. Danko (Vice-Chair), C. Collins,

J. Farr, T. Jackson, S. Merulla, N. Nann, E. Pauls, M. Pearson, A.

VanderBeek and T. Whitehead

Also Present: Councillor M. Wilson

THE PUBLIC WORKS COMMITTEE PRESENTS REPORT 19-017 AND RESPECTFULLY RECOMMENDS:

- 1. Appointment of Committee Chair and Vice-Chair for 2020 (Item 1)
 - (a) That Councillor Danko be appointed as Chair of the Public Works Committee for 2020; and,
 - (b) That Councillor Merulla be appointed as Vice-Chair of the Public Works Committee for 2020.
- 2. Feasibility of Determining Out of Town Truck Traffic Using the Red Hill Valley Parkway and the Lincoln M. Alexander Parkway (PW16084(c)) (City Wide) (Item 7.1)

That Report PW16084(c), respecting the Feasibility of Determining Out of Town Truck Traffic Using the Red Hill Valley Parkway and the Lincoln M. Alexander Parkway, be received.

3. Red Hill Valley Project Integrated Environmental Monitoring Program Final Summary Update (PW18087(a)) (City Wide) (Outstanding Business List Item) (Item 7.2)

That Report PW18087(a), respecting the Red Hill Valley Project Integrated Environmental Monitoring Program Final Summary Update, be received.

4. Intersection Control List (PW19001(f)) (Wards 2 and 9) (Item 7.3)

That the appropriate By-law be presented to Council to provide traffic control as follows:

Intersection		Stop Control Direction		Class	Commente / Betition	\A/o = d	
St	reet 1	Street 2	Existing	Requested	Class	Comments / Petition	vvaru
	Section "E" Hamilton						
(a)	Liberty Street	Grange Street	None	SB	Α	Missing stop control, housekeeping	2
	Section "F" Stoney Creek						
(b)	Mud Street East	Second Road East	NB/SB	All	С	Converting to all-way stop – Clr approved	9
(c)	Mud Street East	Elevent h Road East	NB/SB	All	С	Converting to all-way stop – Clr approved	9

<u>Legend</u>

No Control Existing (New Subdivision) - NC

Intersection Class: A - Local/Local B - Local/Collector C - Collector/Collector

5. City of Hamilton Annual Collision Report - 2018 (PW19104) (City Wide) (Item 7.4)

That Report PW19104, respecting the City of Hamilton Annual Collision Report - 2018, be received.

- 6. Citizen Committee Report from the Hamilton Cycling Committee respecting a Website Domain Transfer (www.cyclehamilton.ca) (Item 7.6)
 - (a) That ownership of the website domain www.cyclehamilton.ca be transferred from the City of Hamilton to Cycle Hamilton, conditional upon the following:
 - (i) Cycle Hamilton's agreement that a link to the City of Hamilton's cycling web page will be maintained;
 - (ii) That the annual renewal fee payable to the registrar will be assumed by Cycle Hamilton; and,
 - (iii) That the website domain will be transferred back to the City of Hamilton in the event that Cycle Hamilton ceases to exist.

7. Friends of the Aviary Business Case Review and Extension of Agreement (PW17080(a)) (City Wide) (Item 9.1)

- (a) That \$25,000 be approved for immediate Ontario Building Code compliance and safety related repairs to the Aviary at 85 Oak Knoll Drive, Churchill Park to be funded from the Unallocated Capital Reserve (#108020);
- (b) That an increase to the Horticulture Section's base operating budget Dept ID #446036 by \$30,000 for the ongoing operating expenses relating to the care and maintenance of the Aviary and birds be approved and referred to the 2020 operating budget process for consideration;
- (c) That staff be authorized and directed to negotiate and enter into a lease agreement with the Royal Botanical Gardens for the continued use of the 85 Oak Knoll Drive building as an Aviary on such terms and conditions deemed appropriate by the General Manager, Planning and Economic Development Department, in consultation with the General Manager, Public Works Department, and in a form satisfactory to the City Solicitor;
- (d) That the General Manager, Planning and Economic Development Department or designate, acting on behalf of the City of Hamilton as Lessee, be authorized and directed to provide any consents, approvals and notices related to the lease agreement to be entered into with the Royal Botanical Gardens for the use of the 85 Oak Knoll Drive building;
- (e) That the City Solicitor be authorized and directed to complete the transaction related to the lease agreement to be entered into with the Royal Botanical Gardens for the use of the 85 Oak Knoll Drive building, including paying any necessary expenses, amending agreements and/or waiving terms and conditions, on such terms as the City Solicitor considers reasonable; and,
- (f) That the Mayor and City Clerk be authorized and directed to execute any required agreement(s) and ancillary documents, respecting the lease agreement with the Royal Botanical Gardens for the use of the 85 Oak Knoll Drive building, in a form satisfactory to the City Solicitor;

8. City of Hamilton Aviary Donation Consideration (PW19108) (City Wide) (Item 10.1)

(a) That the General Manager of Public Works, or their designate, be authorized and directed to request that the anonymous Donor provide a 12 month extension from the date of Council ratification in order for staff to complete a feasibility study, cost estimate and operational business plan prior to the potential acceptance of the \$1,000,000 donation to support the construction of a new City of Hamilton Aviary at Gage Park;

- (b) That the General Manager of Public Works, or their designate, be authorized and directed to request that the anonymous Donor provide a 36 month extension from the date of Council ratification to allow for the potential start of construction of a new City of Hamilton Aviary at Gage Park;
- (c) That \$110,000 be approved from Unallocated Capital Reserve Account #108020 for the completion of a feasibility study, cost estimate and operational business plan for a new City of Hamilton Aviary at Gage Park conditional upon the agreement of the anonymous Donor to both timeframe extensions; and,
- (d) That staff report back to the Public Works Committee with the results of the discussions with the Donor's representative.

9. Hamilton Cycling Committee Budget 2020 (PED19194) (City Wide) (Item 10.2)

- (a) That the Hamilton Cycling Committee 2020 base budget submission, in the amount of \$10,000, as described in Appendix "A" to Public Works Committee Report 19-017, be approved and referred to the 2020 budget process for consideration; and,
- (b) That, in addition to the base funding, a one-time budget allocation for 2020 of \$3,000 to support community events and initiatives that meet the mandate of the committee, funded by the Hamilton Cycling Committee reserve, be approved and referred to the 2020 budget process for consideration.

10. Delegation of Authority to Staff for Entering Data Exchange Agreement with Geotab Inc. (PED19228) (City Wide) (Item 10.3)

- (a) That Geotab Inc.'s request to share data with the City on the terms outlined in Appendix "B" to Public Works Committee Report 19-017, including the rights, responsibilities, obligations and covenants under the Agreement, which has been reviewed and approved by the City Solicitor or their designate, be approved; and,
- (b) That the General Manager of Planning and Economic Development Department, or his delegate, be authorized and directed, on behalf of the City, to negotiate, enter into and execute, any required agreement(s) and ancillary documents required to enter into a data exchange agreement with Geotab Inc., in a form satisfactory to the City Solicitor.

11. Bee City Designation for the City of Hamilton (PW19103) (City Wide) (Item 10.4)

- (a) That the Environmental Services Division, Parks and Cemeteries Section staff be authorized and directed to apply for Bee City Canada Designation in collaboration with community stakeholders;
- (b) That the resolution designating the City of Hamilton as a Bee City, attached as Appendix "C" to Public Works Committee Report 19-017, be adopted;
- (c) That \$1,000 for the annual cost of Bee City Canada membership renewal be accommodated within the existing Environmental Services Division, Parks and Cemeteries Section's annual operating budget and be funded from Account #55748, Dept ID 444005; and,
- (d) That the Mayor and City Clerk be authorized and directed to execute any required agreement(s) and ancillary documents for the Bee City Canada designation, with such terms and conditions in a form satisfactory to the City Solicitor;

12. Mohawk Road Municipal Class Environmental Assessment (PW19106) (Ward 12) (Item 10.5)

- (a) That the General Manager, Public Works, be authorized and directed to file the Mohawk Road (McNiven Road to Highway 403) Schedule C Municipal Class Environmental Assessment Environmental Study Report (ESR) with the Municipal Clerk for a minimum thirty (30) day public review period; and,
- (b) That upon completion of the minimum thirty (30) day public review period, the General Manager, Public Works, be authorized and directed to proceed with the implementation of the preferred alternative (attached as Appendix "D" to Public Works Committee Report 19-017), to be funded through the proposed Capital Budget Process for 2022 with construction scheduled for 2024.

13. Ward 1 Multi-Modal Connections Review (Item 11.1)

WHEREAS, Action 14 of the 2018 Council Approved Transportation Master Plan (TMP) is to integrate cycling infrastructure needs into the 10 Year Capital Budget for all road reconstruction, rehabilitation and new roads as guided by the updated Cycling Master Plan, with an emphasis on achieving physical separation;

WHEREAS, Action 15 of the TMP states that as part of the implementation of the cycling network, an evaluation of alternatives will be undertaken in order to select

routes which maximize safety for cyclists and promote continuity of the network across the City;

WHEREAS, a number of local and collector streets within Ward 1 offer the potential to improve connections for cyclists, provide improved connections to transit and, with minor modifications, improve safety for all road users;

WHEREAS, the concept of neighborhood greenways involves use of small scale measures such as traffic calming and signage to improve conditions for pedestrians and cyclists on residential streets with lower traffic volumes and potential for lower speeds;

WHEREAS, the changes to the arterial road network associated with Light Rail Transit will present opportunities for, and a demand for, improved multi-modal connections;

WHEREAS, initial candidates for multi-modal improvements or neighborhood greenway interventions include Pearl Street, Kent Street, Breadalbane Street, Leland Street, Emerson Street, Longwood Road South, and various intersections along King Street/Main Street;

WHEREAS, advance planning and design work is required to assess the current list of candidate opportunities for multi-modal connections in Ward 1 and subsequent consideration in the capital budgeting process;

THEREFORE, BE IT RESOLVED:

- (a) That staff be authorized and directed to undertake a review of opportunities for improved multi-modal connections in Ward 1 and report back to Public Works Committee with an implementation plan and costs for the resultant package of measures identified;
- (b) That the estimated cost of \$125,000 to retain a consultant to undertake a feasibility assessment and develop concept designs for short-listed opportunities be funded from the Ward 1 Reserve Fund (108051); and,
- (c) That the Mayor and City Clerk be authorized and directed to execute any required agreement(s) and ancillary documents, with such terms and conditions in a form satisfactory to the City Solicitor.

14. Transit Shelter Installation at Upper Paradise Road at Wingfield Place (Ward 14) (Item 11.2)

WHEREAS, the City of Hamilton's Transit Division's strategic direction is to make transit your first choice, by providing customer-focused service that is safe and reliable;

WHEREAS, the City of Hamilton's transit stops act as gateways to residents in accessing transit services and transit shelters provide weather protection for transit customers:

WHEREAS, the Transit Division has received requests from residents through the Ward 14 Councillor office in 2018, and 2019, to install a transit shelter at the subject location; and,

WHEREAS, the Ward 14 Councillor has confirmed support for the installation of a transit shelter at the subject location to meet the transit needs of Ward 14 residents;

THEREFORE, BE IT RESOLVED:

- (a) That staff be authorized and directed to install a transit shelter and transit shelter pad at the bus stop on the northeast corner of Upper Paradise Road and Wingfield Place, to be funded from the Ward 14 Area Rating Reserve Fund (108064) at a cost of approximately \$15,000, with the installation to take place during the transit shelter installation schedule in 2020; and,
- (b) That the Mayor and City Clerk be authorized and directed to execute any required agreement(s) and ancillary documents, with such terms and conditions in a form satisfactory to the City Solicitor.

15. Rosedale Elementary School Play Structure Improvements (Ward 4) (Item 11.3)

WHEREAS, since approximately 1998, the City of Hamilton has inspected and maintained a playground structure on property owned by the Hamilton Wentworth District School Board (HWDSB) at 25 Erindale Avenue, Hamilton (Rosedale Elementary School), which is used by both elementary school students and members of the public;

WHEREAS, the structure has reached end of life and the HWDSB has requested City assistance in disposing of the present structure and constructing a replacement structure; and,

WHEREAS, a formal agreement for the operation and maintenance of the proposed structure will be required for the public amenity on non-City owned lands;

THEREFORE, BE IT RESOLVED:

(a) That the disposal of the existing play structure, and the design and installation of a new play structure, at 25 Erindale Avenue, Hamilton

- (Rosedale Elementary School), to be funded from the Ward 4 Area Rating Reserve Fund (108054) to an upset limit of \$200,000, be approved; and,
- (b) That the Mayor and City Clerk be authorized and directed to execute any required agreement(s) and ancillary documents for the replacement and ongoing maintenance of the Play Structure located at 25 Erindale Avenue, with such terms and conditions in a form satisfactory to the City Solicitor.
- 16. Installation of Speed Cushions on Fairleigh Avenue, Emerald Street North, Rosslyn Avenue, Grosvenor Avenue South and William Street, Hamilton (Ward 3) (Item 11.4)

WHEREAS, a request respecting the installation of speed cushions on Fairleigh Avenue, Emerald Street North, Rosslyn Avenue, Grosvenor Avenue South and William Street was received:

THEREFORE, BE IT RESOLVED:

- (a) That staff be authorized and directed to install speed cushions at the following locations, to be funded from the Ward 3 Area Rating Reserve Fund (108053):
 - (i) At four locations on Fairleigh Avenue, Hamilton, at a cost not to exceed \$20,000;
 - (ii) At two locations on Emerald Street North, Hamilton, at a cost not to exceed \$10,000;
 - (iii) At two locations on Rosslyn Avenue, Hamilton, at a cost not to exceed \$10,000;
 - (iv) At two locations on Grosvenor Avenue South, Hamilton, at a cost not to exceed \$10,000; and,
 - (v) At one location on William Street, Hamilton, at a cost not to exceed \$5,000;
- (b) That the Mayor and City Clerk be authorized and directed to execute any required agreement(s) and ancillary documents to install speed cushions on Fairleigh Avenue, Emerald Street North, Rosslyn Avenue, Grosvenor Avenue South and William Street, with such terms and conditions in a form satisfactory to the City Solicitor.

17. Traffic Calming and Safety Measures through Installation of Bump-Outs on Barton Street East at Barnesdale Avenue North and Lottridge Street, Hamilton (Ward 3) (Item 11.5)

WHEREAS, a request respecting the conversion of the existing temporary bumpouts on Barton Street East at Barnesdale Avenue North and Lottridge Street to permanent traffic calming bump-outs was received; and,

WHEREAS, the intersection of Barton Street East and Lottridge Street has been identified by the Transportation, Operations and Maintenance Division as an intersection of concern through the Vision Zero Collision Counter Measure program,

THEREFORE, BE IT RESOLVED:

- (a) That staff be authorized and directed to design and construct permanent traffic calming bump-outs on Barton Street East at Barnesdale Avenue North and Lottridge Street;
- (b) That the design of the bump-outs on Barton Street East at Barnesdale Avenue North and Lottridge Street be completed in 2020 and incorporate landscaping features through consultation with Landscape Architectural Services, to be funded from the Vision Zero Action Plan Budget 2019, Engineering Priorities, Account Number 55973, Department ID 461011; and,
- (c) That funding for construction of the bump-outs on Barton Street East at Barnesdale Avenue North and Lottridge Street be submitted as part of the 2021 Capital Traffic Calming budget for consideration and approval by Council.

18. Conversion of Sanford Avenue from Delaware Avenue to Barton Street East from One-Way to Two-Way Traffic (Ward 3) (Item 11.6)

WHEREAS, a request respecting the conversion of Sanford Avenue from Delaware Avenue to Barton Street East, from one-way to two-way traffic was received; and,

WHEREAS, Sanford Avenue was identified in the Council approved Transportation Master Plan for two-way traffic consideration and ranked number five for conversion;

THEREFORE, BE IT RESOLVED:

(a) That staff be authorized and directed to convert Sanford Avenue between Delaware Avenue and Barton Street East from one-way to two-way traffic operations in conjunction with the scheduled reconstruction of Sanford Avenue between Main Street East and Cannon Street East in 2026, while

- incorporating the concepts of Vision Zero, Complete Streets and Safe Speed, Safe Streets design principles;
- (b) That staff be authorized and directed to retain a consultant to complete a detailed design, including consideration for cycling facilities, through public consultation in 2020, to be funded from the Vision Zero Action Plan, Engineering Priorities Account Number 55973, Department ID 461011; and,
- (c) That Engineering Services be authorized and directed to prepare the funding model to complete the conversion and reconstruction of Sanford Avenue as part of the 2026 Capital Budget.

19. Installation of Intersection Pedestrian Signals (IPS) in Ward 3 (Item 11.7)

WHEREAS, a request respecting the need to address the safety of pedestrian crossings to the Barton Branch of the Hamilton Public Library, Cathedral High School and at Sherman Avenue South and Dunsmure Road was received:

THEREFORE, BE IT RESOLVED:

- (a) That staff be authorized and directed to design and install Intersection Pedestrian Signals (IPS) in the following locations, to be funded from the Ward 3 Area Rating Reserve Fund (108053), to an upset limit of \$400,000:
 - (i) Barton Street East at the Barton Branch of the Hamilton Public Library;
 - (ii) Midblock on Wentworth Street North near King William Street at Cathedral High School (to be synched with traffic lights); and,
 - (iii) Sherman Avenue South and Dunsmure Road:
- (b) That the design of the Intersection Pedestrian Signals (IPS) be completed in 2020 and implemented by 2021; and,
 - (c) That the Mayor and City Clerk be authorized and directed to execute any required agreement(s) and ancillary documents, with such terms and conditions in a form satisfactory to the City Solicitor.

20. DARTS Master Operating Agreement Renewal (CONFIDENTIAL PW19110/LS19047) (City Wide) (Item 14.1)

(a) That the directions to staff respecting the DARTS Master Operating Agreement Renewal, be approved; and,

(b) That Report (PW19110/LS19047), excluding Appendix "A", respecting the DARTS Master Operating Agreement Renewal, remain confidential.

FOR INFORMATION:

(a) CHANGES TO THE AGENDA (Item 2)

The Committee Clerk advised of the following changes to the agenda:

5. COMMUNICATIONS (Item 5)

- 5.1 Correspondence respecting Item 9.1 Friends of the Aviary Business Case Review and Extension of Agreement (PW17080(a))
 - 5.1(c) Marlena Sokolowska
 - 5.1(d) Sara Shwadchuck
 - 5.1(e) Stephanie Brown and Tom Priestly, Friends of the Aviary
 - 5.1(f) Tom Priestly, Friends of the Aviary

Recommendation: Be received and referred to the consideration of Item 9.1.

12. NOTICES OF MOTION (Item 12)

12.1 Feasibility of Implementation of a Digital Automated Information System on the Lincoln Alexander Parkway and Red Hill Valley Parkway (City Wide)

The agenda for the December 2, 2019 Public Works Committee meeting was approved, as amended.

(b) DECLARATIONS OF INTEREST (Item 3)

There were no declarations of interest.

(c) APPROVAL OF MINUTES OF THE PREVIOUS MEETING (Item 4)

(i) November 18, 2019 (Item 4.1)

The Minutes of the November 18, 2019 meeting of the Public Works Committee were approved, as presented.

(d) COMMUNICATIONS (Item 5)

Communication Items 5.1(a) to 5.1(f), listed as follows, were received and referred to the consideration of Item 9.1:

- (i) Correspondence respecting Item 9.1 Friends of the Aviary Business Case Review and Extension of Agreement (PW17080(a)) (Item 5.1)
 - (1) Maureen Shragie (Item 5.2(a))
 - (2) Patricia Powell (Item 5.2(b))
 - (3) Marlena Sokolowska (Added Item 5.2(c))
 - (4) Sara Shwadchuck (Added Item 5.2(d))
 - (5) Stephanie Brown and Tom Priestly, Friends of the Aviary (Added Item 5.2(e))
 - (6) Tom Priestly, Friends of the Aviary (Added Item 5.2(f))

For further disposition of this matter, refer to Items 7 and (g)(i).

(e) CONSENT ITEMS (Item 7)

(i) Hamilton Cycling Committee Minutes - October 2, 2019 (Item 7.5)

The Minutes of the October 2, 2019 meeting of the Hamilton Cycling Committee, were received.

(f) PUBLIC HEARINGS / DELEGATIONS (Item 8)

(i) Tom Ker respecting Various Road Infrastructure Concerns and the Storm Sewer Remediation Project (approved on November 4, 2019) (Item 8.1)

Tom Ker addressed the Committee respecting Various Road Infrastructure Concerns and the Storm Sewer Remediation Project.

The delegation by Tom Ker, respecting Various Road Infrastructure Concerns and the Storm Sewer Remediation Project, was received.

(g) STAFF PRESENTATIONS (Item 9)

(i) Friends of the Aviary Business Case Review and Extension of Agreement (PW17080(a)) (City Wide) (Item 9.1)

Sam Scarlett, Manager, Forestry and Horticulture, addressed Committee respecting Report PW17080(a), Friends of the Aviary Business Case Review and Extension of Agreement, with the aid of a presentation.

The presentation, respecting Report PW17080(a), Friends of the Aviary Business Case Review and Extension of Agreement, was received.

A copy of the presentation is available on the City's website at www.hamilton.ca or through the Office of the City Clerk.

For further disposition of this matter, refer to Item 7.

(h) NOTICES OF MOTION (Item 12)

The following Notice of Motion was introduced:

- (i) Feasibility of Implementation of a Digital Automated Information System on the Lincoln Alexander Parkway and Red Hill Valley Parkway (City Wide) (Added Item 12.1)
 - (a) That Transportation, Operations and Maintenance staff be directed to undertake a feasibility study for the implementation of a digital automated information system that provides incident and travel time information to road users on the Lincoln Alexander Parkway and Red Hill Valley Parkway and report back to the Public Works Committee in September 2020 with a proposal for funding and implementation; and,
 - (b) That staff be directed to consult with the Ministry of Transportation Ontario on co-ordinating incident management messaging as part of a digital automated information system.

(i) GENERAL INFORMATION / OTHER BUSINESS (Item 13)

(i) Amendments to the Outstanding Business List (Item 13.1)

The following amendments to the Public Works Committee's Outstanding Business List, were approved:

- (a) Items Requiring a New Due Date:
 - (i) Additional Report on Vision Zero Item on OBL: AP Current Due Date: December 2, 2019 Proposed New Due Date: January 13, 2020
- (b) Items Considered Complete and Needing to be Removed:
 - (i) Annual Clean and Green Strategy Progress Update 2018 Year-End Update addressed as Item 1 of Public Works Committee Report 19-009 (PW19050) Annual reporting requirement added to Environmental Services Division's annual workplan, so the Outstanding Business List Item can be removed. Item on OBL: H

- (ii) Review and Update Option 4 of Strategic Renewal and New Construction Strategy within the Use, Renovation and Replacement Study of Hamilton Recreation and Public-Use Facilities (every five years)
 2018 Report addressed as Item 14 of Public Works Committee Report 18-010 (PW18065)
 Quinquennial (every 5 years) reporting requirement added to Energy, Fleet and Facilities Management Division workplan, so the Outstanding Business List Item can be removed.
 Item on OBL: A
- (iii) Annual Report on Watermain Breaks
 2018 Report addressed as Item 3 of Public Works
 Committee Report 19-010 (PW19060)
 Annual reporting requirement added to Hamilton Water
 Division's annual workplan, so the Outstanding Business List
 Item can be removed.
 Item on OBL: AI
- (iv) Friends of the Aviary Business Case Review and Extension of Agreement Addressed as Item 9.1 on today's agenda (PW17080(a)) Item on OBL: AM
- (v) Bee City Designation for the City of Hamilton Addressed as Item 10.4 on today's agenda (PW19103) Item on OBL: AW

(j) PRIVATE AND CONFIDENTIAL (Item 14)

Committee determined that discussion of Item 14.1 was not required in Closed Session, so the item was addressed in Open Session, as follows:

(i) DARTS Master Operating Agreement Renewal (CONFIDENTIAL PW19110/LS19047) (City Wide) (Item 14.1)

For further disposition of this matter, refer to Item 20.

(k) ADJOURNMENT (Item 15)

There being no further business, the Public Works Committee was adjourned at 10:52 a.m.

Public Works Committee Report 19-017

December 2, 2019 Page 15 of 15

Respectfully submitted,

Councillor L. Ferguson Chair, Public Works Committee

Alicia Davenport Legislative Coordinator Office of the City Clerk

CITY OF HAMILTON

2020

ADVISORY COMMITTEES

BUDGET SUBMISSION

Hamilton Cycling Committee (HCyC)

PART A: General Information

ADVISORY COMMITTEE MEMBERS:

Jeff Axisa	Kevin Vander Muelen
Kate Berry	Joachim Brouwer
Roman Caruk	Sharon Gibbons
Yaejin Kim	Kevin Love
Ann McKay	Linda Meerveld
Jessica Merolli	Cora Muis
William Oates	Chris Ritsma
Christine Yachouh	

MANDATE:

The purpose of the Hamilton Cycling Committee (HCyC) is to advise the City Government on all matters related to cycling, to monitor implementation of the Hamilton Cycling Master Plan, to encourage and participate in planning for bicycling facilities, to encourage citizens to cycle instead of drive, to educate the public on the benefits and necessities of cycling, and to integrate the work of neighbouring municipal bicycle committees.

PART B: Strategic Planning

STRATEGIC OBJECTIVES:

The Committee's goals are:

- Review progress in implementing the City of Hamilton Cycling Master Plan and to take action to influence progress if necessary;
- Ensure community input on specific details associated with implementing the Master Plan;
- Ensure that cycling needs are emphasized in all transportation related decisions;
- Encourage legislation and policy changes that are supportive of cycling;
- Promote cycling for transportation and recreation through relevant events;
- Educate the public on the benefits, necessities and safety aspects of cycling;
- Assist in establishing secure, adequate bicycle parking facilities;
- Represent the cycling community at City of Hamilton sponsored functions/events;
- Encourage the formation of, and liaise with other municipal cycling committees; and
- Foster a mutual respect between cyclists and other road users.

ALIGNMENT WITH CORPORATE GOALS:

Please check off which Council approved Strategic Commitments your Advisory Committee supports			
Community Engagement & Participation	Ø	Economic Prosperity & Growth	Ø
3) Healthy & Safe Communities	Ø	4) Clean & Green	Ø
5) Built Environment & Infrastructure	Ø	6) Culture & Diversity	Ø
7) Our People & Performance	Ø		

PART C: Budget Request

INCIDENTAL COSTS:

Meeting expenses	\$1000
SUB TOTAL	\$1,000.00

SPECIAL EVENT/PROJECT COSTS:

Social Media Campaign	\$500
Publicity Campaign	\$3,000
Special Projects	\$2,000
Group Rides	\$1,000
Tourism Promotions- supporting Ontario By Bike	\$500
Supporting Community Events to Raise Awareness for Cycling	\$2,000
Special Cycling Events	\$2,000
Conferences	\$1,000
SUB TOTAL	\$12, 000.00

TOTAL COSTS	\$ 13,000.00

Funding from Advisory Committee Reserve (only available to Advisory	\$3,000.00
Committees with reserve balances)	

TOTAL 2020 BUDGET REQUEST (net of reserve funding) \$10,000.00
--

PREVIOUS YEAR (2019) APPROVED BUDGET (2019 Request \$10,000.00	\$10,000.00
)	

CERTIFICATION:

Please note that this document is a request for a Budget from the City of Hamilton Operating budget. The submission of this document does not guarantee the requested budget amount. Please have a representative sign and date the document below.

Representative's Name:	Sharon Gibbons	
Signature:	Offin	
Date:	October 2, 2019	
Duto.	000001 2, 2010	
Telephone # :		

Terms of Data Exchange Agreement (City of Hamilton – Geotab Inc.)

Data Use Agreement

- 1) This Agreement establishes the terms and conditions under which City of Hamilton (Client) and Geotab can acquire and use data from the other party. Either party may be a provider of data to the other or a recipient of data from the other.
 - a) The confidentiality of data pertaining to individuals will be protected as follows:
 - b) The data recipient will not release the names of individuals, or information that could be linked to an individual, nor will the recipient present the results of data analysis (including maps) in any manner that would reveal the identity of individuals.
 - c) The data recipient will not release individual addresses, nor will the recipient present the results of data analysis (including maps) in any manner that would reveal individual addresses.
- 2) Both parties shall comply with all Federal (*Personal Information Protection and Electronic Documents Act*), Provincial and Municipal (*Municipal Freedom of Information and Protection of Privacy* and the *Personal Health Information Protection Act*) laws and regulations governing the confidentiality of the information that is the subject matter of this Agreement.
- 3) The data recipient will not release data to a third party without prior approval from the data provider.
- 4) Data transferred pursuant to the terms of this Agreement shall be utilized solely for the purposes set forth in this Agreement.
- 5) At Client's request, Geotab shall return all data and information and copies thereof to Client.
- 6) All performance data and test results relating to the Traffic App are the Confidential Material of Geotab; and Client will not publish or disclose them to any third party. Without limiting the foregoing, Client agrees that it and its employees who participate in the Project, will not disseminate, publish, or otherwise communicate any review, account, description, or other information concerning the Traffic App, except directly to Geotab unless Geotab expressly agrees in writing that Client or the individual employee may do so.
- 7) While it is the intention of both Geotab and Client to complete the Project, both parties recognize that there are technical obstacles and internal business considerations that may necessitate terminating the Project.

8) This Agreement will terminate when either Geotab or Client gives the other at least two (2) weeks advance written notice that the Agreement is terminated.

Confidentiality.

- 1) In connection with the Project, Geotab does not want to receive, and Client agrees not to disclose to Geotab, any information that is confidential or proprietary to Client or others, other than the de-identified Hamilton Data which Geotab acknowledges is proprietary to Client. Geotab agrees to use the Hamilton Data only for the Project.
- 2) Client will be provided or granted access to information and materials of Geotab, including information and materials of third suppliers, that are considered to be confidential or proprietary (collectively, "Confidential Materials"). Client agrees that it will not disclose or make available any Confidential Materials to any other person or entity or make use of any of Geotab's Confidential Materials for any purpose except: (a) as specifically authorized in writing by the Geotab; and (b) on a confidential and restricted basis, to its employees who have a reasonable need to know or have access to such information and materials in connection with, and only for use for, the Project.
- 3) Without limiting the foregoing, Client acknowledges that as a participant in the Project and in particular as a participant in the beta testing, Client will be given Geotab confidential trade secret information. Specifically, Client agrees that the characteristics, performance, and potential shipment date of the Traffic App, the Traffic App itself (including all software and any documentation) are all Confidential Materials and constitute trade secrets of Geotab.
- 4) In no event will Client use, directly or indirectly, the Geotab Confidential Materials to develop, manufacture, market, sell, or distribute any product or service competitive with the Traffic App.
- 5) Client acknowledges and agrees that Geotab's Confidential Materials constitute scientific, technical or commercial information supplied in confidence, the disclosure of which could reasonably be expected to prejudice significantly the competitive position of, and /or result in undue loss to, Geotab

Beta Testing

- 1) Geotab agrees that it will not use the names of Client's employees or agents participating in the testing, or reference Client in any promotions, press releases, public relations, advertisements, or other sales and marketing activities in connection with the Traffic App without Client's express written permission.
- 2) This Agreement, and participation in the beta test, does not obligate Geotab to release the Traffic App for commercial sale or make it otherwise available. At the conclusion of the Project, if Client has significantly contributed to the beta testing, if Geotab

proceeds to develop the Traffic App for commercial release, Client may receive the Traffic App as released for commercial licensing at a discounted licensing fee. Offer of the discounted licensing fee is solely at the discretion of Geotab and certain restrictions will apply. The Traffic App delivered under this option shall be subject to the Geotab's standard licensing agreement, a copy of which will be provided with the released Traffic App.

Ownership and Intellectual Property Rights

- 1) Geotab acknowledges that it does not have, and is not claiming, any ownership rights in the Hamilton Data as provided to it pursuant to the Agreement.
- 2) Client understands and agrees that all intellectual property, including without limitation all methodologies, algorithms, formulas, procedures, tools, software, aggregated data, work papers, concepts, ideas, inventions, know-how, patent, copyright, trademark, trade design, trade secret, and other intellectual property that Geotab creates or acquires, or has created or acquired, while engaged in the Project or otherwise ("Intellectual Property Rights"), are and shall be the exclusive property of Geotab or its third party licensors.
- 3) Without limiting the foregoing, Client understands and agrees that any feedback, input, suggestions, recommendations, troubleshooting information or other similar information that is provided, or which is made available, to Geotab (whether directly or indirectly) related to the Project may be used by Geotab for any purpose and shall become Geotab's exclusive property without any obligation or payment or attribution to Client or to anyone else.

General Terms

This Agreement shall be governed by and construed in accordance with the laws in effect in the Province of Ontario and the laws of Canada applicable therein, without giving effect to any choice-of-law rules that may require the application of the laws of another jurisdiction. Each of the parties hereby irrevocably and unconditionally consents to submit to the exclusive jurisdiction of the courts in the Province of Ontario, in any action or proceeding arising out of or relating to this Agreement. Each party waives, to the fullest extent permitted by law, any objection it may have to the designating of venue in the foregoing courts and any claim that an action or proceeding brought in such a court has been brought in an inconvenient forum. Each party knowingly, voluntarily, and intentionally waives its right to a trial by jury to the extent permitted by applicable law in any action or other legal proceeding, whether in contract, tort or otherwise, arising out of or relating to this Agreement.



Draft Resolution for

City of Hamilton of Ontario

for approval by City Council

Bee City Canada Resolution

WHEREAS the goal of Bee City Canada designation is to promote healthy, sustainable habitats and communities for pollinators;

THAT bees and other pollinators around the globe have experienced dramatic declines due to land fragmentation, habitat loss, use of pesticides, industrialized agriculture, climate change and the spread of pests and diseases, with serious implications for the future health of flora and fauna; and

THAT cities/townships/First Nation communities and their residents have the opportunity to support bees and other pollinators on both public and private land; and

THAT supporting pollinators fosters environmental awareness and sustainability, and increases interactions and engagement among community stewards; and

THAT by becoming a Bee City, the City can highlight initiatives already in place and further engage local communities in an environment of creativity and innovation which will promote a healthier life for our community;

THAT staff be authorized to submit the Bee City Canada Application to designate the City of Hamilton as a Bee City; and

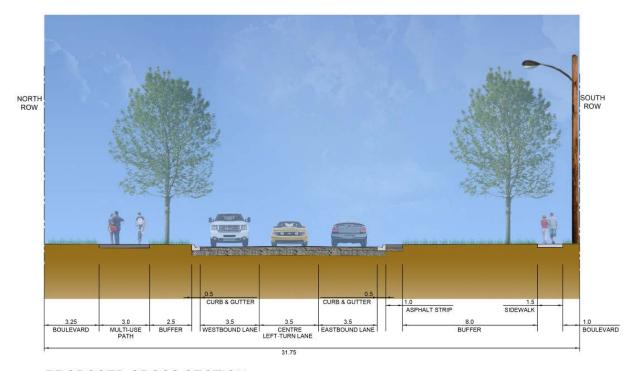
NOW, THEREFORE, BE IT RESOLVED:

THAT the City of Hamilton accepts the designation and commits to the standards of the Bee City Canada Program.

	Mayor Fred Eisenberger
City of Hamilton	Signature
11 th day of December, 2019.	
Read, approved and adopted this	

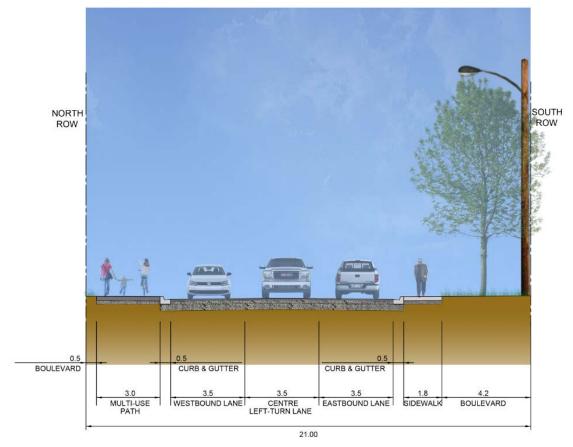
Cross Sections of Recommended Design Option

Lime Kiln Road/ McNiven Road to Cayuga Avenue: Multi-use Path on North Side and Sidewalk on South Side Adjacent to Property Line



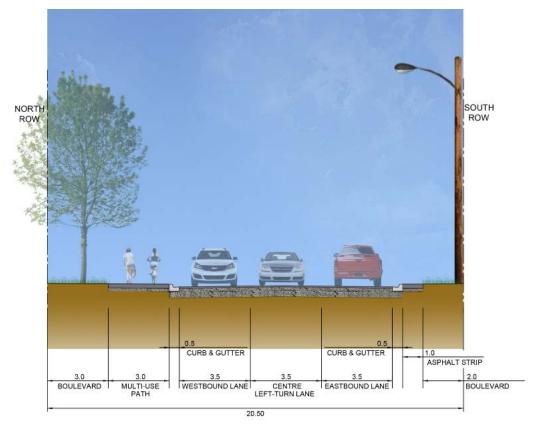
PROPOSED CROSS SECTION STA 0+300

Cayuga Avenue to Algonquin Avenue: Multi-use Path on North Side and Sidewalk on South Side Adjacent to Curb



PROPOSED CROSS SECTION STA 0+520

Algonquin Avenue to Filman Road: Multi-use Path North Side Only (No Sidewalk)



PROPOSED CROSS SECTION STA 0+800