

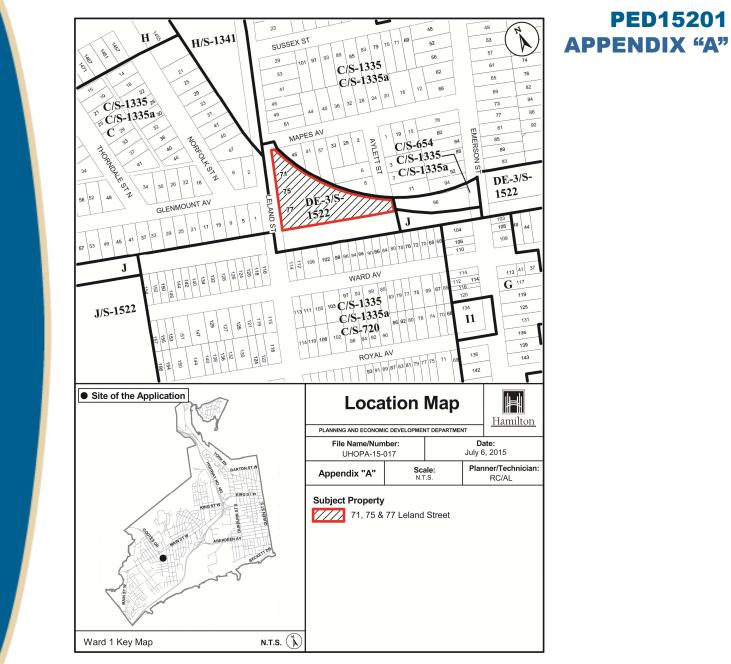
Welcome to The City of Hamilton Planning Committee Tuesday, December 1st, 2015

## **PED15201 (UHOPA-15-017)**

Application for an Urban Hamilton Official Plan Amendment for Lands Located at 71, 75 and 77 Leland Street, Hamilton.

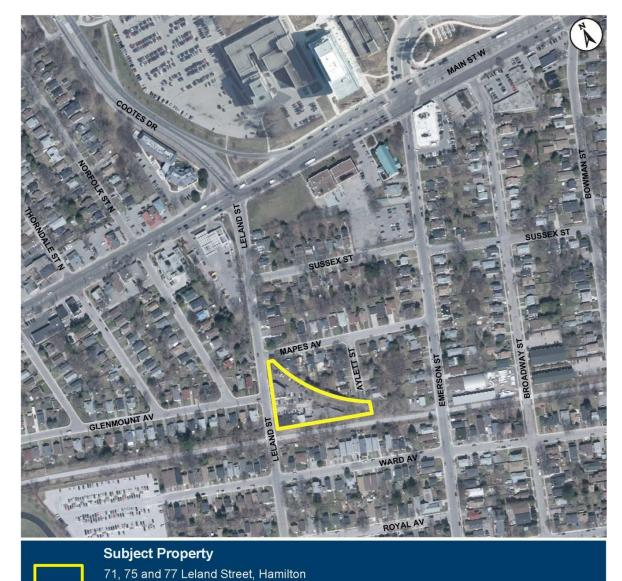
**Presenter: Heather Travis** 













### Ainslie Wood Westdale Secondary Plan

#### **Current designation – Low Density Residential 3c**

- Permits triplexes, townhouses and multiple dwellings to a maximum of 5 stories
- Permits a maximum density of 30 49 units per hectare

#### Proposed designation – High Density Residential 1 with Special Policy Area

- Permits a multiple dwelling with a maximum height of 5 stories
- Permits a maximum density of 285 units per hectare and 124 units



## **Zoning By-law**

#### Current Zone - "DE-3/S-1522" (Multiple Dwellings) District, Modified

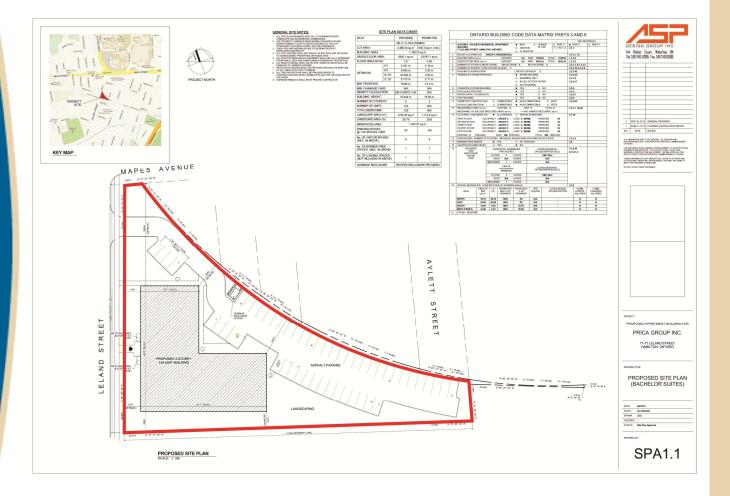
- Permits townhouses and multiple dwellings
- Permits a maximum height of 5 stories
- Permits a maximum floor area ratio of 0.90

# An amendment to the Zoning By-law is required to recognize the following:

- To permit an increased floor area ratio of 1.27
- To permit a reduction in required parking from 155 spaces to 50 spaces



#### PED15201 APPENDIX "C"





#### PED15201 APPENDIX "C"



Perspective from North West



PERSPECTIVE 77 LELAND STREET, HAMILTON, ONTARIO PROPOSED 5-STOREY 124-UNIT APARTMENT BUILDING







**Subject Property** 71, 75 and 77 Leland Street, Hamilton





Photo 1 – Subject Lands from Leland Street.







Photo 2 – Subject Lands from Leland Street.





Photo 3 – Subject Lands from Leland Street.





**Photo 4 –** West side of Leland Street across from the Subject Lands.





**Photo 5** – West side of Leland Street across from the Subject Lands.





**Photo 6 –** Glenmount Avenue – Across from Subject Lands.








**Photo 7 –** Mapes Avenue – North of Subject Lands.







**Photo 8 –** Rail Trail – South of Subject Lands.





**Photo 9 –** Ward Avenue – South of Subject Lands and Rail Trail.





Photo 10 – Aylett Street – East of Subject Lands.





**Photo 11 –** Rear of Subject Lands – View from Aylett Street.



Thank You for Attending The City of Hamilton Planning Committee.