

City of Hamilton LRT Project – Tree Inventory Report

Prepared by AECOM for Metrolinx

January 10, 2017

Part 3/4





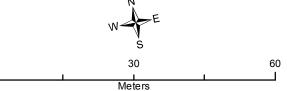
City of Hamilton

Watercourse

Parcel Boundary

- Surveyed Tree Deciduous
- Surveyed Tree Coniferous
- Surveyed Tree Rare in Hamilton
- Surveyed Tree Species at Risk

Surveyed Tree - Cluster



Hamilton LRT Project

Tree Inventory

December	1:800
2016	* when printed 11":
P#: 60507521	\/#+

Datum: NAD 1983 UTM Zone 17N Source: LIO, City of Hamilton, & Metrolinx

AECOM

Figure C-46

This drawing has been prepared for the use of AECOM's client and may not be used, reproduced or relied upon by third parties, except as agreed by AECOM and its client, as required by law or for use by governmental reviewing agencies. AECOM accepts no responsibility, and denies any liability whatsoever, to any party that modifies this drawing without AECOM's express written consent.





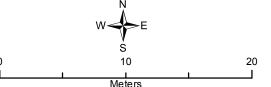


Watercourse

Parcel Boundary

- Surveyed Tree Deciduous
- Surveyed Tree Coniferous
- Surveyed Tree Rare in Hamilton
- Surveyed Tree Species at Risk

Surveyed Tree - Cluster



Hamilton LRT Project

Tree Inventory

Datum: NAD 1983 UTM Zone 17N Source: LIO, City of Hamilton, & Metrolinx

Figure C-48

This drawing has been prepared for the use of AECOM's client and may not be used, reproduced or relied upon by third parties, except as agreed by AECOM and its client, as required by law or for use by governmental reviewing agencies. AECOM accepts no responsibility, and denies any liability whatsoever, to any party that modifies this drawing without AECOM's express written consent.

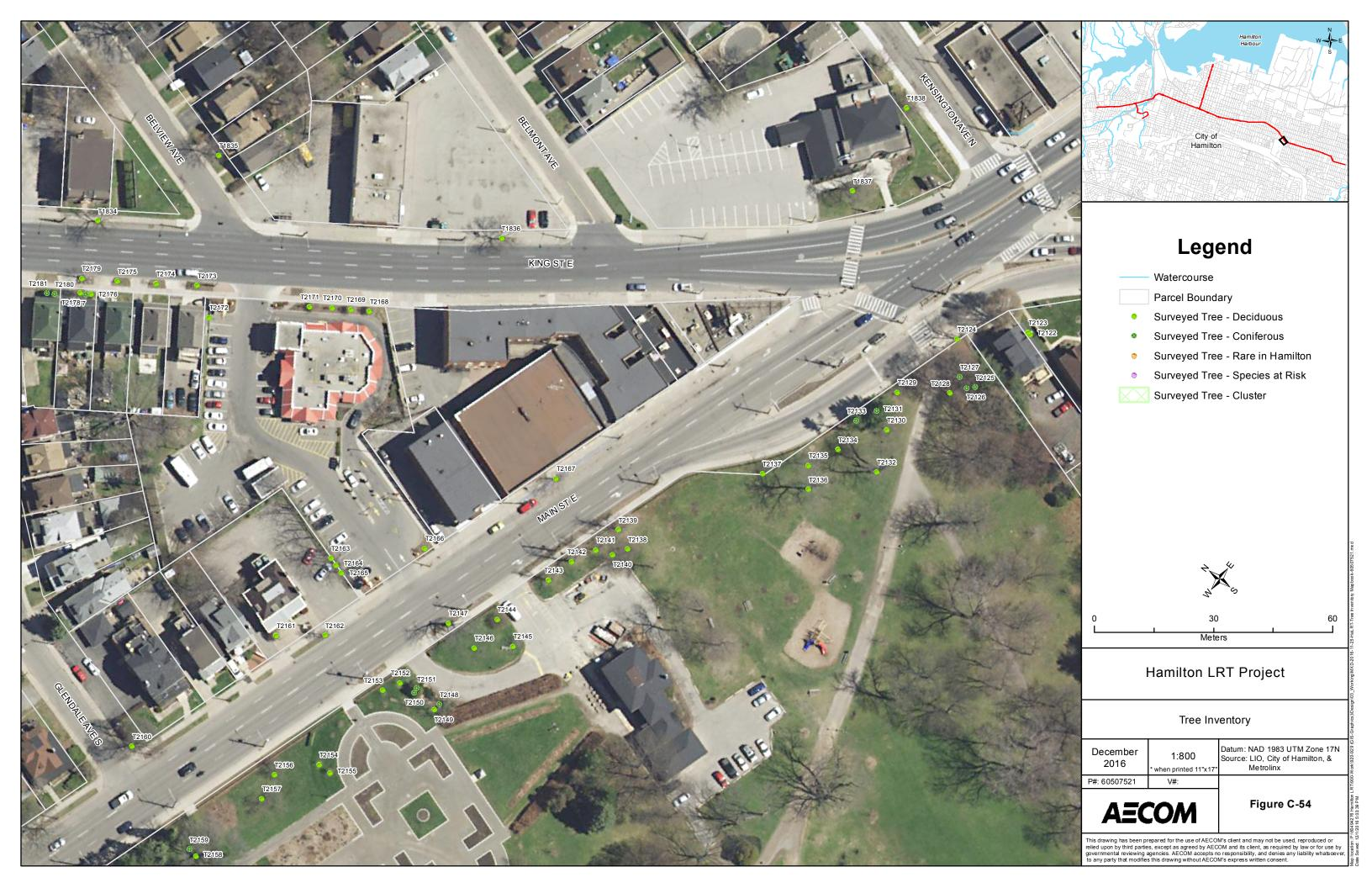










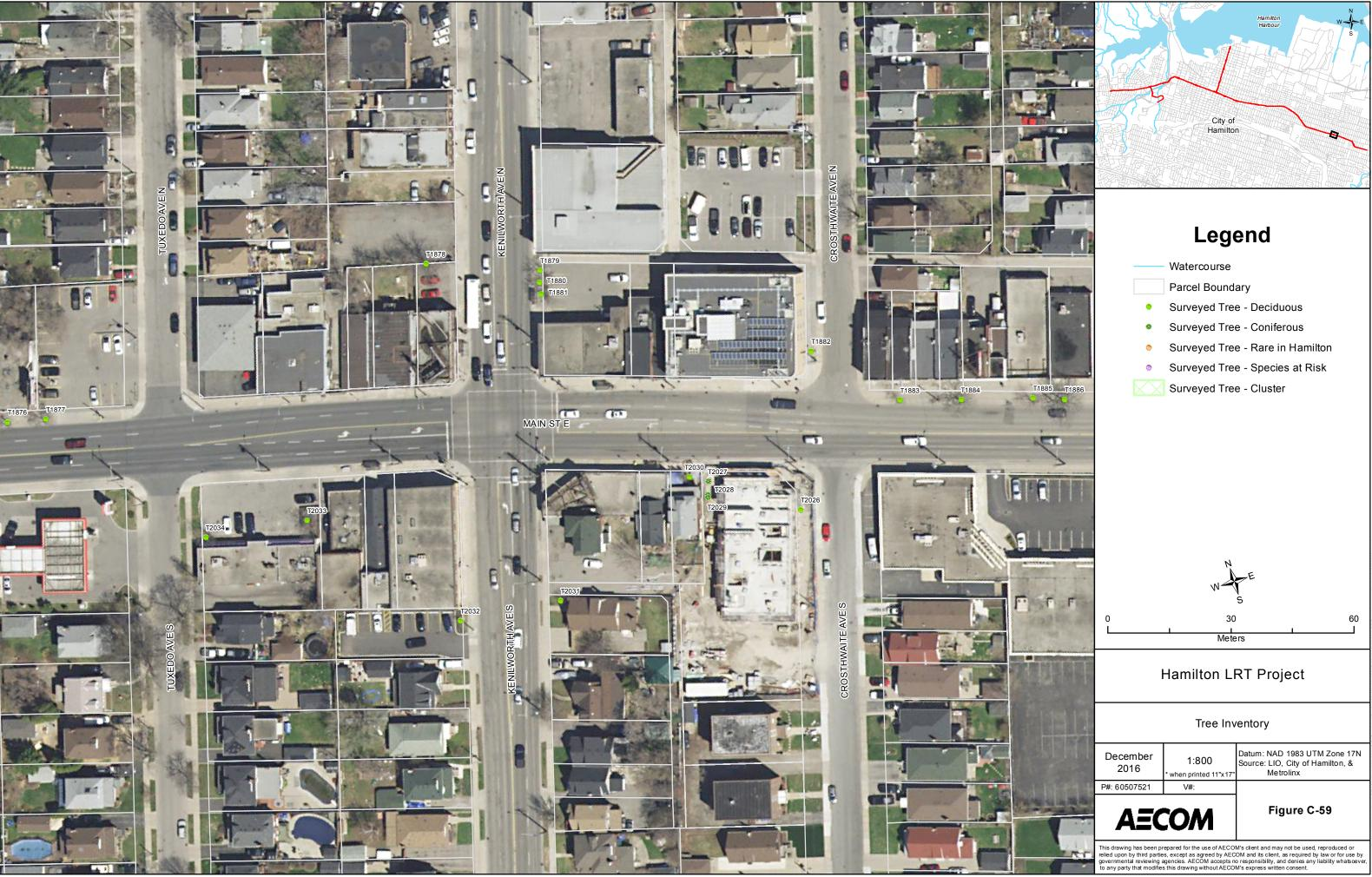












Map location; P:\604.942.76 Hamilton LRT\900-Work\000000 Date Saved: 12/1/20 16 5:03:39 PM

