

APPENDIX D: CONSULTATION REPORT

APPENDIX D-1: HAMILTON LRT PIC #1 CONSULTATION APPENDIX









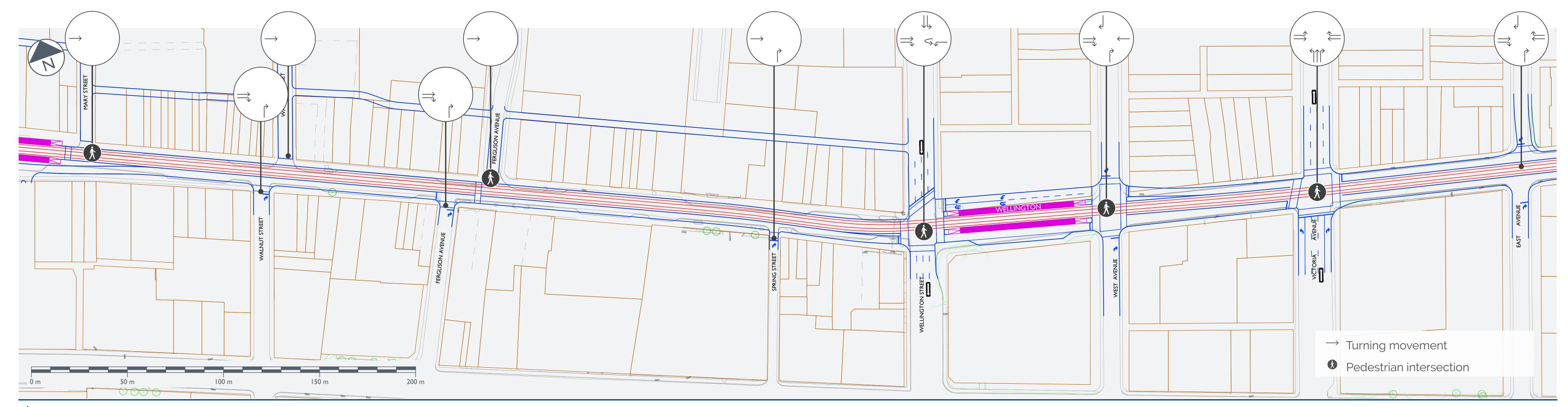
PART 4/4

King Street East (Mary Street to East Avenue)

Alignment Drawing #B-07



↑ Existing conditions



[↑] Proposed Layout with LRT






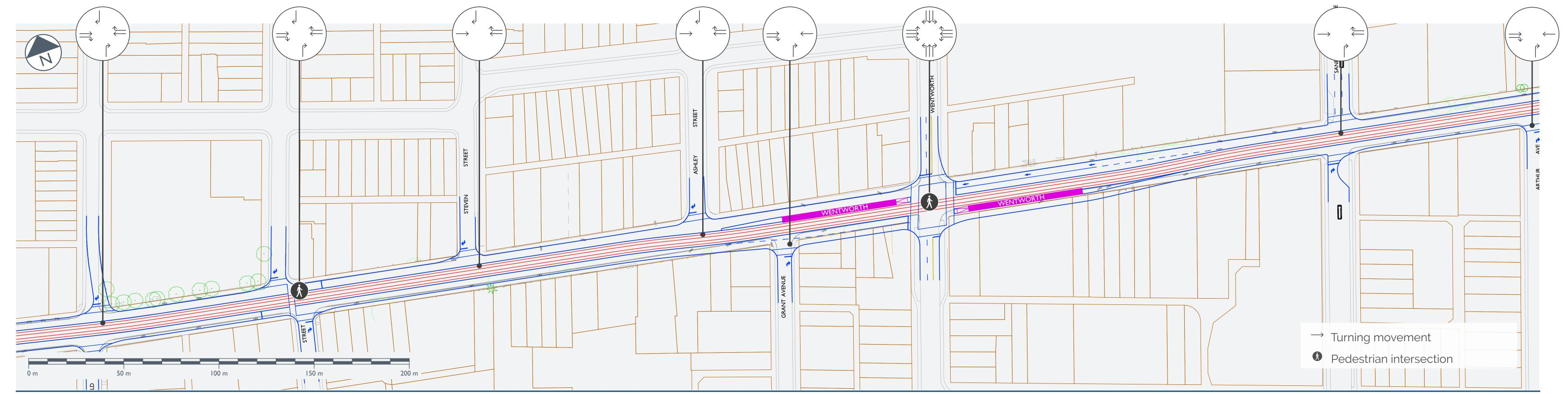


King Street East (Emerald Street to Arthur Avenue)

Alignment Drawing #B-08



↑ Existing conditions







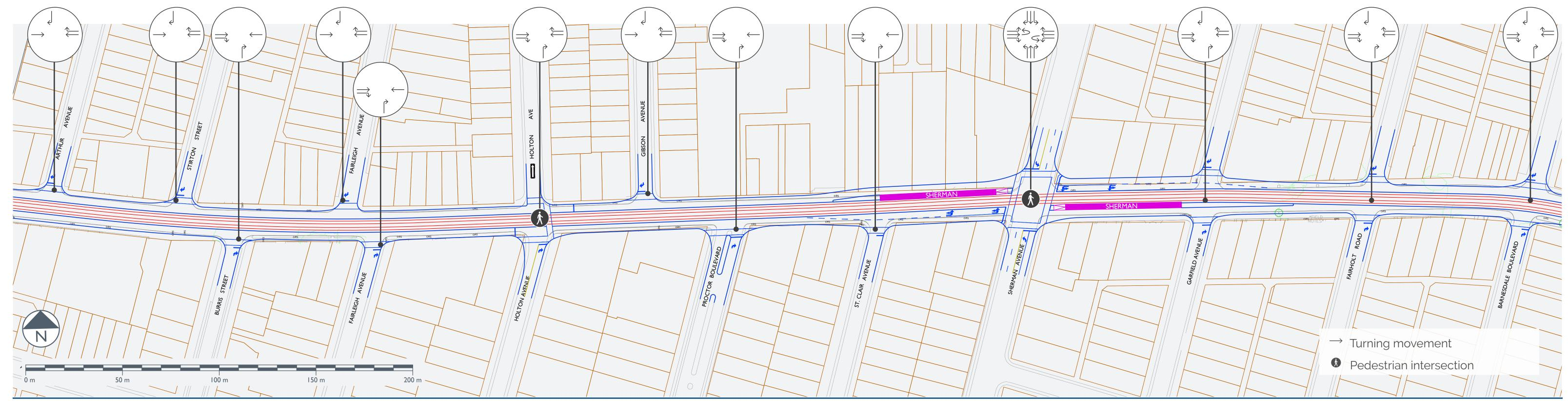


King Street East (Arthur Avenue to Barnesdale Avenue)

Alignment Drawing #B-09



↑ Existing conditions



[↑] Proposed Layout with LRT





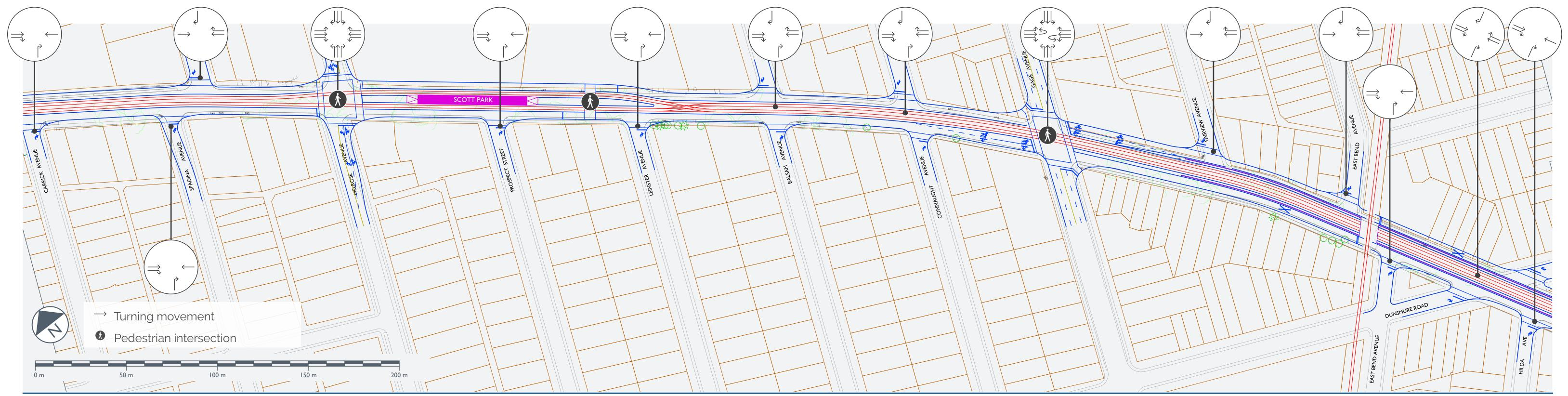


King Street East (Carrick Avenue to Hilda Avenue)

Alignment Drawing #B-10



↑ Existing conditions








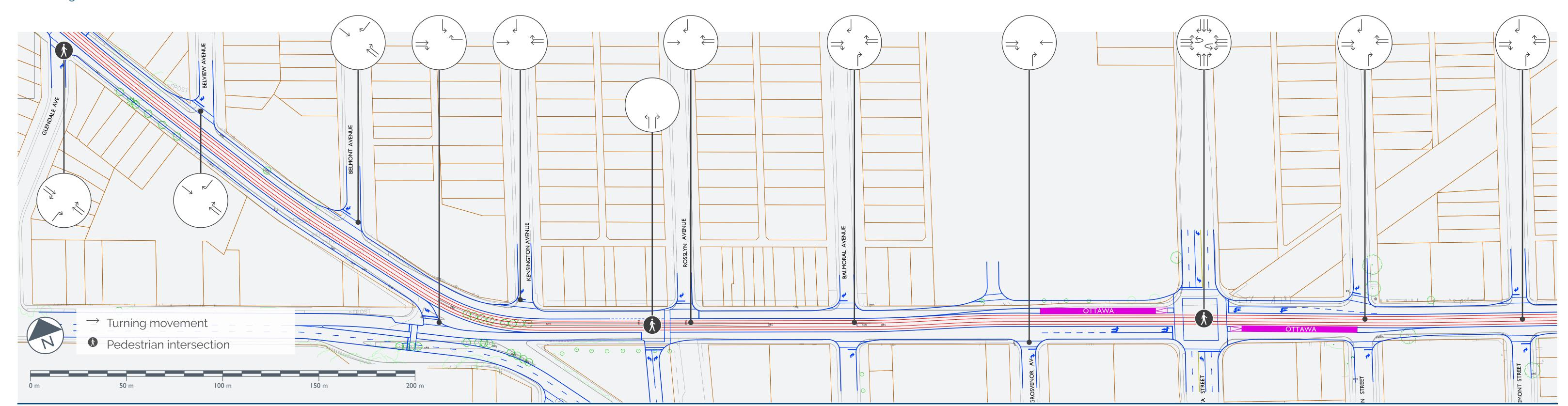


King Street East / Main Street East (Glendale Avenue to Edgemont Street)

Alignment Drawing #B-11



↑ Existing conditions



[↑] Proposed Layout with LRT






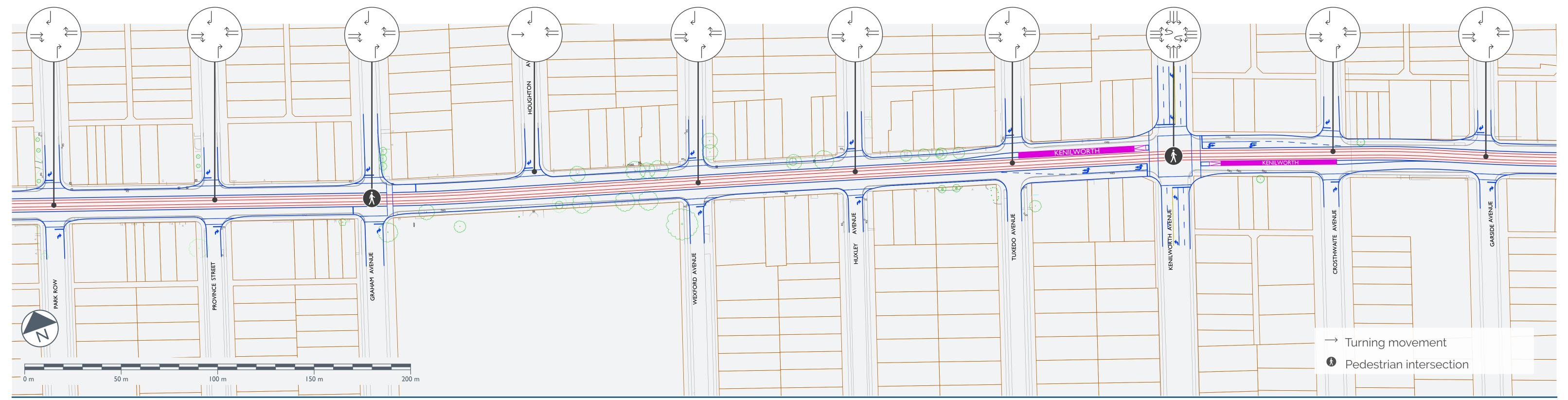


Main Street East (Park Row to Garside Avenue)

Alignment Drawing #B-12



↑ Existing conditions








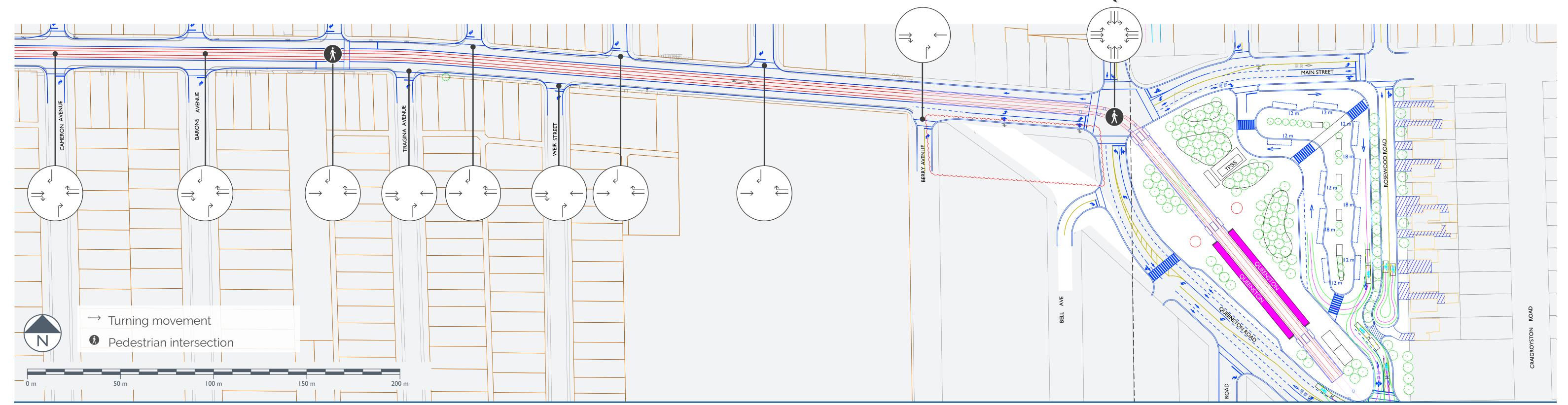


Main Street East (Cameron Avenue to Queenston Terminal)

Alignment Drawing #B-13



↑ Existing conditions







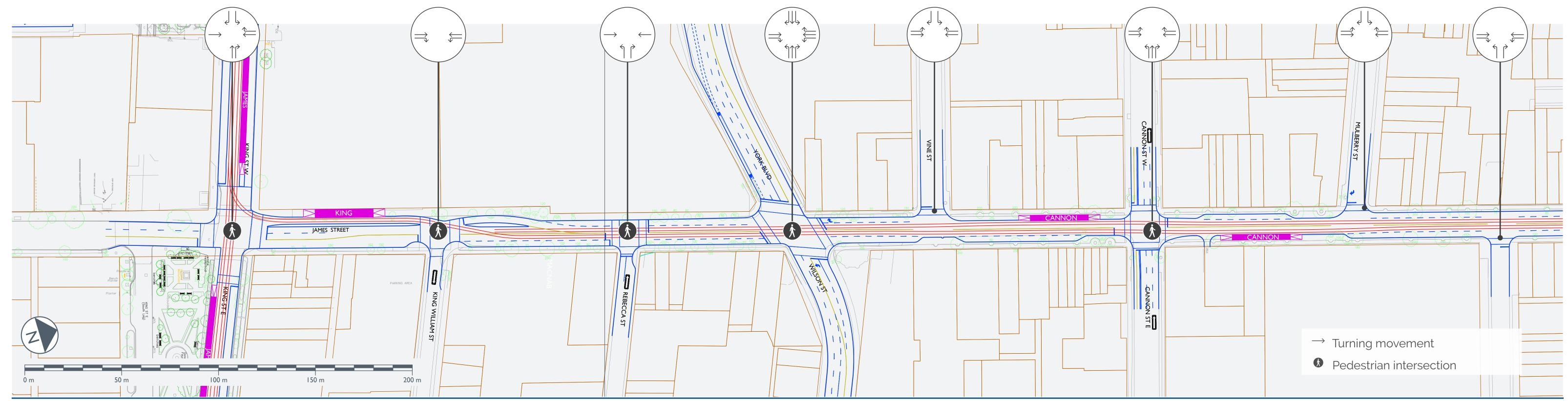


James Street North (King Street to Robert Street)

Alignment Drawing #A-01



↑ Existing conditions



[↑] Proposed Layout with LRT



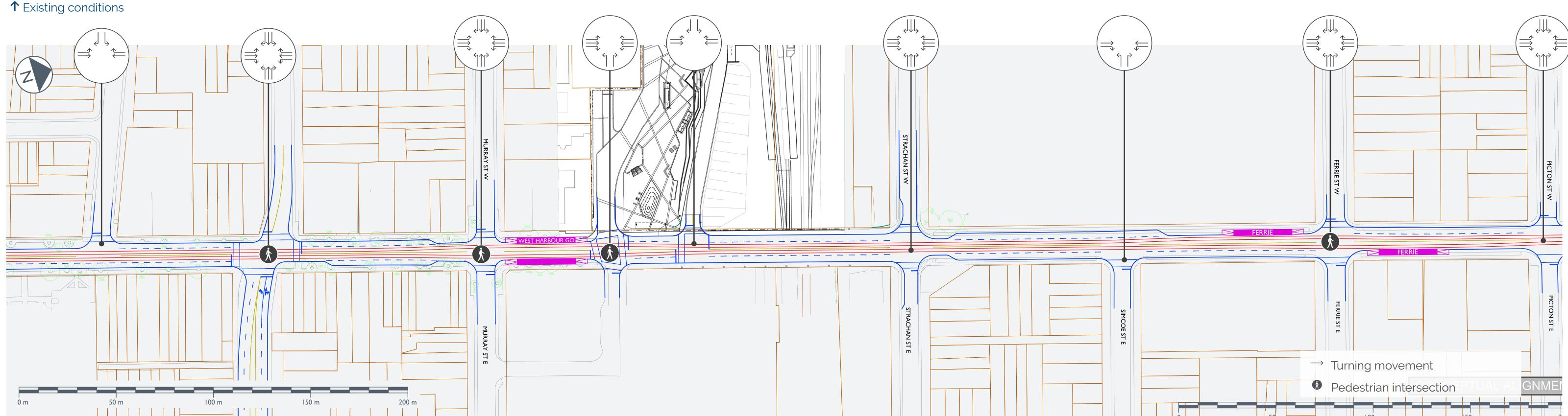




James Street North (Colbourne Street to Picton Street)

Alignment Drawing #A-02





[↑] Proposed Layout with LRT





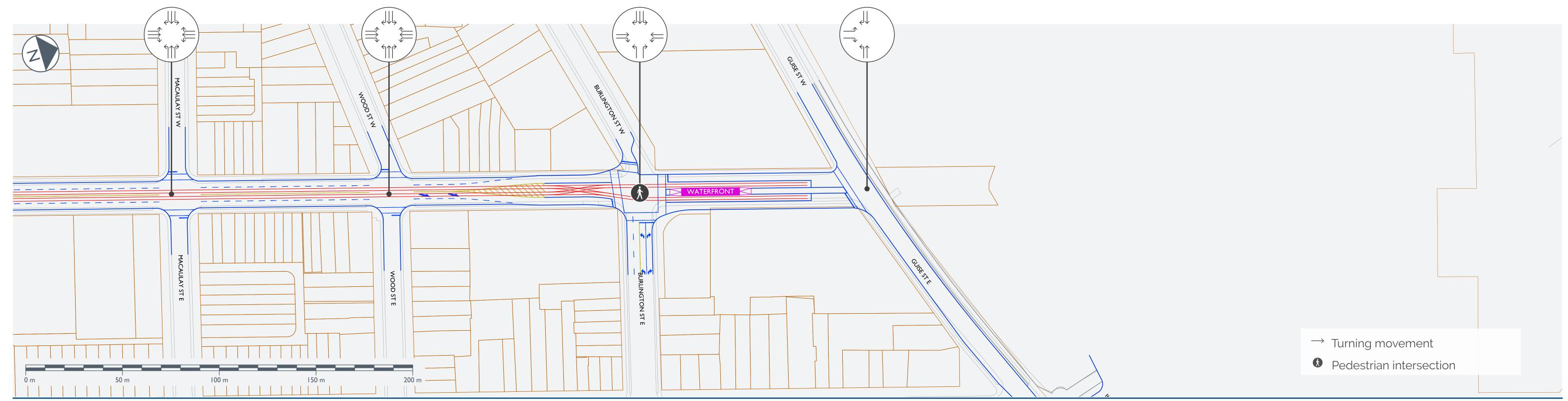


James Street North (Macaulay Street to Guise Street)

Alignment Drawing #A-03



↑ Existing conditions



[↑] Proposed Layout with LRT





