APPENDIX D: CONSULTATION REPORT

APPENDIX D-2: HAMILTON LRT PIC#2 CONSULTATION APPENDIX





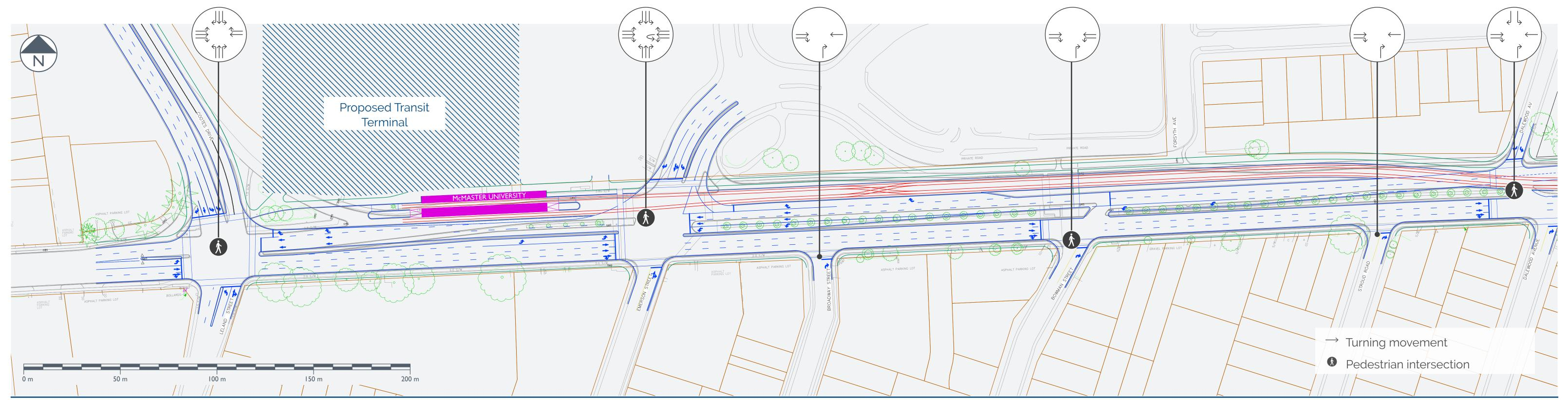


PART 3/4

McMaster University



↑ Existing conditions



[↑] Proposed Layout with LRT







Main Street West (Gary Avenue to Paisley Avenue)



↑ Existing conditions



[↑] Proposed Layout with LRT






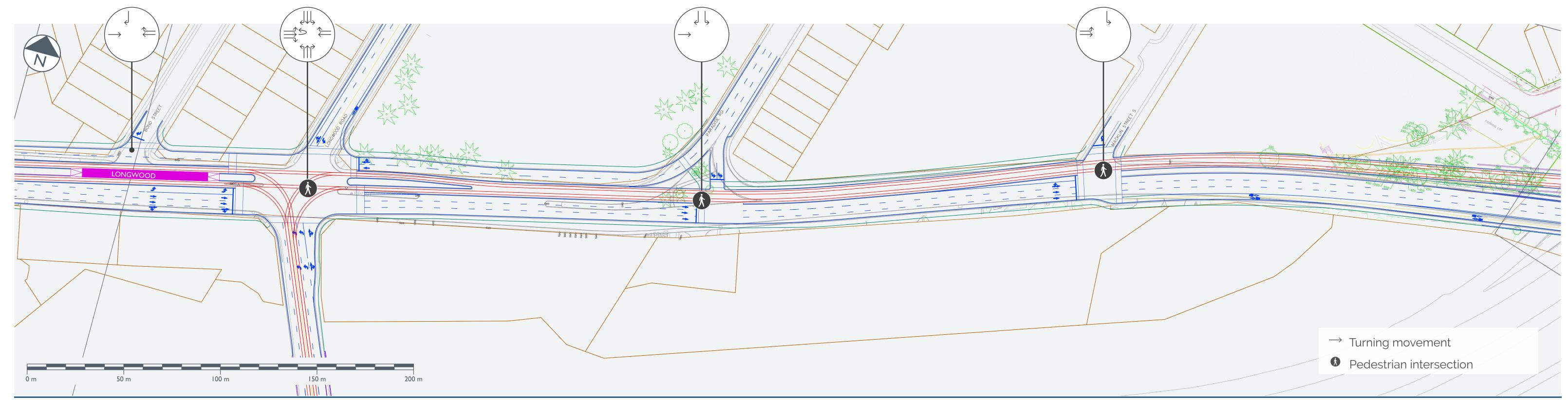


Paradise Road (Left Turn)

Alignment Drawing #B-03B



↑ Existing conditions



↑ Proposed Layout with LRT



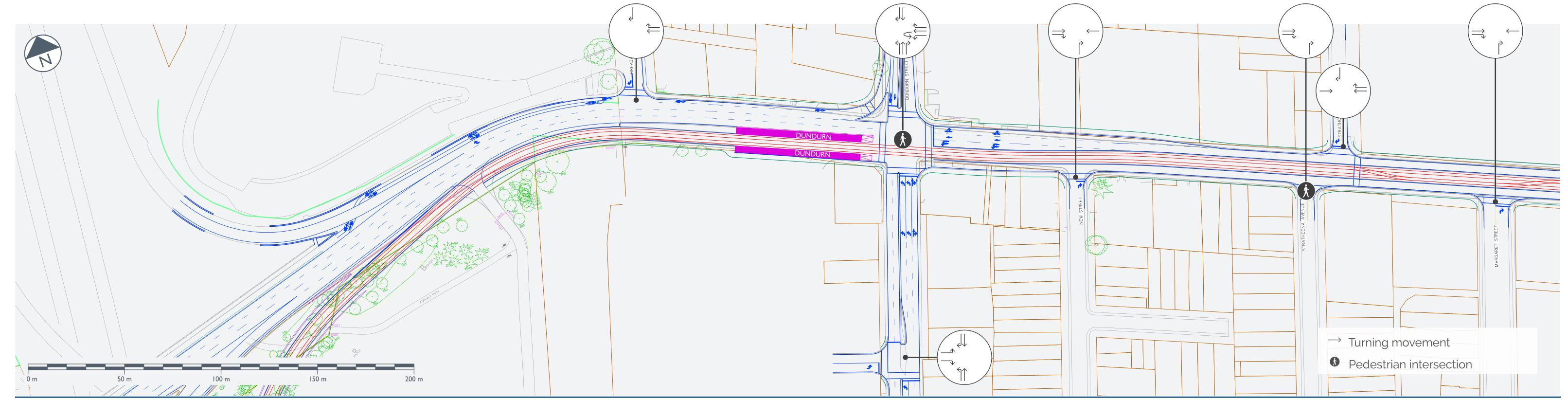




King Street West (403 LRT Bridge to Margaret Street)



↑ Existing conditions



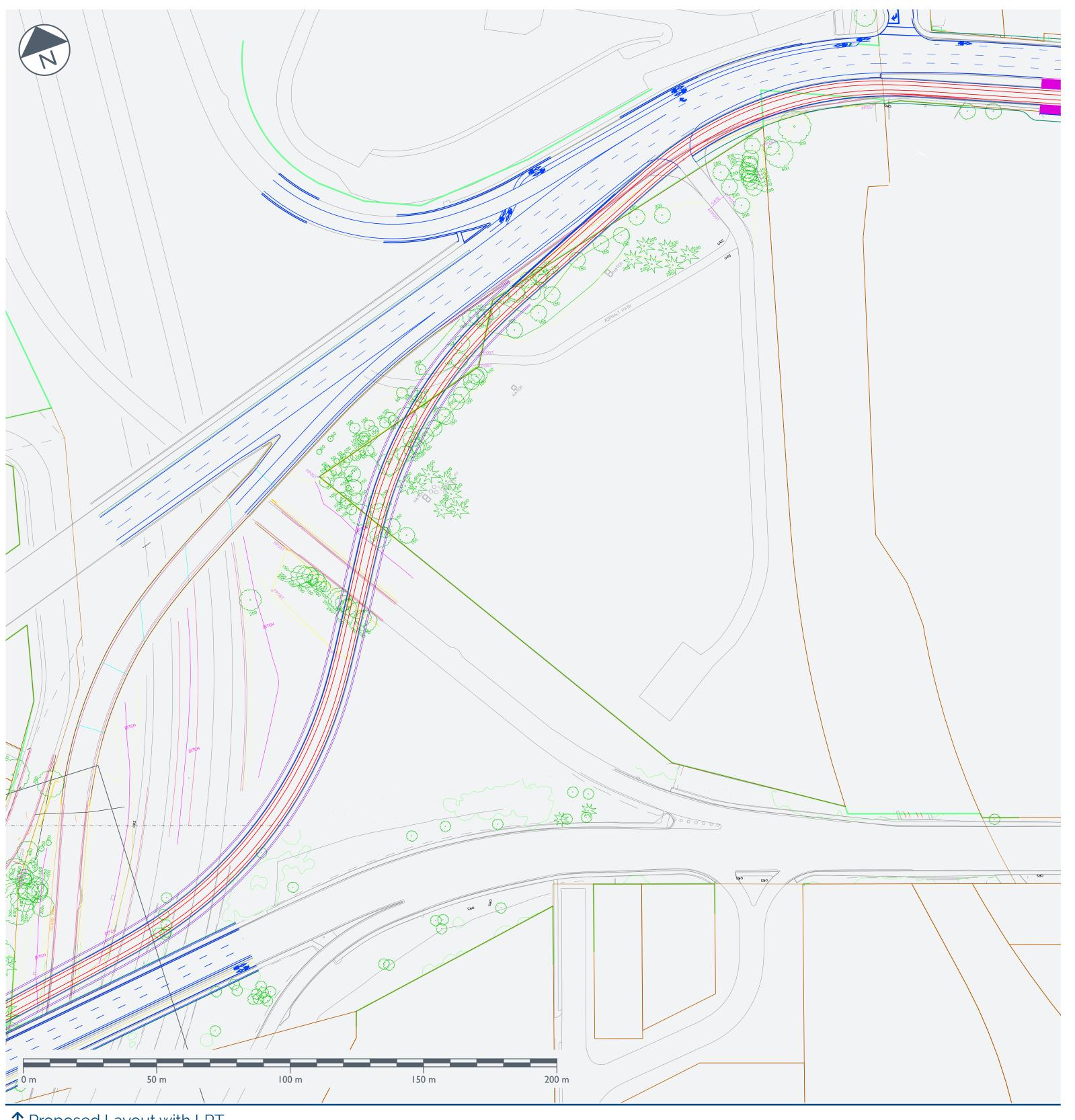
[↑] Proposed Layout with LRT







403 LRT Bridge





↑ Existing conditions







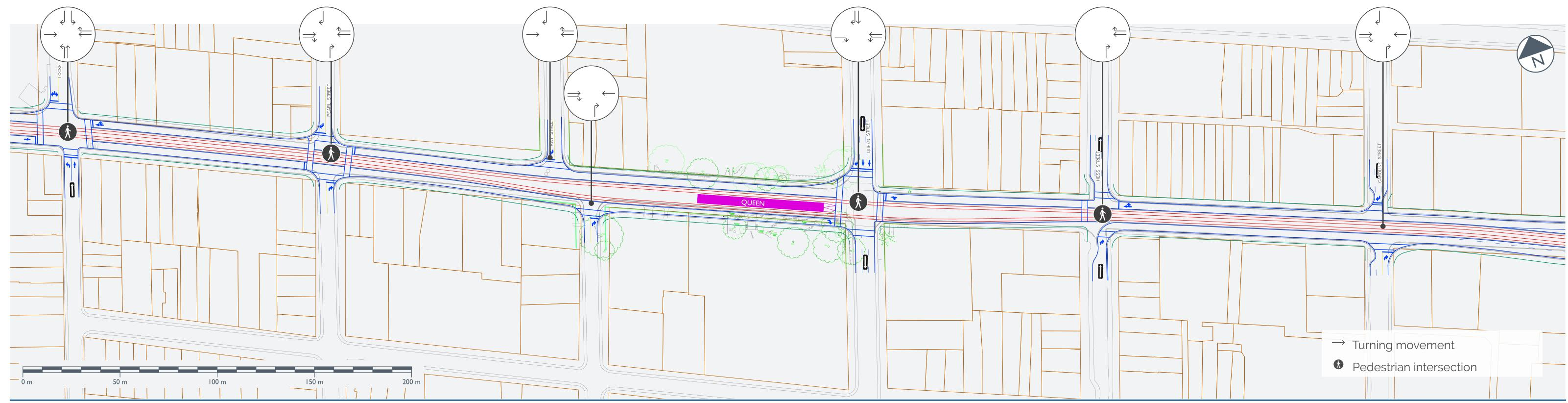


King Street West (Locke Street North to Caroline Street)

Alignment Drawing #B-05



↑ Existing conditions



[↑] Proposed Layout with LRT





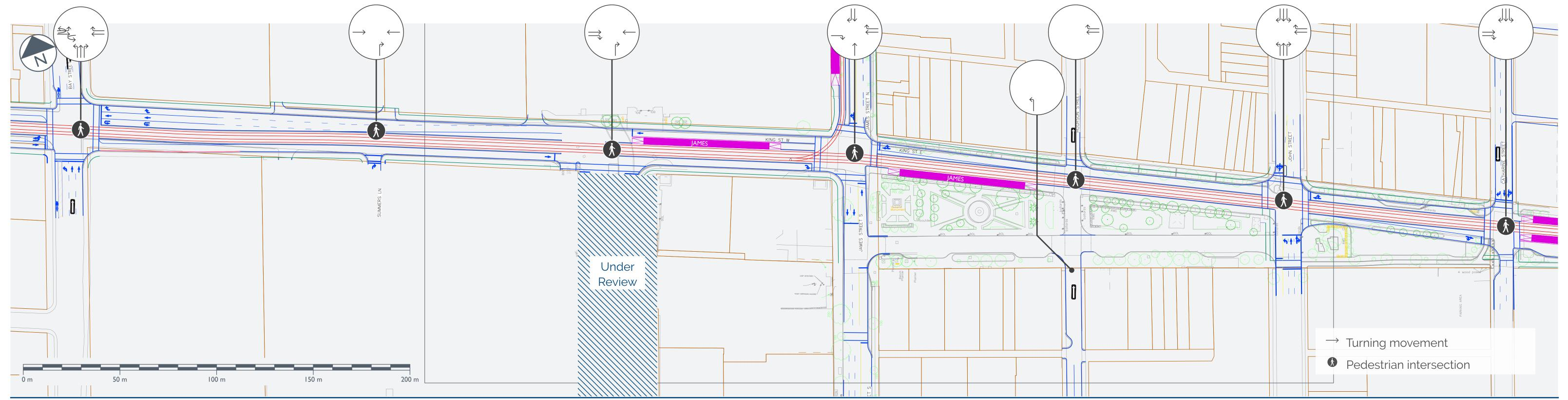


King Street West / East (Bay Street to Catharine Street)

Alignment Drawing #B-06



↑ Existing conditions



[↑] Proposed Layout with LRT





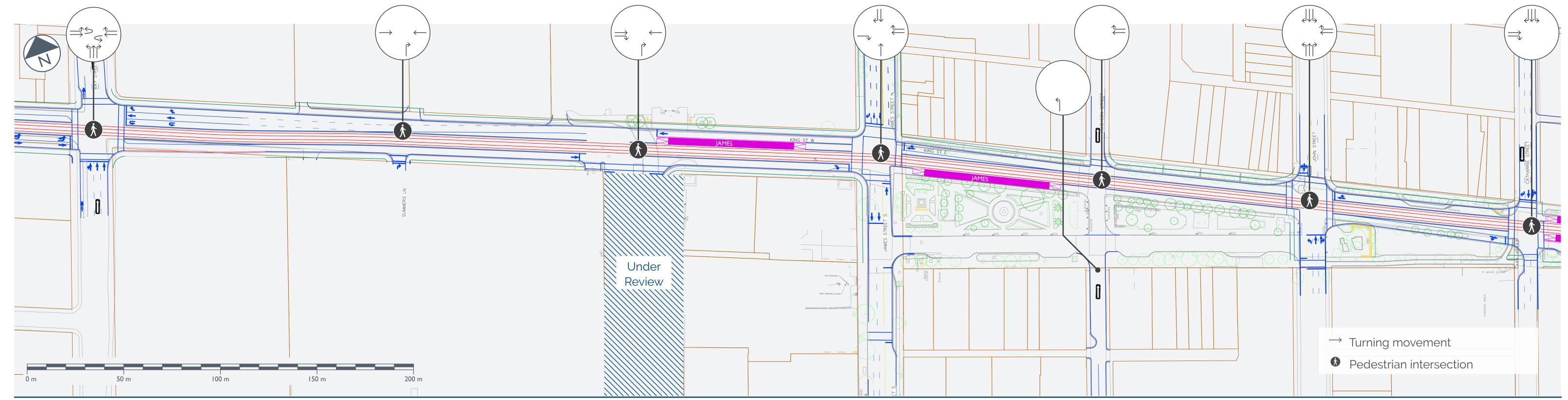


King Street West / East (Bay Street to Catharine Street)

Alignment Drawing #B-06A



↑ Existing conditions



↑ Proposed Layout with LRT





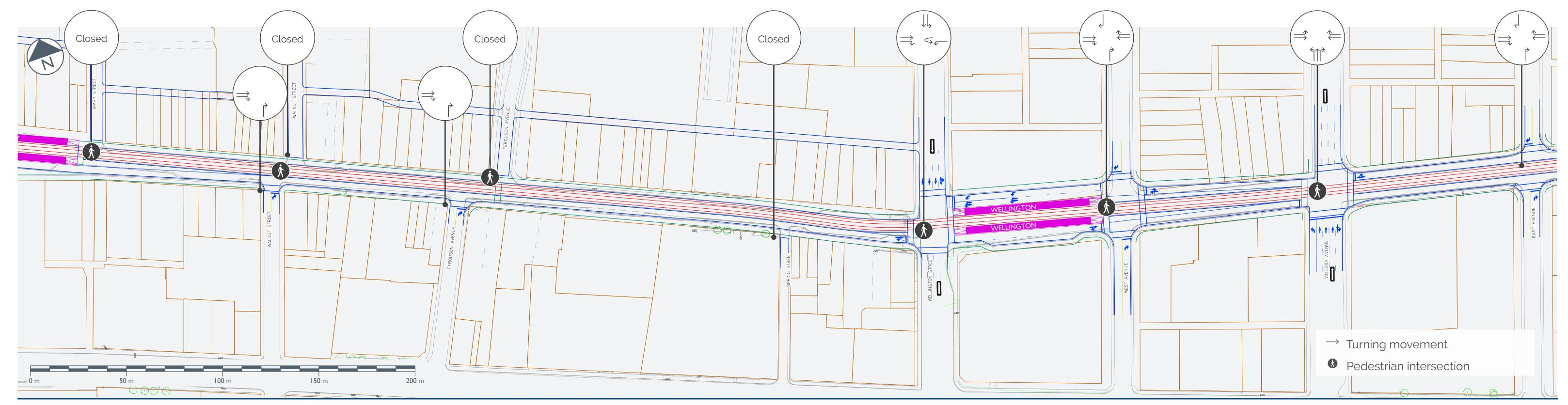


King Street East (Mary Street to East Avenue)

Alignment Drawing #B-07



↑ Existing conditions



[↑] Proposed Layout with LRT






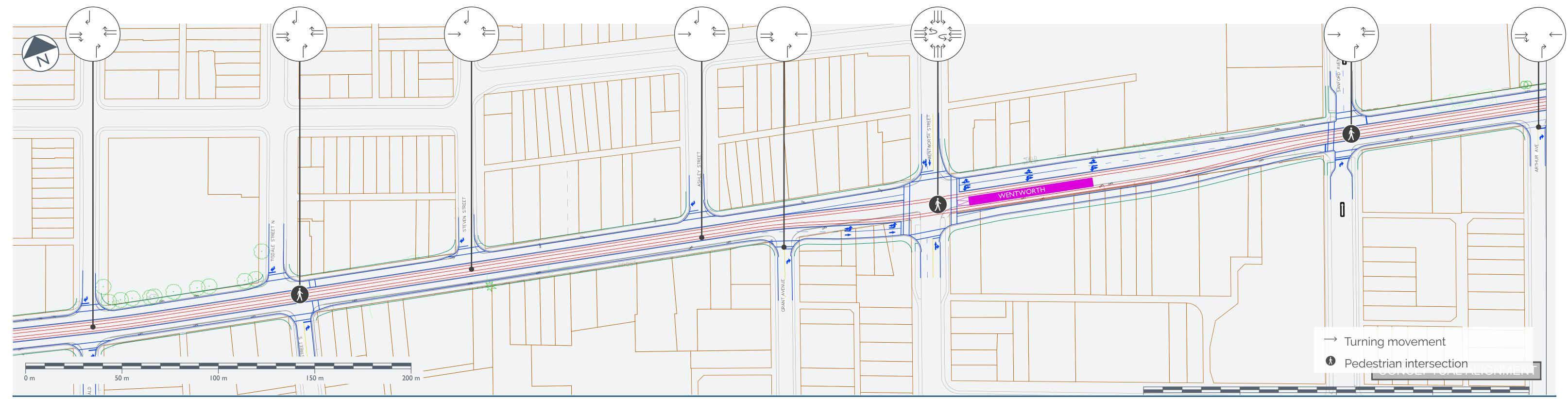


King Street East (Emerald Street to Arthur Avenue)

Alignment Drawing #B-08



↑ Existing conditions



↑ Proposed Layout with LRT







King Street East (Arthur Avenue to Barnesdale Avenue)



↑ Existing conditions



[↑] Proposed Layout with LRT





