INTERSECTION CONTROL LIST Public Works Committee - May 16, 2013

Public Works Department

Corporate Assets & Strategic Planning Division, Energy, Fleet & Traffic ~ Traffic Operations & Engineering Section

RECOMMENDATION

That the appropriate By-law be presented to Council to provide traffic control as follows:

	Intersection			Stop Direction					
		Street 1	Street 2	Existing	Requested	Class	Location / Comments / Petition	Ward	
	Section "A" Ancaster								
	(a)	Dyment Crt.	John Frederick Dr.	NC	EB	В	N. of Garner Rd., E. of Southcote Rd.	12	
	(b)	Gregorio Ave.	John Frederick Dr.	NC	WB	В	N. of Garner Rd., E. of Southcote Rd.	12	
	(C)	Sexton Cres.	John Frederick Dr.	NC	EB	В	N. of Garner Rd., E. of Southcote Rd.	12	
	(d)	Stiles St.	Gregorio Ave.	NC	SB	В	N. of Garner Rd., E. of Southcote Rd.	12	
ed	(e)	Stiles St.	John Frederick Dr.	NC	WB	В	N. of Garner Rd., E. of Southcote Rd.	12	
nd			Ś	Section "C"	Flamborou	gh			
commended	(f)	Fellowes Cres. (East int.)	Niska Dr.	EB/WB	NB/SB	А	S. of Parkside, E. of Main St.	15	
	(g)	Milburough Line	6 th Concession E.	EB	NB	А	East Flamborough	15	
0 C C	Section "D" Glanbrook								
Re	(h)	McAllistar Dr.	Cook St.	NC	EB	А	S. of Binbrook Rd., W. of Hwy.56	11	
	(i)	McAllistar Dr.	Binhaven Blvd.	NC	WB	В	S. of Binbrook Rd., W. of Hwy.56	11	
	(j)	Odonnell Dr.	Whitwell Way	NC	NB	А	S. of Binbrook Rd., W. of Hwy.56	11	
	Section "E" Hamilton								
	(k)	Oak Knoll Dr.	Dromore Cres.	EB Yield	EB	А	Westdale, N. of King St. W.	1	
	Section "G" Former Regional Roads								
	(I)	Charlton Ave.	Walnut St.	NB/SB	EB/WB	В	E. of John St., S. of Young St.	2	
	(m)	Parkside Drive	Evans Rd.	NB	EB/WB	С	Waterdown, N. of Dundas St.	15	

That Committee provide direction in regard to the following stop controls:

Not Recommended		Intersection			Stop Direction			
		Street 1	Street 2	Existing	Requested	Class	Location / Comments / Petition	Ward
	(a)							
	(b)							
	(C)							

Legend

No Control Existing (New Subdivision) - NC

Intersection Class: A - Local/Local B - Local/Collector C - Collector/Collector

Authority: Item: Name of Committee Report: CM: Date

Bill No.

CITY OF HAMILTON

BY-LAW NO. 13-

To Amend By-law No. 01-215 Being a By-law To Regulate Traffic

WHEREAS sections 8, 9 and 10 of the Municipal Act, 2001, S.O. 2001, c. 25, authorize the City of Hamilton to pass by-laws as necessary or desirable for the public and municipal purposes, and in particular paragraphs 4 through 8 of subsection 10(2) authorize by-laws respecting: assets of the municipality, the economic, social and environmental well-being of the municipality; health, safety and well-being of persons; the provision of any service or thing that it considers necessary or desirable for the public; and the protection of persons and property;

AND WHEREAS on the 18th day of September, 2001, the Council of the City of Hamilton enacted By-law No. 01-215 to regulate traffic;

AND WHEREAS it is necessary to amend By-law No. 01-215.

NOW THEREFORE the Council of the City of Hamilton enacts as follows:

1. Schedule 5 (Stop Control) of By-law No. 01-215, as amended, is hereby further amended by adding to Section "A" (Ancaster) thereof the following items, namely:

"Dyment Crt.	Eastbound	John Frederick Dr.
Gregorio Ave.	Westbound	John Frederick Dr.
Sexton Cres.	Eastbound	John Frederick Dr.
Stiles St.	Southbound	Gregorio Ave.
Stiles St.	Westbound	John Frederick Dr."
And by adding to Section "C" (F	lamborough) thereof the fo	llowing items, namely:
"Fellowes Cr.	Northbound/Southbound	Niska Dr. (East int.)
Milburough Line	Northbound	6 th Concession E."

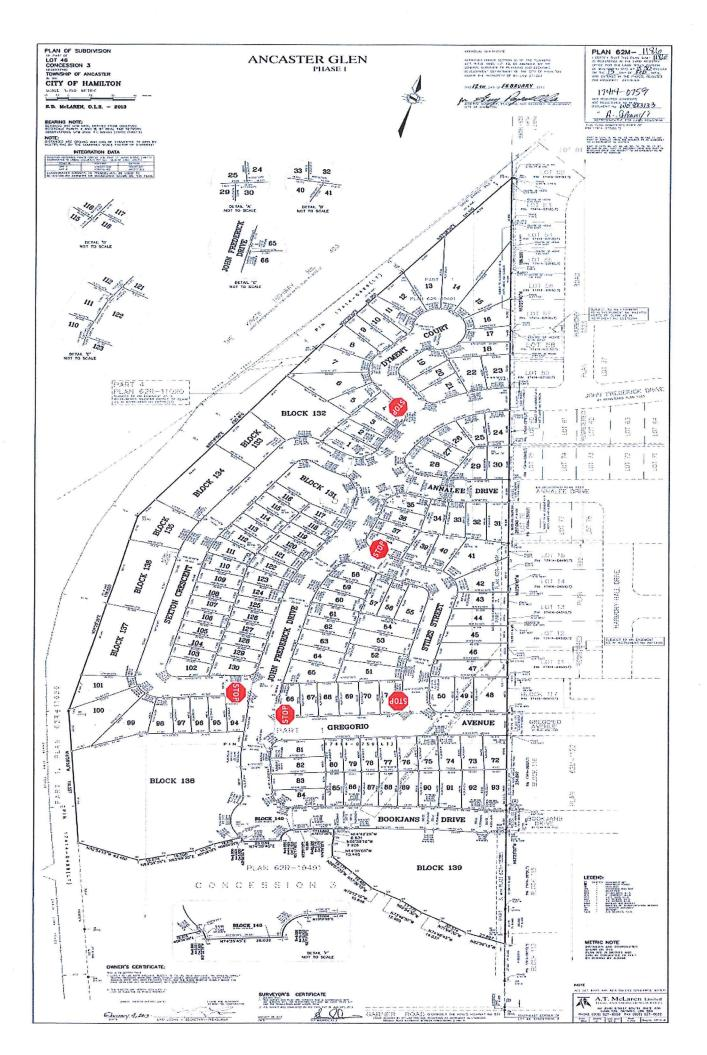
Page 2 of 2

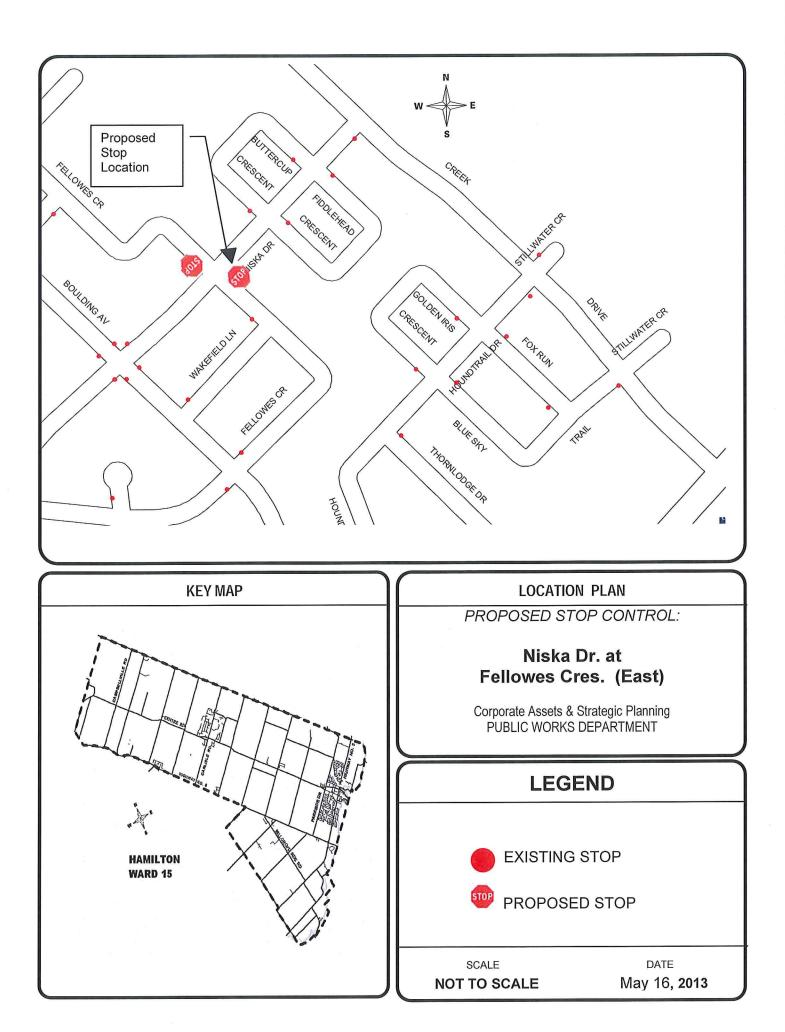
And by adding to section "D" (Glanbrook) thereof the following items, namely:

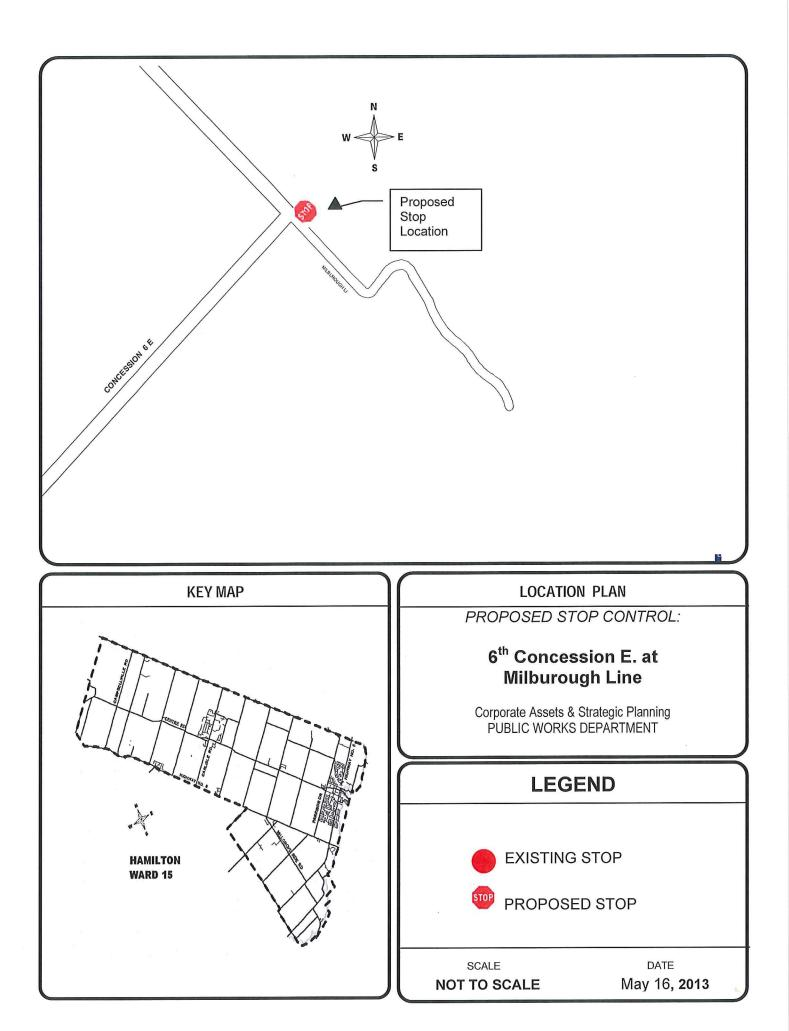
"McAllistar Dr.	Eastbound	Cook St.			
McAllistar Dr.	Westbound	Binhaven Blvd.			
Odonnell Dr.	Northbound	Whitwell Way"			
And by adding to section "E" (Ha	amilton) thereof the following	items, namely:			
"Oak Knoll Dr.	Eastbound	Dromore Cres."			
And by adding to Section "G" (Former Regional Roads) thereof the following items, namely:					
"Charlton Ave.	Eastbound/Westbound	Walnut St.			
Parkside Dr.	Eastbound/Westbound	Evans Rd."			
 Schedule 4 (Yield Sign Locations) of By-law No. 01-215, as amended, is hereby further amended by deleting from Section "E" thereof the following item, namely: 					
"Oak Knoll Dr.	Eastbound	Dromore Cres."			

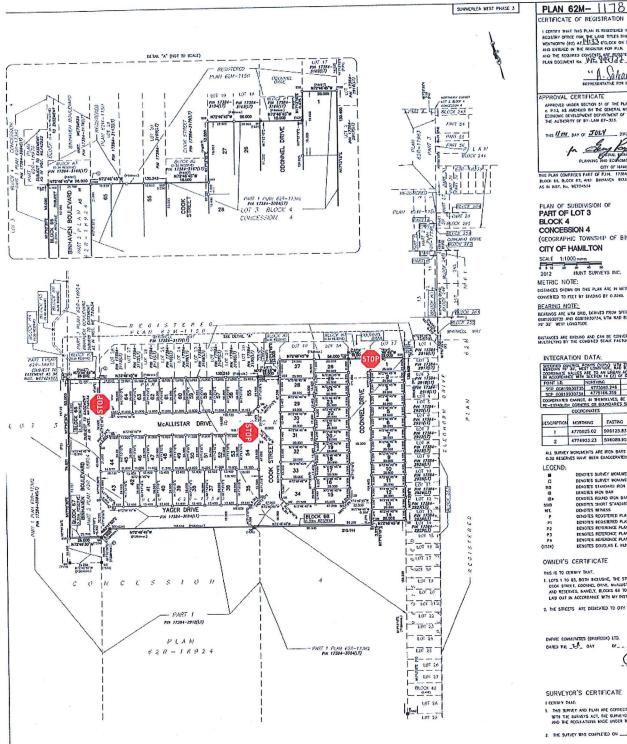
- 3. Subject to the amendments made in this By-law, in all other respects, By-law No. 01-215, including all Schedules thereto, as amended, is hereby confirmed unchanged.
- 4. This By-law shall come into force and take effect on the date of its passing and enactment.

PASSED and ENACTED this	day of	, 2013.
-------------------------	--------	---------









TEAT VERI LI LO	
CERTIFICATE OF REGISTRATION	
LEATURE MUT HOS PLUE HERESTLEEN IN BE LAD HESTEN OTHER CON EL LAD THESE BUDGER HESTEN OTHER ALL AND ALL AND ALL HESTEN OTHERE AND ALL AND ALL AND NO HERE EN ALL AND ALL AND ALL AND NO HERE EN ALL AND ALL AND ALL AND NO HERE AND ALL AND ALL AND ALL AND ALL AND NO HERE AND ALL AND ALL AND ALL AND ALL AND ALL AND NO HERE AND ALL AND ALL AND ALL AND ALL AND ALL AND ALL NO HERE AND ALL AND	
REPRESENTATIVE FOR LAND REDSTRAR	
APPROVAL CERTIFICATE	
APREVID UNLER SECTION SI OF THE FLUNNING ACT, R.S.O. 1993 C. P.J., AS ANDALD BY THE GENERAL MANAGER OF FLUNNING AN ECONOMIC CONLIDENT DURATION TO THE OTTO OF HUMLICH I THE AUTHORITY OF BY-LAW 07-323.	0
PHS II PH DAY OF JULY 2017 A Gray Consulta PLANNES NO ECHEMICE	
OTTY OF HAME TON THIS PLAN COMPRISES PART OF PLIN. 17384-3064(LT)	
BIS PLAN COMPERS FOR CE FAR. CLASS SOLAR PROJECT TO BLOCK 66, BLOCK 67, AND BINGAVEN BOLLEVARD ARE BURGED TO AS IN NOT. No. WE734534	EASDADAT
FLAN OF SUBDIVISION OF PART OF LOT 3	
BLOCK 4	
CONCESSION 4	
(GEOGRAPHIC TOWNSHIP OF BINBROOK)	
CITY OF HAMILTON	
SCH E 1-1000	

SCALE 1:1000 HUNT SURVEYS INC. METRIC NOTE: METRIC NUTE: DISTANCES SHOWN ON THIS PLAN ARE IN NETRES AND CAN BE CONVERTED TO FULL BY ENDING BY 0.3048. BEARING NOTE:

MONTERED FILVIEL ELERADS ARE UND ORD, DEPARD FROM SPECIFIED CONTECL POINTS CONTROL FOR AND COMPANYING, UND RAD RAD FOR 17, CONTROL MERCI 197 30. WEST LONGTONE

THE ARE CREATE AND CAN BE COLUMN TO 100 100 000

DISTAN	DISTANCES ARE CROCKD AND CAN BE CONVERTED TO GRO UT MULTIPLYING BY THE CONSIDED SCALE FACTOR OF OURSIDER.						
IN	TEGRA	TION DATA:					
SE	VERGEN OF ST. MEST CONTROL AND BY CALACTERIA						
000 N	DOORDHAT VALUES AFE TO AN LEBNI ACCUTATY N ACCUPICANCE WITH SECTION 14 (2) OF CHEC 215/10						
	NT LD.	NORTHIN	G	EASTING 597443.891			
	P 00819	030714 47751	66.359	597328.715			
	THE PARTY AND THE WOLL SEE AF USED TO						
R-	COOPDINATES CONTRACT OF BOLINDARES SHOWN ON THIS PLAN COOPDINATES						
es.	ESCRIPTION NORTHING EASTING						
	1	4775025.02	595125.83				
	2	4774903.23	596089.95	1			
4	L SURVEN	NONUMENTS ARE VES HAVE BEEN I	E HON BARS I	INLESS OTHERWISE MOTED FOR CLARITY.			
LE	GEND:						
		DENOTES SUR	VEY HOMENEN	TFOLED			
0		PENOTES SUB	NEY WOMINES	T PLANTED			
S		DENDIES HO	N BAR				
		PENDIES BOL	NO IPCN 845				
553		CENDIES SH	RT STANDARD	IRON BAR			
W.		DENOTES WIT	ISTERED PLAS	100-000			
		DENOTES REC	STERED PLAN	624-1147			
P	2	DENOTES FO	DEN'E FLAN	62R-18924			
•		DENDIES RE	ERONCE PLAN	6214-1061			
(153		DENOTES DO	TRENCE PLAN	015			
ter L	OWNER'S CERTIFICATE INS IS TO CREWY DAT. 1. LOTS 10 65, 9379 HOLDING, THE STRETTS, KAMEY ENAVORN ROLLEY COCK TRUE, COCHAEL OWN, MALUELTAR DWY, AND YACHT DRM. AND RELEVING, MOREL, ROCK 45 TO 64, 9371 HOLDING HAVE HER LOD OUT IN ACCREMANCE WITH WY TRUETACE. 2. INS SERIETS ARE DESIGNED TO OFF OF HANLING AS FREUE HORMAN						
0	afire con Ato Par	ARIMITES (07839) _1_2_ OAY	6l	3D			
		OR'S CERT	FICATE	×			
	ERIPY I		SE CONTES	AND IN ACCORDANCE			
	100 100	E BURVEYS ACT.	HE SJRW YCH	S ACT AND THE LAND BILLS A			
2.	nti Sj	RVEY WAS COMPLI	ETED ON	May 25 2012.			
0	ATE	ay 28	Quarja	Buglas E. Amt			
1	-		-	MARPING			
	HUNT SURVEYS LAND SHORNATION STRATES						
	1	HUNT	45-A Mast	Wange Street, Live 257			
		IRVEYS	809	L43 392			
	JURVETS BUD (805) 741-8754 IN 6 FAX (805) 744-4825						
			144	the the test			

TLIPHONE (205) 744-8754 FAX (105) 764-4412

