

WELCOME TO THE CITY OF HAMILTON

PLANNING COMMITTEE

January 15, 2019

PED19001 – (ZAC-18-017)

Application for Amendment to the City of Stoney Creek Zoning By-law No. 3692-92 for Lands Located at 560 Grays Road, Hamilton and Stoney Creek.


Presented by: Jennifer Roth



B1/S-872-C/S-872 600 592 588 LC, R4 584 C^{580} FRANCES AV GC 77 78 R2 -33 74 GRAYSRD 72 73 70 69 **P3** 67 GC-1 NORTH SERVICE RD QUEEN ELIZABETH WY M3 (361) M3 SOUTH SERVICE RD / 190 188 172 172 170 168 166 162 159 159 159 M3 Site Location **Location Map** Hamilton PLANNING AND ECONOMIC DEVELOPMENT DEPARTMENT File Name/Number: ZAC-18-017 Dec. 3, 2018 Planner/Technician: Lake Ontario Scale: N.T.S. Appendix "A" JR/VS **Subject Property** 560 Grays Road Change in Zoning from the Multiple Residential "RM3-58" Zone to Multiple Residential "RM3-58" Zone, Modified. Key Map - Ward 10 N.T.S.

PED19001 Appendix A





SUBJECT PROPERTY



560 Grays Road, Hamilton & Stoney Creek



PED19001

Appendix C







Northwest corner of Grays Road and Frances Avenue






Northeast corner of Frances Avenue and Drakes Drive





Southwest corner of Drakes Drive and North Service Road





Grays Road looking north with Single Detached Dwellings





Frances Road looking east





Frances Road at Drakes Drive - recently approved Townhouses





Drakes Drive looking south to North Service Road






North Service Road looking west

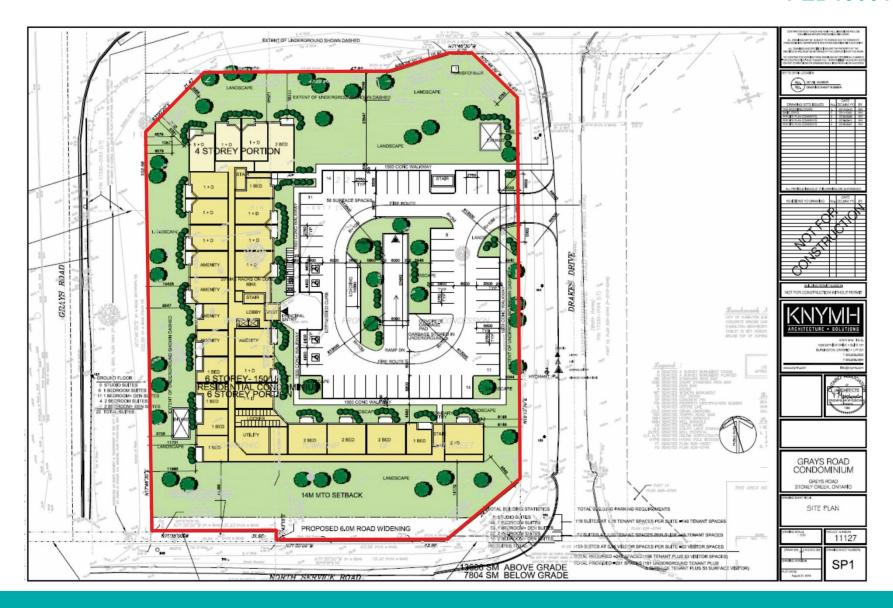








PED19001








Rendering





THANK YOU FOR ATTENDING

THE CITY OF HAMILTON PLANNING COMMITTEE