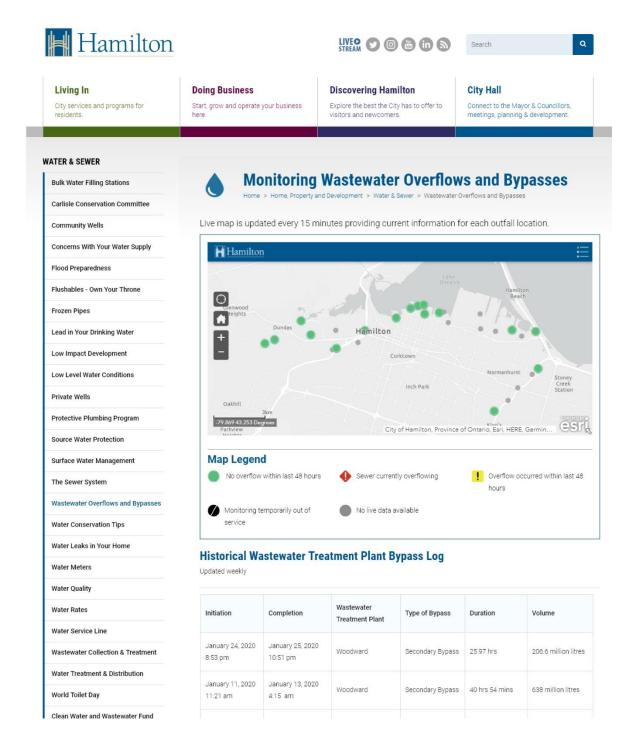
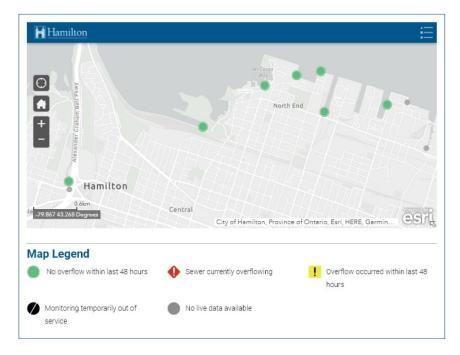
# Visual of Live Combined Sewer Overflow & Wastewater Bypass Monitoring Map

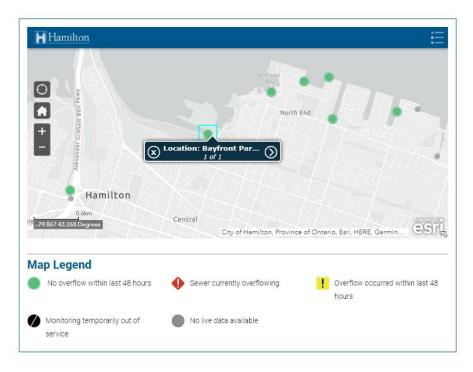
### Landing Page with Live Map:



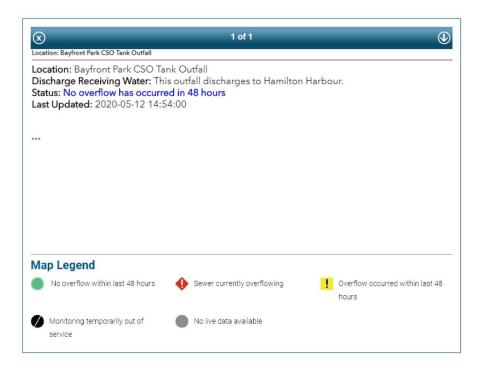
## Zoom into areas of the map:



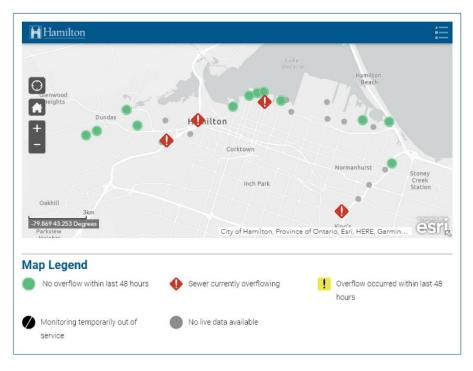
## Map icons are clickable:



More information is provided about that location including the Last Update Date and Time:



#### Examples of overflows at 4 CSO Locations:



Examples of locations that have overflowed in the last 48 hours:

