

WELCOME TO THE CITY OF HAMILTON

PLANNING COMMITTEE

July 14, 2020

PED20055 - (ZAC-17-076 / 25T-201711)

Applications for Zoning By-law Amendment and Draft Plan of Subdivision for Lands Located at 1218 and 1226 Barton Street, and 1219 Highway No. 8, Stoney Creek

Presented by: Tim Vrooman



R6 MS M3 19 1214 1202 1198 1208 21 1182 CHIANTI CR 29 13 31 15 33 35 17 6 37 19 39 1188 10 41 43 45 7 8 8 8 9 8 5 8 5 79 34 AS 36 38 49 40 42 TUSCANI DR 11 1 8 50 52 1233**R1** 1219 R1-2-1203 R1 1187 R1 1230 1238 Site Location **Location Map** Hamilton PLANNING AND ECONOMIC DEVELOPMENT DEPARTMENT File Name/Number: February 21, 2020 ZAC-17-076 / 25T-201711 Planner/Technician: Scale: Appendix "A" TV/VS Subject Property 1218 and 1226 Barton Street & 1219 Highway No. 8 Block 1 - Change in Zoning from the Agricultural Specialty "AS" Zone to the Single Residential "R4-35" Zone, Modified Block 2 - Change in Zoning from the Rural Residential "RR" Zone to the Single Residential "R4-35" Zone, Modified Block 3 - Change in Zoning from the Single Residential "R1" Zone to the Single Residential "R4-35" Zone, Modified Block 4 - Change in Zoning from the Agricultural Specialty "AS" Zone to the Single Residential "R4-36" Zone, Modified **}** Block 5 - Change in Zoning from the Agricultural Specialty "AS" Zone to the Single Residential "R4-36(H)" Zone, Modified, Holding Block 6 - Change in Zoning from the Agricultural Specialty "AS" Zone to the Single Residential "R4-37" Zone, Modified Block 7 - Change in Zoning from the Agricultural Specialty "AS" Zone to the General Commercial "GC-30(H)" Zone, Modified, Holding **////////** N.T.S. Key Map - Ward 10

PED20055 Appendix A



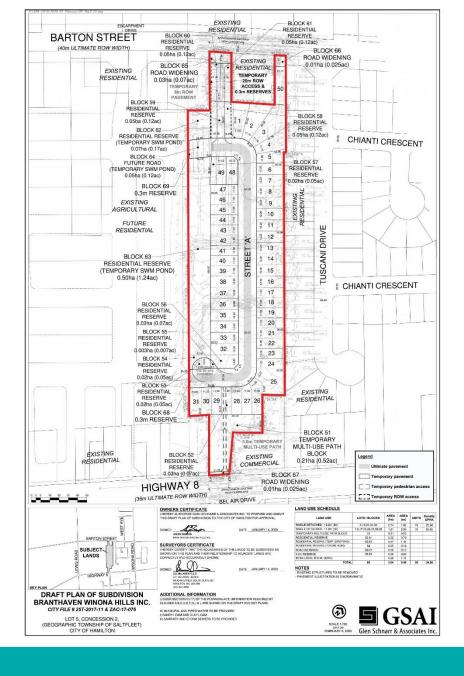


SUBJECT PROPERTY



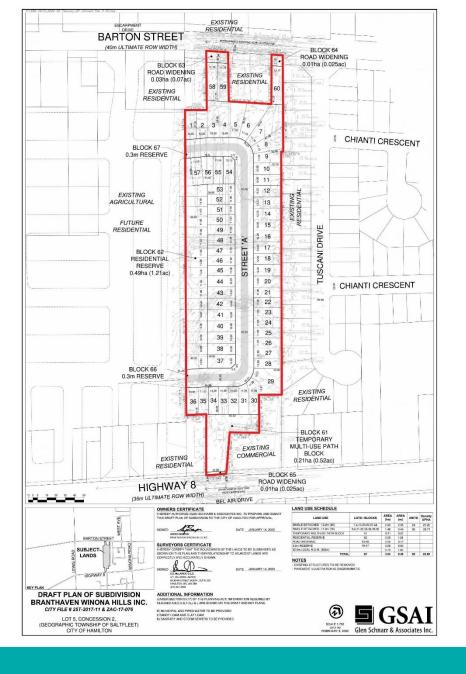
1218, 1226 Barton Street & 1219 Highway No. 8, Stoney Creek





PED2055 Appendix D





PED2055 Appendix F





Northeast end of site from Barton Street





Northwest end of site from Barton Street





Existing buildings on north side of site along Barton Street





Existing buildings on north side of site along Barton Street





View to the east along Barton Street





Existing buildings on north side of Barton Street across from site





View to the west along Barton Street





View to the south along Tuscani Drive, adjacent to the site to the east





South end of site from Highway No. 8





Existing banquet hall on the south side of site along Highway No. 8





View to the west along Highway No. 8





View to the east along Highway No. 8






Existing buildings on south side of Highway No. 8 across from site





View to the south along Bel Air Drive across from site





THANK YOU FOR ATTENDING

THE CITY OF HAMILTON PLANNING COMMITTEE