CONSERVAMON HOTSPOTS NEED YOU

4.6

June 10, 2020

JUN 3 0 2020

Dear Mayor and Council,

As a province we have a history of putting environmental values into practice through laws, policies and regulations designed to protect and restore the natural systems that provide clean water, air, soil and habitat.

That's why the Wilderness Committee is concerned by the actions of the current provincial government to gut and weaken environmental oversight.

The COVID-19 crisis has made many of us even more aware of the deep connection a healthy environment has on human health and our economy. We're collectively confronting multiple crises — health, climate and biodiversity. We need to hold fast to our ability to protect the nature that sustains us now more than ever.

We need our representatives in government to speak up for environmental values.

In our latest report, *Conservation Hotspots*, we expose the impacts of environmental deregulation on wetlands, forests, biodiversity and climate by highlighting local cases from across the province and the communities taking action to conserve what they love.

As an elected official, you must advocate for protections for stronger protections for wetlands, forests and species at risk. You must oppose the weakening of environmental regulations in the name of cutting "red tape." Industry and "opening Ontario for business" cannot come at the expense of environmental values.

continued over...

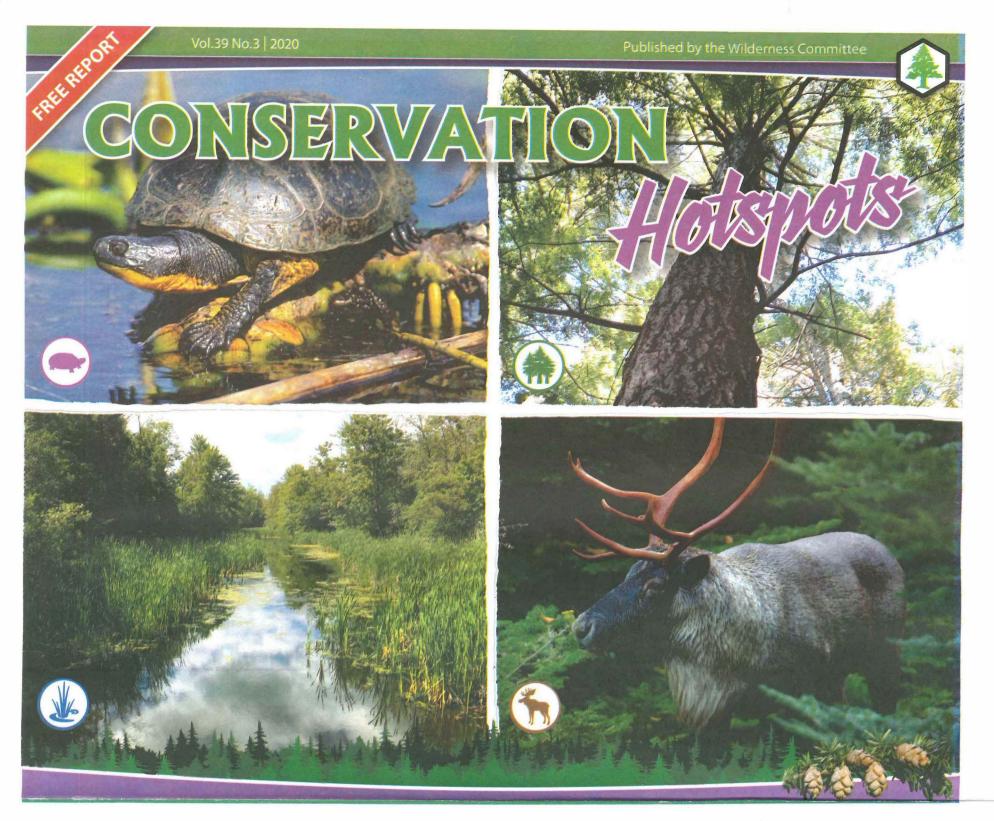


NATIONAL OFFICE 46 E. 6th Avenue Vancouver, BC V5T 1J4 Toll Free: 1-800-661-9453 In Vancouver: (604) 683-8220 WildernessCommittee.org Please read our latest publication and contact me at 647-208-4026 or at katie@wildernesscommittee.org to discuss these issues further.

Together we must fight for Ontario's legacy of protection.

For the wild,

Katie Krelove | Ontario Campaigner



STATUS OF ENVIRONMENTAL PROTECTION IN ONTARIO: THREATENED

The world is living in a

time of twin dimate and

biodiversity crises



Katie Krelove
Ontario
Campaigner,
Wilderness
Committee

@wildernewsON

People in Ontario have a long history of environmental stewardship and protection. Indigenous nations have rooted relationships with nature in their economies, laws and cultures since time immemorial. These values are embedded in the original treaties that shape this land. Ontarians value experiences in nature for the tranquility, beauty and wonder they provide.

Fresh water, forests, grasslands, clean air and a stable climate are essential to our quality of life. Over the last few centuries Ontarians have reaped the rewards of these diverse ecosystems, but intensive resource extraction, urban development and failure to honour the treaties have also left them heavily degraded.

Southern Ontario has lost nearly three-quarters of its wetlands in addition to much of its original forest and grasslands cover.¹ Central and northern forests, wetlands and peatlands are threatened by

unsustainable logging and mining. This puts the climate, wildlife and remote Indigenous communities at risk. Over 240 species are identified as at risk in Ontario, with habitat loss the main cause.²

Science and Indigenous knowledge make it clear we need to do much better at conserving and

restoring the ecosystems sustaining us. The UN has highlighted the potential of nature-based solutions in addressing climate change. Canada has committed to protecting 17 per cent of land by 2020 and a quarter by 2025 and has enlisted Indigenous leadership to create Indigenous



Photos top: Blanding's turtle (Robert McCaw), Catchacoma old-growth hemlock forest (Cameron Douglas), Beverly Swamp (Don Maclean), boreal caribou (Hidehiro Otake), Photo bottom: cerulean warbler (Jeff Nadler),

Protected and Conserved Areas to meet these goals.⁴⁵ All of this means business-as-usual in Ontario is not going to cut it.

There are provincial laws aimed

at environmental protection. Often these have been hard-won by pressure from environmental organizations and grassroots

communities. These laws, however, are always at risk of being tampered with and weakened by the government of the day.

The current government, under a mandate of "opening Ontario for business," has launched an attack on the environment under the guise of cutting "red tape." Some cuts made headlines early on, such as closing the office of the environmental commissioner and shutting down clean energy projects. They cancelled the cap-and-trade program and replaced it with a climate plan with reduced targets that was blasted by the auditor general as "not supported by sound evidence."

The government has also targeted laws aimed at conserving natural systems. Many changes have largely gone unnoticed, tucked away in bureaucratic language within huge



Photos: pickerel frog (Robert McCaw),

omnibus bills. Together they amount to death by a thousand cuts. Under pressure from industry, they've created loopholes making it easier for sprawl developers to expand without limits, quarry pits to dig into significant wetlands and have gutted protections for species-at-risk. They've proposed doubling logging in the boreal forest and exempting industry from government and public oversight.

It's vital for all of us to be vigilant and raise our voices to challenge this dismantling of environmental protections. We've already seen the premier back down from plans to open the Greenbelt to development due to massive public outcry — proving people power can take down corporate greed.*

This report highlights critical conservation hotspots to illustrate what's at stake when protections get cut and how communities are fighting back.



HOTSPOT #1: BATTLEGROUND BOREAL FOREST

WHAT'S AT STAKE:

Sustainable forestry, boreal caribou and essential carbon storage.

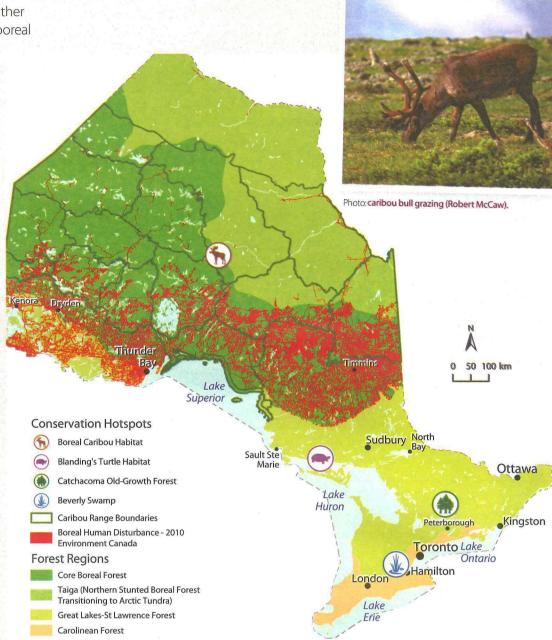
THE THREAT: Ontario's Ministry of Natural Resources and Forestry has released a new forest sector strategy that proposes doubling logging in the boreal forest and weakening environmental oversight of the industry by exempting it from the Endangered Species Act (ESA) and environmental assessments. This is a reckless, shortsighted mistake for an industry already pushing this globally significant ecosystem to the brink.

Most Ontarians live far from the vast boreal forest but we all recognize its essential natural values. It's a life-support system for remote northern towns and First Nations, and for wildlife such as the iconic caribou. The entire world benefits from its status as a global carbon storehouse, helping to mitigate against climate change.

While forestry can be a part of healthy rural economies if done sustainably, it requires public, scientific and Indigenous oversight and a clear, enforceable plan to protect intact forests. The

strategy proposed by the current government achieves neither and puts the fate of the boreal firmly in the hands of private corporations.

WHAT'S MISSING: Caribou are considered a canary in the coal mine for the health of the boreal forest because they need large tracts of undisturbed forest. In 2012, concerned by evidence of a dangerous decline in caribou population due to habitat degradation from human activities, the federal government asked provinces to prepare habitat protection plans by 2017.10 Ontario failed to meet this deadline and still has no mandatory protections for caribou habitat. The new forest strategy conspicuously makes no mention of caribou nor the province's commitment to





HOTSPOT #2: BATTLEGROUND BEVERLY SWAMP

conservation under the

federal mandate.

LOCATION: Hamilton Conservation Authority lands, City of Hamilton, Treaty 3 territory.

WHAT'S AT STAKE: Significant wetland and a healthy climate.

THE THREAT: Enbridge Gas is seeking permission to build a \$204 million, 10 km natural gas pipeline through one of the largest forested wetlands in southern Ontario, known as the Beverly Swamp. The 2,300-hectare wetland is partly owned and managed by Hamilton Conservation Authority — visitors to the conservation area can hike to stunning silver maple, cedar and aspen swamps, cattail marshes, meadows and ponds that support diverse wildlife. It's a natural water source and sponge, storing water to prevent flooding. Streams flowing through the Beverly Swamp drain into Lakes Erie and Ontario.

If approved, pipeline construction would cross three creeks and include blasting through bedrock. In what might be considered backwards planning, Enbridge only has to do an ecological study *after* the project is approved by the Ontario Energy Board. Hamilton Conservation Authority has said they won't grant

CONSERVATION AUTHORITIES ON THE CHOPPING BLOCK?

Since 1946, 36 conservation authorities (CAs) across Ontario have run programs to conserve natural systems and protect people and property from flooding. CAs monitor and protect watersheds from irresponsible development.

But, the Ford government seems poised to limit the power of CAs. They've already cut funds to flood prevention and big developers are pushing to remove CAs role in land-use permitting — paving the way to paving wetlands.¹⁵

access to the part of the route it owns until a full environmental assessment is done."

This project is a double whammy threat. The pipeline would allow for an expansion of Ontario's natural gas-fired electricity and increased carbon emissions. The proposal has

brought attention to the provincial government's projection of a 300 per cent increase in natural gas-fired electricity over the next five years. This would fly in the face of even the current "Made-in-Ontario"

climate plan, which relies on a decrease in emissions from



natural gas.12

Enbridge also wants to put

the cost of the project on

households, increasing rates

Ontario by \$120 million.13 Like

many municipalities, the City

climate emergency and, along

with the Wilderness Committee

of Hamilton has declared a

and others, is pushing the

consider the climate impacts

continue down this dangerous

of the project. Will Ontario

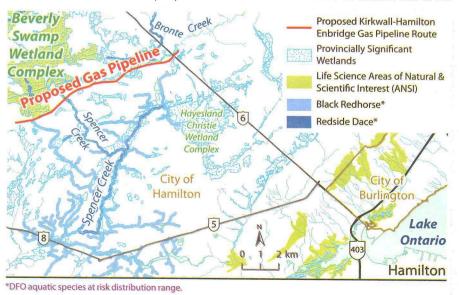
path, or invest in electricity

conservation and renewable

Ontario Energy Board to

for consumers throughout

Photos: Beverly Swamp (Don Maclean).



=

HOTSPOT #3: BATTLEGROUND BLANDING'S TURTLE HABITAT

LOCATION: Serpent River Watershed, Township of the North Shore, Robinson-Huron Treaty territory.

WHAT'S AT STAKE: 115 hectares of pristine wetland and habitat for species at risk.

THE THREAT: The gravel company, Darien Aggregates, has applied to dig a massive quarry on provincial Crown land recently found to be critical habitat for Blanding's turtles. The turtles are a threatened species with protection under Ontario's ESA. The company has convinced the township to rezone the site for mining by promising jobs and dollars. It will be up to the

Ministry of Natural Resources and Forestry to approve or deny the license. The decision will, in part, be based on an environmental study — one conducted by a private consultant for the company. If that seems like a potential conflict of interest, keep reading.

THE SCIENCE: Scientists from
Laurentian University independently
surveyed the turtle population on
the site. That study found many
more turtles than the company's
study. In fact, they called it the
densest population of Blanding's
turtles in Ontario. They concluded
the quarry should be rejected given
at least 63 per cent and at most all
of the proposed area is endangered
species habitat, with low tolerance to
disturbance. To add insult to injuring



Photos: Blanding's turtle habitat in the North Shore (Rhonda Kirby).

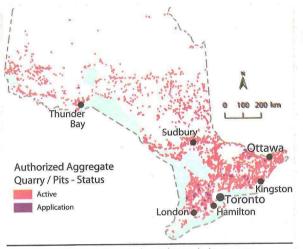
turtles, when the scientists shared their results, the company and their consultant launched a defamatory attack. They spread accusations of academic misconduct. The scientists were forced to hire lawyers to get a retraction. It remains to be seen

whether public or privatized science will have more sway with the ministry.

THE LOOPHOLES: Sadly the ESA includes exemptions allowing for habitat destruction if industry says it will provide an "overall benefit" to wildlife. This could be the creation of new habitat somewhere else or rehabilitation after the project is over. Darien Aggregates estimates rehabilitation of the wetland would take over 130 years, but scientists question whether that's even possible.18 A brand new loophole put in by the Ford government makes it even easier. It's a "pay-to-slay" policy — companies can pay a fee to a conservation fund instead of protecting habitat.19

LOCAL OPPOSITION: North
Shore citizens and members of
Serpent River First Nation protested
the municipal rezoning and are
challenging it through the Local
Planning Appeal Tribunal. If that
appeal is turned down, there will
be opportunities for public input
through the province's environmental
registry. We all need to tell the
government: approval of the
Darien quarry would stomp all
over the ESA by destroying critical





Aggregate (gravel) mining in Ontario is a huge industry and a threat to many significant wetlands and forests.

HOTSPOT #4: BATTLEGROUND CATCHACOMA OLD-GROWTH FOREST

LOCATION: Crown land, north of Catchacoma Lake, Peterborough County, Williams Treaties territory.

WHAT'S AT STAKE: Rare old-growth eastern hemlock forest.

THE THREAT: The

550-hectare Catchacoma forest was recently identified by ecologists from Ancient Forest Exploration and Research as the largest known old-growth eastern hemlock forest. 20 Oldgrowth forest is rare in highly developed southern Ontario and deserving of protection, yet data on it is lacking. The Catchacoma stand is licensed for commercial logging by Bancroft Minden Forest Company, which means the ecological integrity and oldgrowth features that support forest-dependent species are at risk of being compromised by harvesting and road building.

The Ministry of Natural Resources and Forestry, in charge of reviewing forest management plans, needs to step up to the task of doing a full inventory of old-growth locations, identifying habitat for species at risk and implementing conservation status for ecologically significant natural heritage systems. So far the ministry has not responded to a Wilderness Committee request for information about species-at-risk identified in the Catchacoma stand.

WHAT'S NEEDED: Ontario's Biodiversity Strategy set a target of protecting 17 per cent of land by 2020, in line with Canada's UN commitment.²¹ The Ford government's "Made-in-Ontario" climate plan also recognizes conservation of old-growth

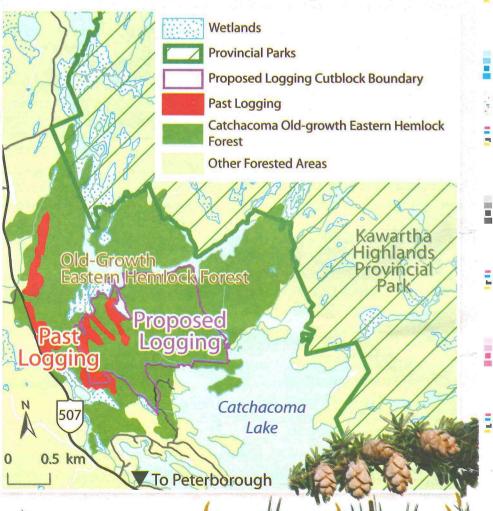


Photos: Catchacoma old-growth hemlock trees (Cameron Douglas).

and other natural areas as playing an important role in mitigating and adapting to climate change.²² Yet Ontario has been stalled at under 11 per cent protected and has no plan to achieve more. The upcoming mandatory public consultations on the Bancroft

Minden Forest Company's new 10-year management plan are an opportunity for the Wilderness Committee, Ancient Forest Exploration and Research and local citizens to push for a pathway to protection for Catchacoma and other old-growth stands.

turtle habitat.



hile we fight for new conservation areas, the battle to uphold the intentions of protected status — ecological integrity above private use — continues. Two of

Ontario's most beloved provincial parks still do not meet these goals. Sixty-five per cent of Algonquin Provincial Park remains open to commercial logging. Both Algonquin and

Rondeau provincial parks — home to the highest number of speciesat-risk — still lease land for private cottages, despite over 60 years of government promises to phase this

out. Ontario's Provincial Parks and Conservation Reserves Act identifies ecological integrity as the main value of protected places. Private profits or property have no place in parks.



Photo: whip-poor-will roosting (Robert McCaw).



Photo: bird's-foot violet (Robert McCaw).



Photo: eastern flowering dogwood (Robert McCaw).

ONTARIO NOT-FOR-SALE

▲ / e can't and won't take it anymore. The Wilderness Committee has joined with -a coalition of environmental organizations and grassroots groups to build awareness and capacity to oppose the Ford government cuts to environmental policies and regulations in favour of unsustainable industry and development. Together all of us must stand up and tell our government: Ontario is not for sale.



Photos: five-lined skink (Robert McCaw),



Photos: volunteers in the Catchacoma old-growth

REFERENCES

- "Protecting Ontario's wetlands,' Chapter 1, Back to Basics 2018 Environmental Protection Report." Environmental Commissioner of Ontario. 2018. https://bit.ly/2XZbNnJ
- 2. "'Southern Ontario's Disappearing Forests,' Chapter 2, Back to Basic 2018 Environmental Protection Report." Environmental Commissioner of Ontario. 2018. https://bit.ly/34VgVL8
- "Special Report on Climate Change and Land, Summary for Policymakers." IPCC. Jan. 2020. https://bit.ly/2VvC4sr
- "Federal government promises landmark nature protection." Nature Canada. Dec. 13, 2019. https://bit.ly/3avHelU
- Enns, Eli. "Indigenous Protected and Conserved Areas (IPCAs): Pathway to achieving Target 11 in Canada through reconciliation." International Union for Conservation of Nature. Feb. 19, 2018. https://bit.ly/3byHsAo
- McSheffrey, Elizabeth. "Ontario cancelling 758 'unnecessary and wasteful' renewable energy contracts." National Observer. Jul. 13, 2018. https://bit.ly/3bwNXns
- Lysyk, Bonnie. "Province's plan to address climate change not yet supported by sound evidence: auditor general." Office of the Auditor General of Ontario. Dec. 4, 2019. https://bit.ly/2Vv02Ef
- . Jeffords, Shawn. "Ontario reverses course on bill that could open Greenbelt to development." CTV News. Jan 23, 2019 https://bit.ly/2KnWhtK
- "Ontario's Forest Sector Strategy (Draft)." Government of Ontario. Dec. 4, 2019. https://bit.ly/3buTRFL
- 16."Recovery Strategy for the Woodland Caribou (Rangifer tarandus caribou), Boreal population, in Canada." Environmental and Climate Change Canada. 2012. https://bit.ly/34VlyUk
- 11. Leitner, Richard, "Hamilton Conservation Authority opposes Enbridge easement for pipeline through Beverly S HamiltonNews.com. Feb. 7, 2020. https://bit.ly/2yAPxWK
- 12."A Made-in-Ontario Environment Plan." Government of Ontario. Nov. 29, 2018. https://bit.ly/3buwUSR
- 15."Ontario Energy Board Docket No. EB-2019-0159, Exhibit A, Tab 3, page 5." Ontario Energy Board. 2019.
- 14. Sved, Fatima. "Doug Ford orders 'wind down' of nonessential conservation authority programs." National Observer. Aug. 19, 2019. https://bit.ly/3aozeJW
- 15. Jones, Allison. "Ontario cuts conservation authority funding for flood programs." The Canadian Press. Apr. 21, 2019. https://bit.ly/3bux7W9
- 16. Zagorski, Gabriella M., Douglas R. Boreham, and Jacqueline D. Litzgus, "Endangered species protection and evidence based decision-making: Case study of a quarry proposal in endangered turtle habitat." Global Ecology and Conservation. 2019. https://bit.ly/2x18Xnp

17.Ibid

19. Cook, Stephen. "Ontario plans to address developers' needs in new Endangered Species Act." The Globe and Mail. Apr. 18, 2019. https://tgam.ca/3bBv42U

26/lbrahim, Noor. "Research group targets Peterborough County area for old-growth forests bal News. Ju https://bit.ly/3bxrbf0

21."Ontario's Biodiversity Strategy 2011 Protecting What Sustains Us." Ontario Biodiversity Council. 2011. https://bit.

22."Ontario's parks and protected areas." Government of Ontario. https://bit.ly/3auC4Nx

CREDITS

Writing: Katie Krelove Editing: Alex Hsuan Tsu Art Director: Sue Fox Graphic Design: Kelvin Yip

Mapping: Geoff Senichenko Wilderness Committee, Vol.39, No.3, 2020.

Canadian Mail Product Sales Agreement No. 0900567 Posted in Vancouver for free distribution, Printed in Canada on recycled newsprint with vegetable-based inks.

Press Run 20,000 © Wilderness Committee 2020. All rights reserved. Written material may be used without permission when credit is given

Published by

Wilderness Committee - National Office 46 E. 6th Avenue, Vancouver, BC V5T 1J4

/WildernessCommittee @WilderNews @WilderNews







Write to your MPP and tell them:

- Strengthen protections for wetlands, forests and species at risk.
- Oppose weakening of environmental regulations in the name of cutting "red tape."
- Follow the federal government's commitment and protect 25 percent of lands by 2025.
- Make a plan to protect intact boreal caribou habitat.
- Maintain the role of conservation authorities in land-use planning, permitting, monitoring, stewardship and education.



Photo: volunteers in the Catchacoma old-growth hemlock forest

Sign up for regular reports and action tools here: WildernessCommittee.org/Ontario

Visit WildernessCommittee.org/ConservationHotspots to find your local MPP to take action.

WildernessCommittee.org • 1-800-661-WILD (9453)

'LL PROTECT KEY **ARIO WILDERNESS!**



Wilderness Committee 46 E. 6th Avenue, Vancouver, BC V5T 1J4

click

WildernessCommittee. org/Donate

call

604-683-8220 in the Lower Mainland, BC 1-800-661-9453 toll-free

elsewhere in Canada

Enclosed is: ☐\$35 Fed. reg. charity #11929-3009-RR0001 □\$60

□\$150 □ Other \$

CITY

PHONE

NAME

ADDRESS

Yes, send me updates via email.

Your donation supports key wilderness and wildlife protection campaigns in Ontario

PROVINCE POSTAL CODE

People-powered wilderness preservation for a wild future