

WELCOME TO THE CITY OF HAMILTON

PLANNING COMMITTEE

September 8, 2020

PED20140 — (UHOPA-20-005 / ZAC-20-010)

Applications for Amendments to the Urban Hamilton Official Plan and Zoning By-law 3692-92 (Stoney Creek) for Lands Located at 325 Highway No. 8, Stoney Creek

Presented by: Tim Vrooman



DARROW DR 26 24 22 20 18 **C6** 16 14 13 12 351 RM3 10 12 319 303 RM4-6 GC-13 C6 -**P1** 320 12 R5 14 12 Site Location **Location Map** Hamilton PLANNING AND ECONOMIC DEVELOPMENT DEPARTMENT File Name/Number: Date: ZAC-20-010 February 13, 2020 Scale: Planner/Technician: Appendix "A" N.T.S TV/VS **Subject Property** 325 Highway No. 8, Stoney Creek Lands Zoned Multiple Residential "RM4-8" Zone, Modified Key Map - Ward 10

PED20140 Appendix A



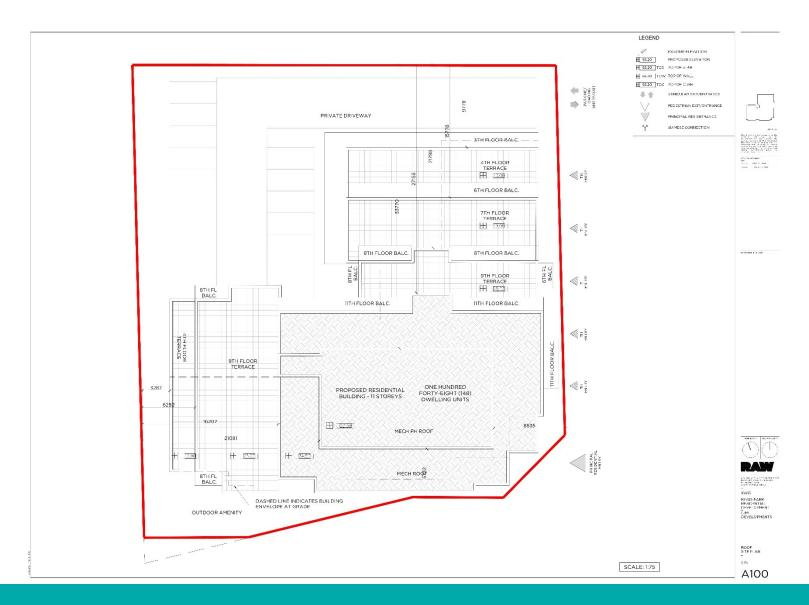


SUBJECT PROPERTY



325 Highway No. 8, Stoney Creek













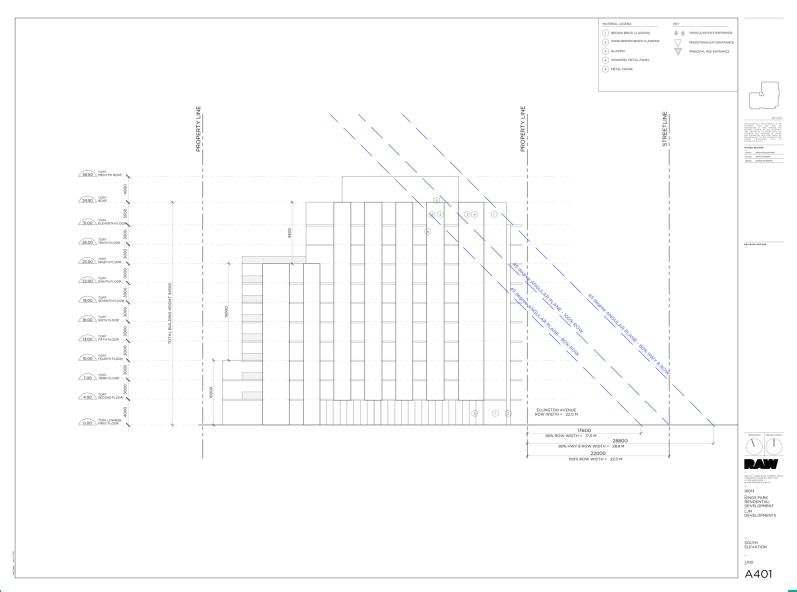




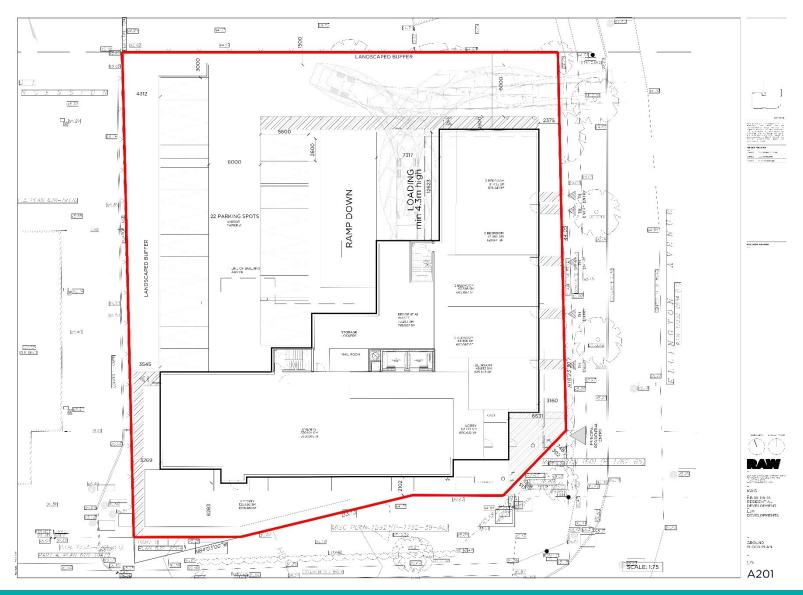
















Subject site from southeast





Subject site from southwest





Subject site from east





Subject site from northeast





St. Francis Xavier Church across Highway No. 8 to the south





St. Francis Xavier Parish Office and Church across Hwy 8 to the south





Cenotaph Park across Highway No. 8 to the south






King Street Parkette across Hwy 8 and King St. to the southeast






View along Highway No. 8 to the west






Interface with multiple dwelling on Hwy. 8 at west side yard of site






View along Highway No. 8 to the east






Interface with nursing home across Ellington Avenue to the east






Interface with townhouse dwellings on Ellington Ave. at north rear yard of site





Neighbourhood to the north along Ellington Avenue






Neighbourhood to the north along Ellington Avenue



DARROW DR 26 24 22 20 18 **C6** 16 14 13 12 351 RM3 10 12 319 303 RM4-6 GC-13 C6 -**P1** 320 12 R5 14 12 Site Location **Location Map** Hamilton PLANNING AND ECONOMIC DEVELOPMENT DEPARTMENT File Name/Number: Date: ZAC-20-010 February 13, 2020 Scale: Planner/Technician: Appendix "A" N.T.S TV/VS **Subject Property** 325 Highway No. 8, Stoney Creek Lands Zoned Multiple Residential "RM4-8" Zone, Modified Key Map - Ward 10

PED20140 Appendix A





THANK YOU FOR ATTENDING

THE CITY OF HAMILTON PLANNING COMMITTEE