

NOTE

Property line, buildings, drive access and street setbacks are all shown as approximate. A detailed site survey must be provided prior to finalizing all conditions. Dimensions used are all based on reference plans and are not intended as legally binding. Architect is not responsible for any changes that may occur due to verification of zoning, boundary conditions, OP, or other regulations. The enclosed drawing or tredit, Mississauga, ON, LoS 382 is for reference and information purposes only.

235 Main St. West at Queen St. South Hamilton, Ontario



Site Concept

Property line, buildings, drive access and street setbacks are all shown as approximate. A detailed site survey must be provided prior to finalizing all conditions. Dimensions used are all based on reference plans and are not intended as legally binding. Architect is not responsible for any changes that may occur due to verification of zoning, boundary HAEL SPAZIANI ARCHITECT INC. conditions, OP, or other regulations. The enclosed drawing auga, ON, L5G 3B2 is for reference and information purposes only.

235 Main St. West at Queen St. Hamilton, Ontario



**Concept Elevations** 

legally binding. Architect is not responsible for any changes that may occur due to verification of zoning, boundary CHAEL SPAZIANI ARCHITECT INC.
6 Helene Street North, Suite 100
Conditions, OP, or other regulations. The enclosed drawing
Credit, Mississauga, ON, L5G 382 is for reference and information purposes only.
905 891 0691

r 905 891 0514

are all based on reference plans and are not intended as



## North Elevation - Main St. West

Property line, buildings, drive access and street setbacks are all shown as approximate. A detailed site survey must be provided prior to finalizing all conditions. Dimensions used are all based on reference plans and are not intended as legally binding. Architect is not responsible for any changes that may occur due to verification of zoning, boundary ### ACCORD TO A CONTINUE OF THE PROPERTY OF TH

235 Main St. West at Queen St. Hamilton, Ontario



**Concept Elevations** 



## East Elevation- Queen St. South

Property line, buildings, drive access and street setbacks are all shown as approximate. A detailed site survey must be provided prior to finalizing all conditions. Dimensions used are all based on reference plans and are not intended as legally binding. Architect is not responsible for any changes that may occur due to verification of zoning, boundary AICHAEL SPAZIANI ARCHITECT INC.
6 Helene Street North, Suite 100
conditions, OP, or other regulations. The enclosed drawing ort credit, Missiasuaya, ON, L5G 382 is for reference and information purposes only.

7 905 891 0691 F 905 891 0514

235 Main St. West at Queen St. Hamilton, Ontario



**Concept Elevations** 

Page 6 of 22



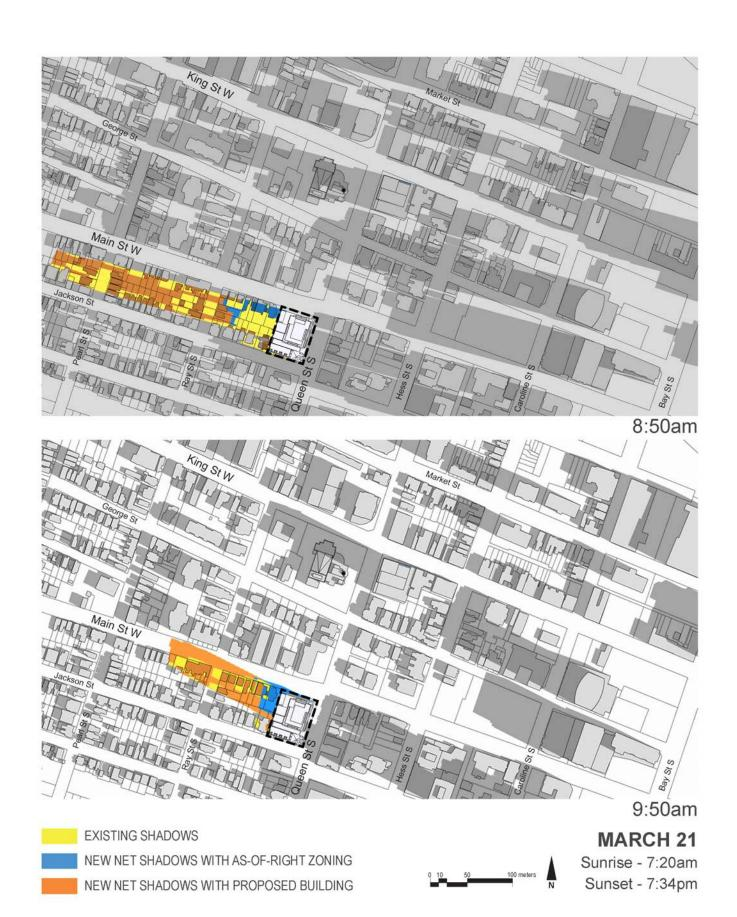
## South Elevation - Jackson St. West

Property line, buildings, drive access and street setbacks are all shown as approximate. A detailed site survey must be provided prior to finalizing all conditions. Dimensions used are all based on reference plans and are not intended as legally binding. Architect is not responsible for any changes that may occur due to verification of zoning, boundary ### ACCORD TO A CONTINUE OF THE PROPERTY OF TH

235 Main St. West at Queen St. South Hamilton, Ontario



**Concept Townhouse** Elevation

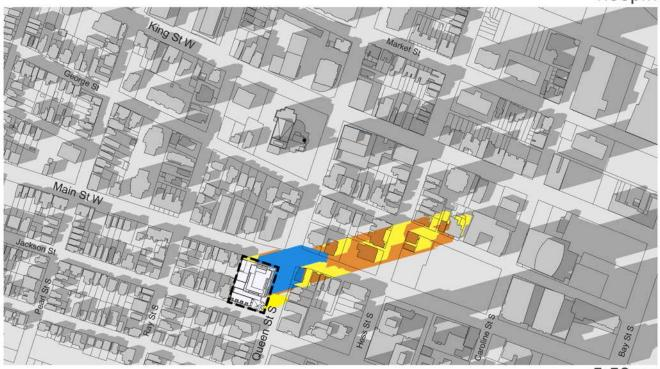










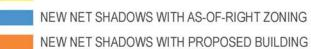


MARCH 21

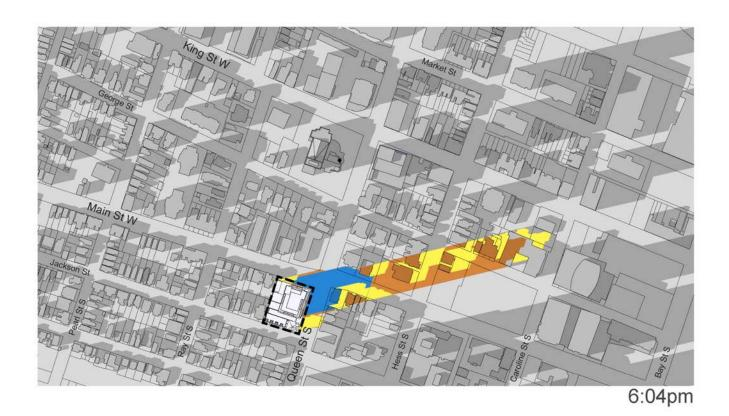
Sunrise - 7:20am

Sunset - 7:34pm


EXISTING SHADOWS



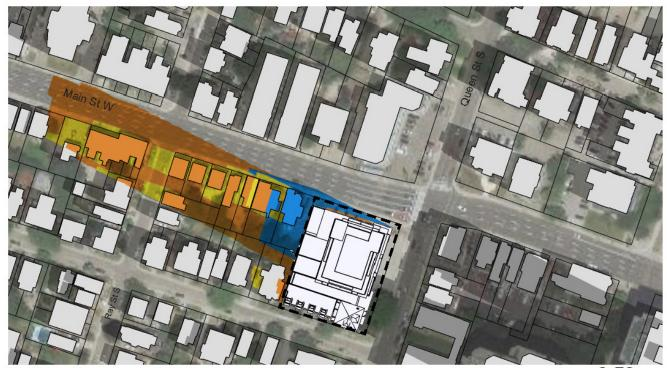








MARCH 21 Sunrise - 7:20am Sunset - 7:34pm



9:50am



10:50am

EXISTING SHADOWS

NEW NET SHADOWS WITH AS-OF-RIGHT ZONING

NEW NET SHADOWS WITH PROPOSED BUILDING

0 10 50 100 meters N

MARCH 21

Sunrise - 7:20am Sunset - 7:34pm



11:50am



MARCH 21

Sunrise - 7:20am

Sunset - 7:34pm

**EXISTING SHADOWS** 



NEW NET SHADOWS WITH PROPOSED BUILDING



1:50pm



EXISTING SHADOWS

NEW NET SHADOWS WITH AS-OF-RIGHT ZONING

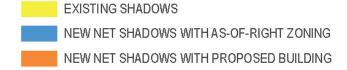
NEW NET SHADOWS WITH PROPOSED BUILDING

10 50 100 meters

MARCH 21

Sunrise - 7:20am Sunset - 7:34pm







MARCH 21 Sunrise - 7:20am Sunset - 7:34pm





EXISTING SHADOWS

NEW NET SHADOWS WITH AS-OF-RIGHT ZONING

NEW NET SHADOWS WITH PROPOSED BUILDING

SEPTEMBER 21
Sunrise - 7:06am
Sunset - 7:18pm









