

WELCOME TO THE CITY OF HAMILTON

PLANNING COMMITTEE

February 16, 2021

PED21037 — (UHOPA-19-008 & ZAC-19-029)

Appealed Urban Hamilton Official Plan Amendment and Zoning By-law Amendment Applications for Lands located at

73,77,83,89 Stone Church Road West and 1029 West 5th Street, Hamilton

Presented by: James Van Rooi



C/S-1739 **RT-20 C7** 998 C 72 STONE CHURCH RD W C 49 g **I1** 47 1030 1030 1030 1030 1030 1030 AART-20 19 16 11 1042 **P5** C RT-10 P5 1050 27 23 15 5 Site Location **Location Map** Hamilton PLANNING AND ECONOMIC DEVELOPMENT DEPARTMENT File Name/Number: Date: ZAC-19-029 & UHOPA-19-008 May 28, 2019 Planner/Technician: Scale: N.T.S. Appendix "A" JV/AL Subject Property 73, 77, 83 & 89 Stone Church Road West and 1029 West 5th Street Change in Zoning from the "C" (Urban Protected Residential, Etc.) District, "AA" (Agricultural) District, and "DE-2/S-1700" (Multiple Dwelling) District, Modified to a "DE-2/S-XXXX" (Multiple Dwelling) District, Modified N.T.S. Key Map - Ward 8

PED21037 Appendix A



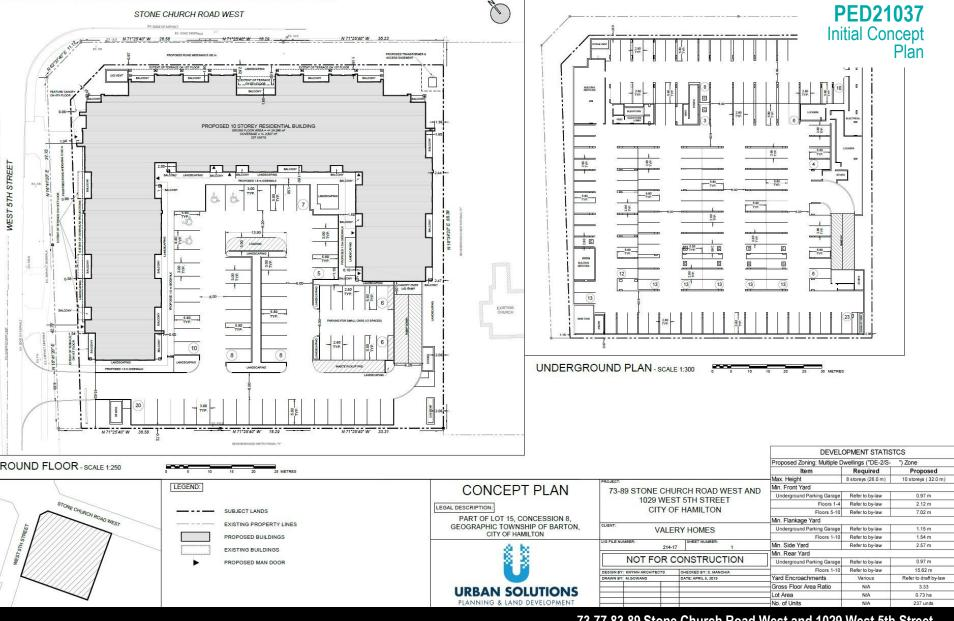


SUBJECT PROPERTY



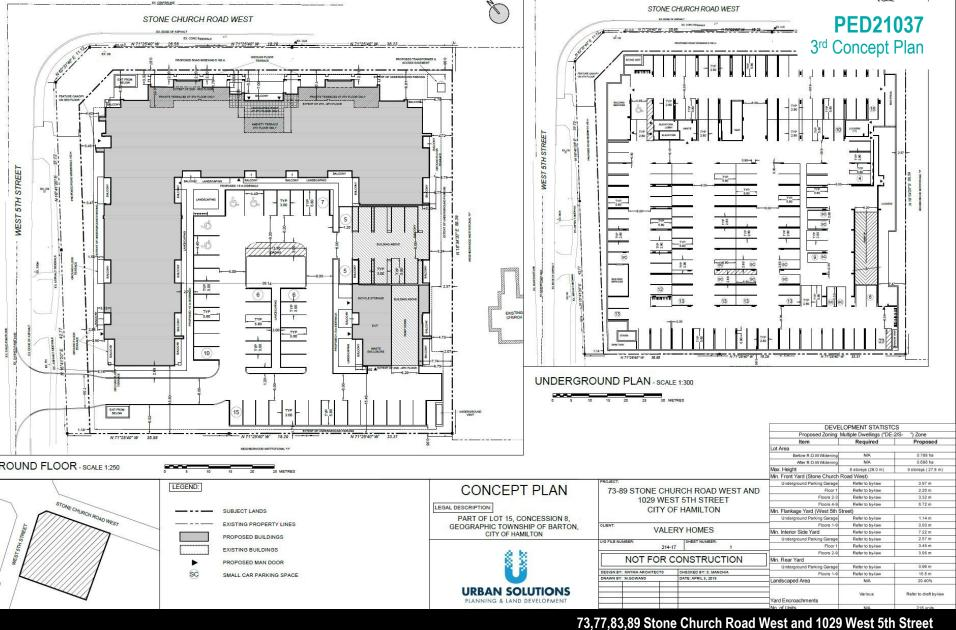
73,77,83,89 Stone Church Road West and 1029 West 5th Street





73,77,83,89 Stone Church Road West and 1029 West 5th Street





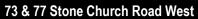




89 Stone Church Road West (looking south east)
















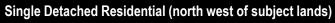




72 Stone Church Road West (looking north)

































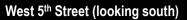





Stone Church Road West (looking west)
















THANK YOU FOR ATTENDING

THE CITY OF HAMILTON PLANNING COMMITTEE