## Mountain Drive Park Master Plan - Park Concept

# **Item 7.2**







Potential Park Connection

••• Escarpment Connection

### Views


- NEC Boundary
- --- Utility Easement




19 Meditation / Gathering Circle



20 Pollinator Garden



21 Escarpment Connection



Fencing Seating

Lighting

Trash

Receptacles Water Bottle Filling Stations

Trail Widening





1 Senior & Junior Play



2 Swing Set (4 Swings)



3 Zip Track Rider



4 Natural Play - Climber



5 Natural Play - Stilts



6 Shade Pavilion



7 Spray Pad




8 Spray Pad Stream



9 Metal Umbrellas & Seating




10 Washroom Building with Mural



11 Park Node



12 Interpretive Signage



13 Open Lawn with Berms



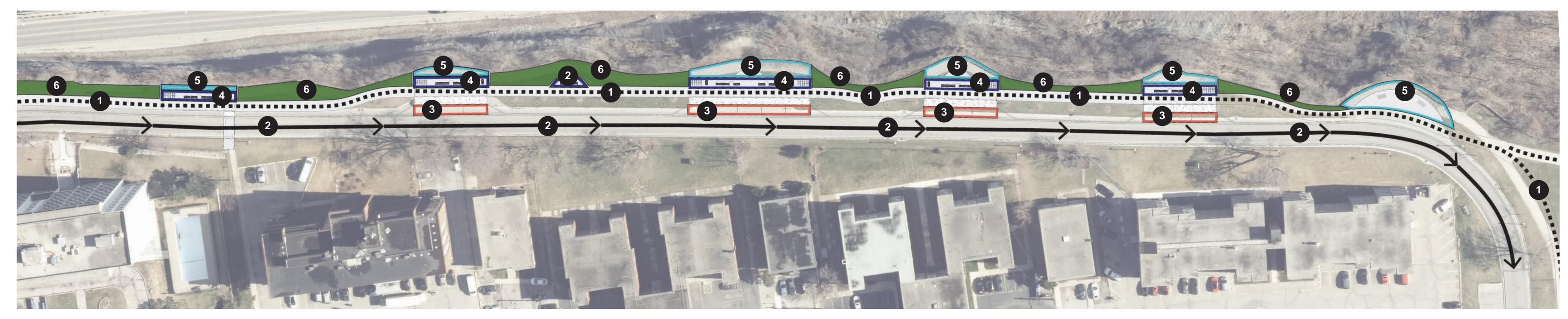
15 Expanded Parking Area




18 Fitness Station - Cargo Net



23 Trail Improvements

























2 One Way Vehicular Route

4 Furnishing Zone

3 Lay-by Parking

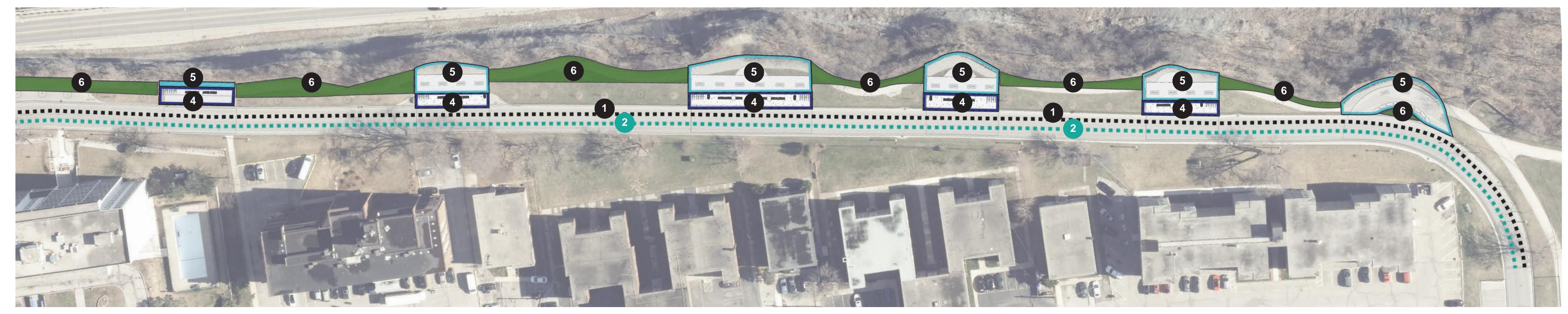
5 Viewing Area

7 Open Lawn

Existing Streetscape Conditions

Streetscape Concept A - Perspective

June 30, 2021


















Multi-Use Trail - Pedestrian





2 Multi-Use Trail - Cycling

4 Furnishing Zone

5 Viewing Area

7 Open Lawn

Existing Streetscape Conditions

June 30, 2021

#### **Mountain Drive Park Master Plan - Park Concept**

#### Description of Page 1:

Aerial view of Mountain Drive Park with an overlay of coloured shapes that represent proposed facilities, along with their general size, location and the relationships between the proposed facilities. The coloured shapes are numbered and each number corresponds to an image of the proposed facility at the bottom of the page. Example of proposed facilities include: trail upgrades, senior and junior play structures, a sun shelter, a washroom building, a spray pad, pollinator garden, etc.

#### Description of Page 2:

Option A for Mountain Park Avenue. Aerial view of Mountain Park Avenue between Upper Sherman Street and Concession Street. Shows the proposed conversion of the Mountain Park Avenue from a two-way street to a one-way street, eastbound. The conversion includes the re-establishment of the lay-by parking, trail improvements, including widening former trail pinch points and improved seating areas at designated look-outs.

#### Description of Page 3:

Option B for Mountain Park Avenue. Aerial view of Mountain Park Avenue between Upper Sherman Street and Concession Street. Shows the proposed conversion of the Mountain Park Avenue from a two-way street to a fully pedestrianized street. The conversion would include parking at the west and east ends of Mountain Park Avenue at the Upper Sherman Street and Concession Street entries. The remaining section of Mountain Park Avenue would be closed off from vehicular access and the existing road would be retained and used as a multiuse trail for cyclists and pedestrians. This option also includes improvement of designated look-out areas with wider concrete plaza areas, seating, and picnic tables.