

WELCOME TO THE CITY OF HAMILTON PLANNING COMMITTEE

October 19, 2021

Presented by: Rino Dal Bello

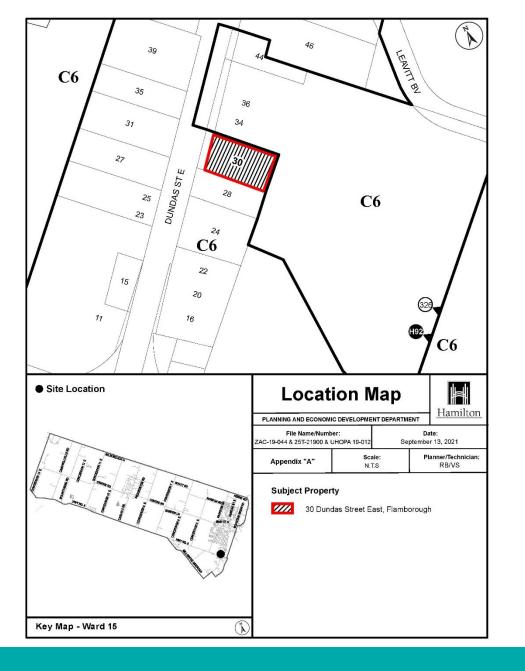
PLANNING & ECONOMIC DEVELOPMENT DEPARTMENT

PED21199 – (ZAC-19-044 & UHOPA-19-012 & 25T-2019005)

Appeal of Urban Hamilton Official Plan Amendment Application UHOPA-19-012, Zoning By-law Amendment Application ZAC-19-044 and Draft Plan of Subdivision 25T-2019005 for Lands Located at 522 Highway 6, 50 Horseshoe Crescent, 30 Dundas Street East, 36 Dundas Street East and 46 Dundas Street East , Flamborough

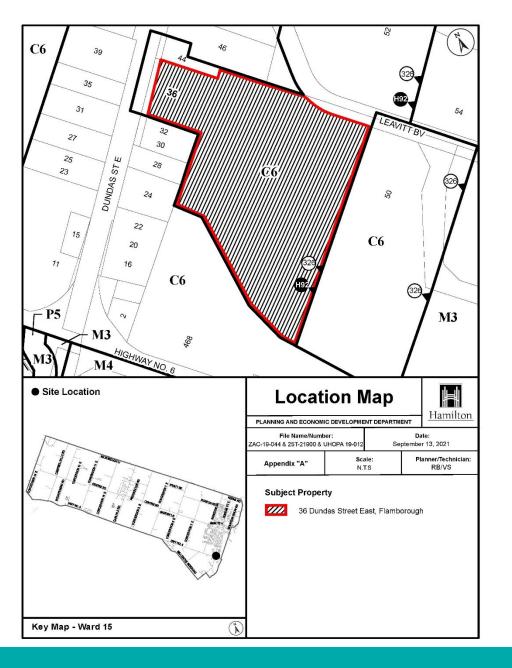
Presented by: Rino Dal Bello





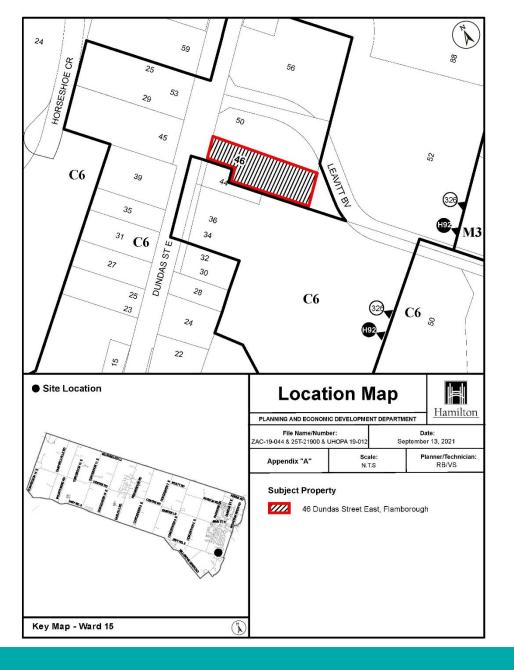






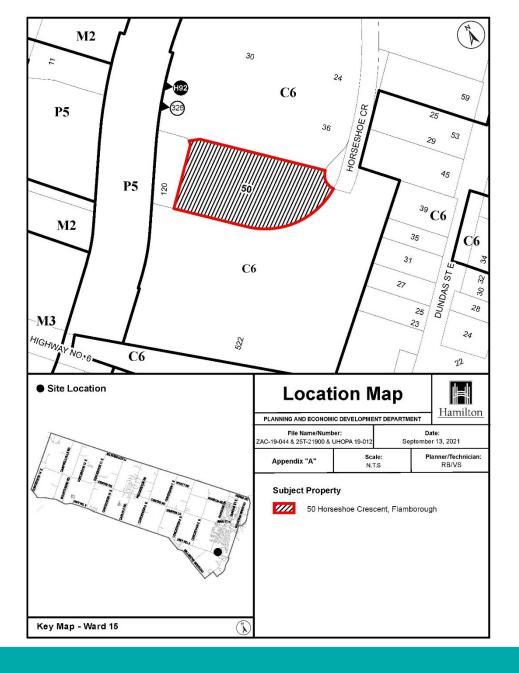
PED21199 Appendix A





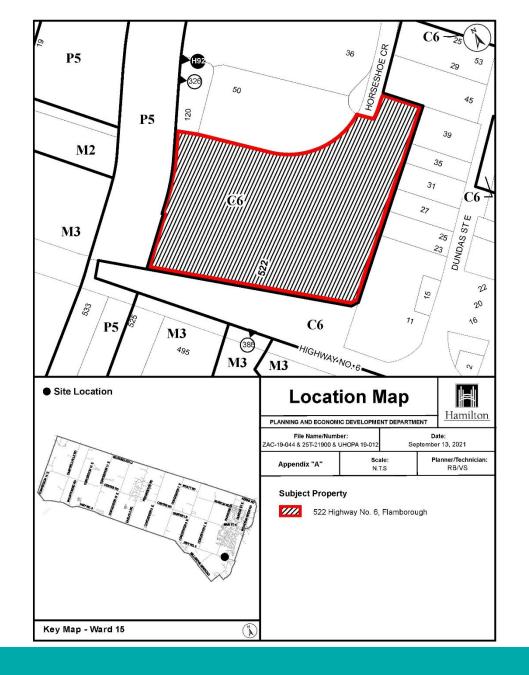
PED21199 Appendix A





PED21199 Appendix A







PLANNING & ECONOMIC DEVELOPMENT DEPARTMENT

Hamilton

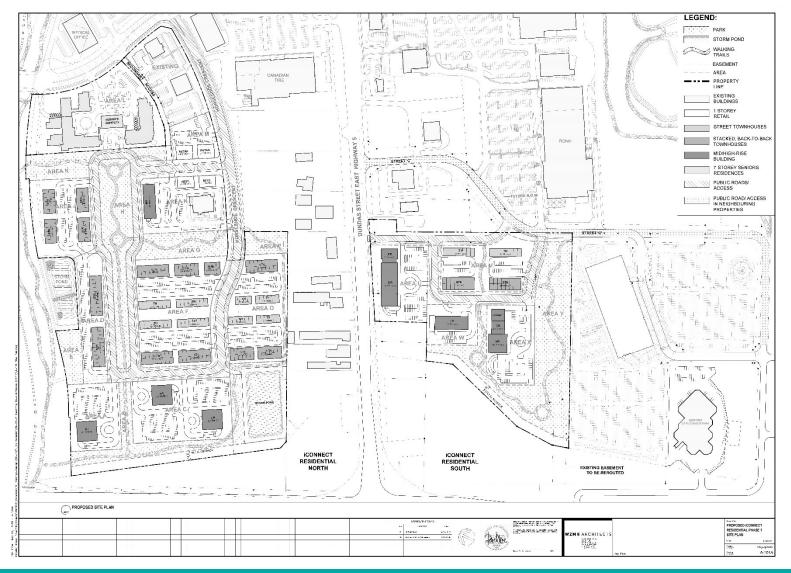


SUBJECT PROPERTY

522 Highway 6, 50 Horseshoe Crescent, 30 Dundas Street East, 36 Dundas Street East and 46 Dundas Street East , Flamborough




PED21199 Appendix B





PLANNING & ECONOMIC DEVELOPMENT DEPARTMENT

PED21199 Appendix B





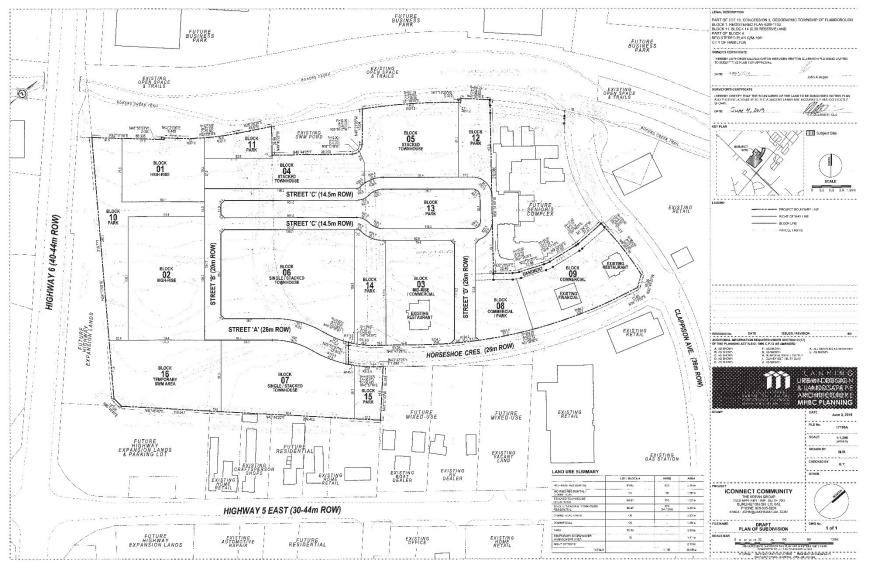
PLANNING & ECONOMIC DEVELOPMENT DEPARTMENT

PED21199 Appendix C





PED21199 Appendix D





PLANNING & ECONOMIC DEVELOPMENT DEPARTMENT



Looking towards South Lands from Hwy #5





Looking towards South lands that Front Hwy #5





South Lands from Hwy #5





Future Road "Street C" from Hwy #5





South Lands from Hwy #5, L3Harris in the background





North lands fronting onto Hwy #5





North lands fronting Hwy #5





Interior of North lands from Hwy #5

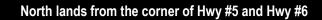




Interior of North lands from Hwy #5







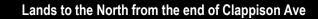


PED21199 Photo 11



North lands at the corner of Hwy #5 and Hwy #6







~ ~

PED21199 Photo 13



North lands, Future Seniors Complex





North lands at the end of the Horseshoe Cressent





Lands to the north viewing from Horseshoe Cresent





View looking north from Horseshoe Cres of future open space block





North lands, looking at approximate location of future open space block





North lands, looking toward the most northern section of the site



PED21199 Photo 19



North Lands looking North South of the site



PED21199 Photo 20



North lands looking towards future multiple dwelling building up to 20 storeys, Hwy # 6 in the background








North lands looking at future multiple dwelling building up to 20 storeys, Hwy # 6 in the background





THANK YOU FOR ATTENDING

THE CITY OF HAMILTON PLANNING COMMITTEE

PLANNING & ECONOMIC DEVELOPMENT DEPARTMENT