

WELCOME TO THE CITY OF HAMILTON

PLANNING COMMITTEE

October 19, 2021

PED21197 - (ZAC-19-002 & UHOPA-19-002)

Applications to Amend the Urban Hamilton Official Plan and Hamilton Zoning By-law No. 05-200 for Lands Located at 1173 & 1203 Old Golf Links Road, Ancaster

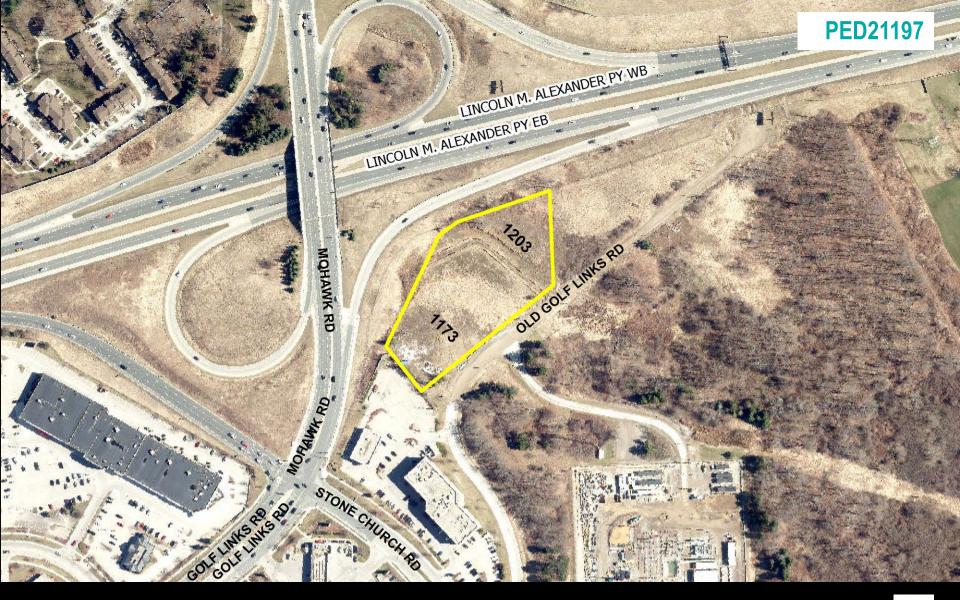
Presented by: Melanie Schneider



LINCOLN M. ALEXANDER PY. WB P-242 A-286 MOHAWK RD P-242 P-242 **C5 C5** Site Location **Location Map** Hamilton PLANNING AND ECONOMIC DEVELOPMENT DEPARTMENT File Name/Number: ZAC-19-002 & UHOPA-19-002 September 22, 2021 Scale: Planner/Technician: Appendix "A" N.T.S Subject Property 1173 & 1203 Old Golf Links Road Change in zoning from the Mixed Use Medium Density (C5, 329, H86) Zone to Conservation / Hazard Lands (P5) Zone //// *** Lands to remain in Mixed Used Medium Density (C5, 329, H86) Zone Key Map - Ward 12





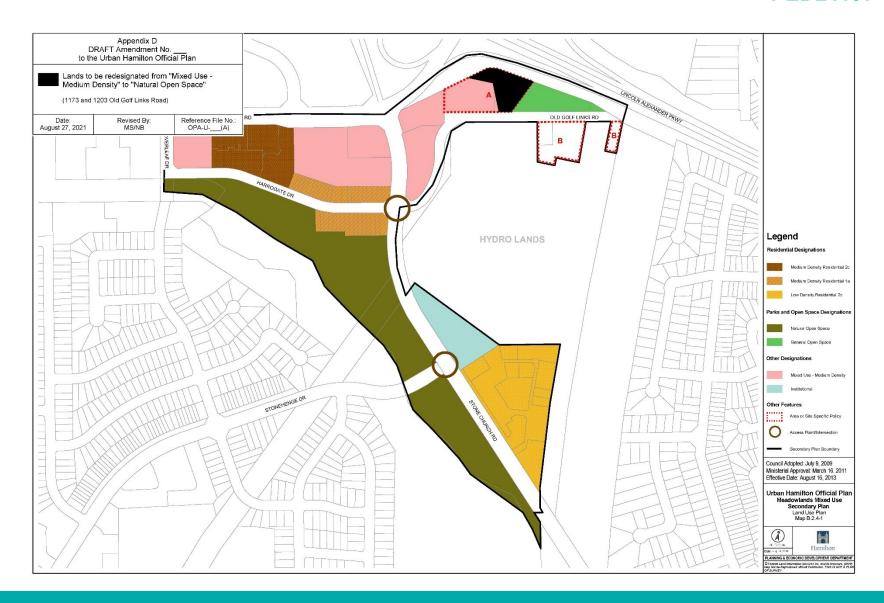


SUBJECT PROPERTY

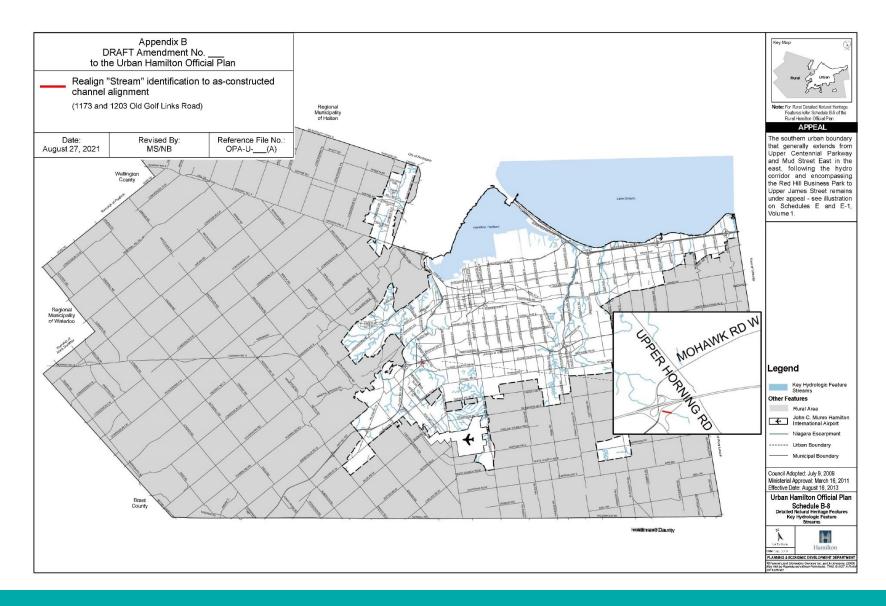


1173 & 1203 Old Golf Links Road, Ancaster





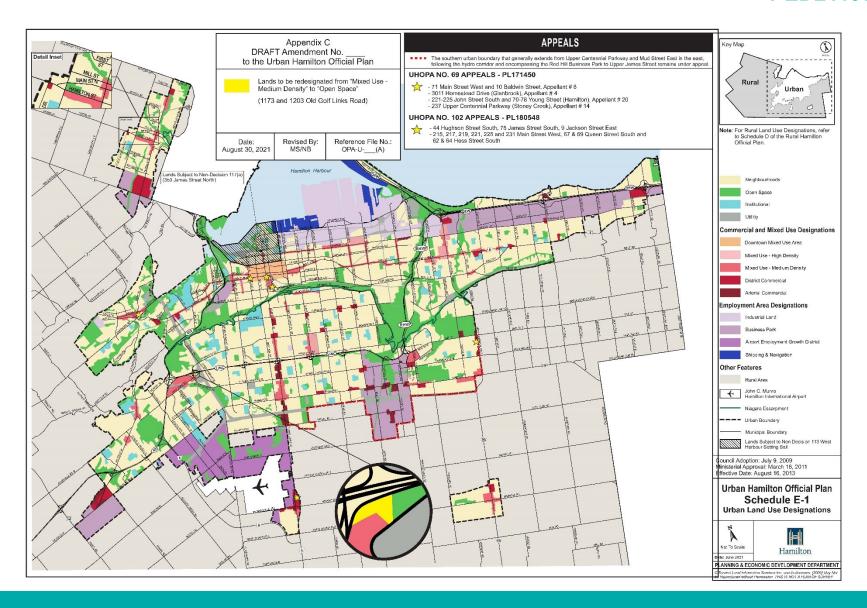









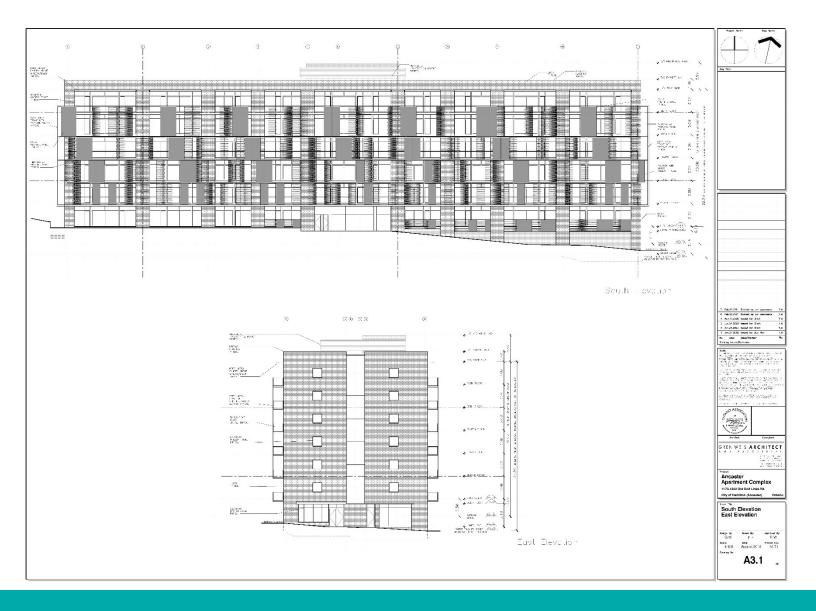




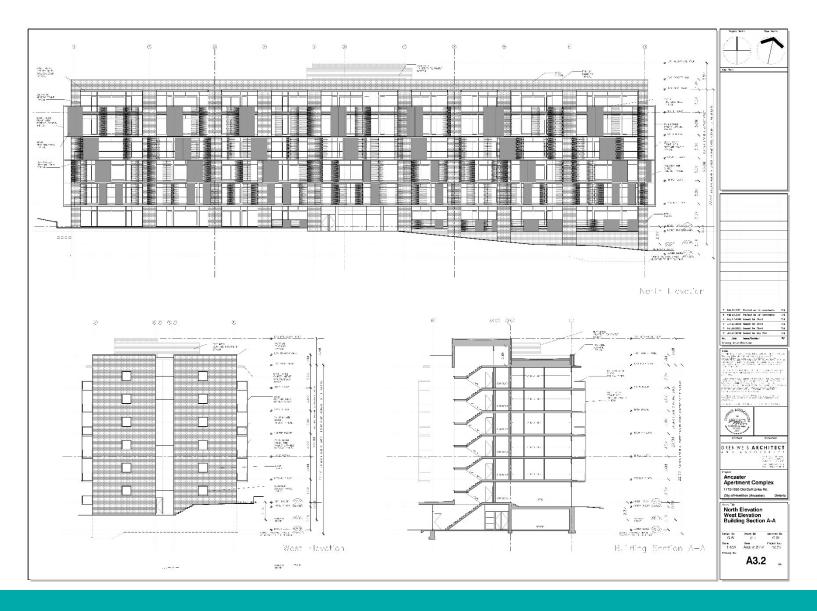



































Subject lands from the north

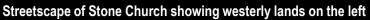




Streetscape of Stone Church

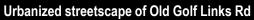
















Commercial uses to the west








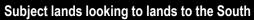























THANK YOU FOR ATTENDING

THE CITY OF HAMILTON PLANNING COMMITTEE