

WELCOME TO THE CITY OF HAMILTON PLANNING COMMITTEE

February 15, 2022

Presented by: Mark Kehler

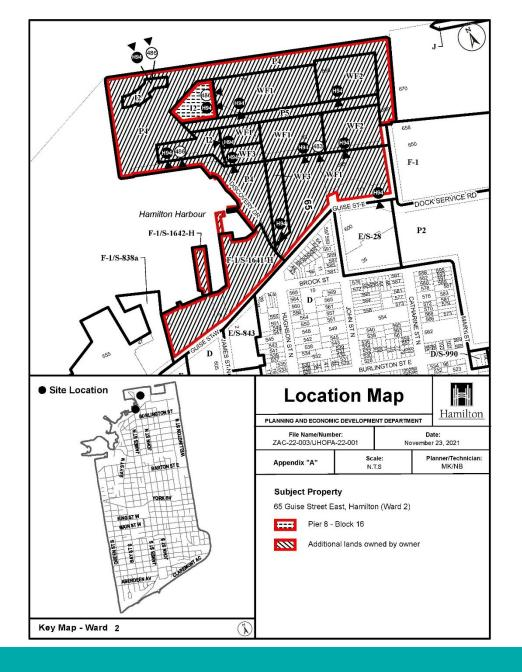
PLANNING & ECONOMIC DEVELOPMENT DEPARTMENT

PED22031- (ZAC-22-003 / UHOPA-22-001)

Applications for an Official Plan Amendment and Zoning By-law Amendment for Lands Located at 65 Guise Street East , Hamilton

Presented by: Mark Kehler







📕 Hamilton

PLANNING & ECONOMIC DEVELOPMENT DEPARTMENT



SUBJECT PROPERTY

65 G

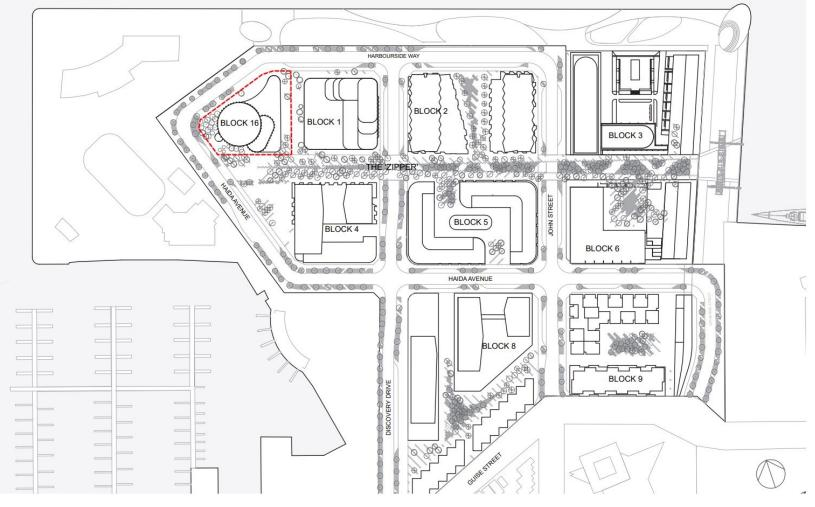
65 Guise Street East, Hamilton



Step	Description	Target Date for Completion
Pier 8 Block 16 Urban Design Guidelines Decision	Pier 8 Block 16 Urban Design Guidelines approved by Council.	August 13, 2021 (complete)
Official Plan Amendment / Zoning By-law Amendment Application	Submission of the Official Plan Amendment / Zoning By-law Amendment and required studies based on the design direction of the Pier 8 Block 16 Urban Design Guidelines.	November 9, 2021 (complete)
Statutory Public Meeting on Official Plan Amendment / Zoning By-law Amendment	Hold the statutory Public Meeting to present the proposed application and receive public input on the Official Plan Amendment / Zoning By-law Amendment.	February 15, 2022
Development of Design Options	The Applicant will engage multiple design professionals to develop three tower designs that address innovation in three areas: sustainability, quality of life and design excellence.	February 2022
Public Information Centre (PIC)	A Public Information Centre (PIC) will be held to present the three tower designs and collect feedback from the public.	March 2022
Special Design Review Panel	A special Design Review Panel will review the feedback received at the PIC and provide comments and feedback on the three tower design options to staff.	March 2022
Official Plan Amendment / Zoning By-law Amendment Decision	Staff with bring forward a recommendation report to Planning Committee on the Official Plan Amendment / Zoning By-law Amendment and preferred tower design option.	September 2022

PED22031 Implementation Process



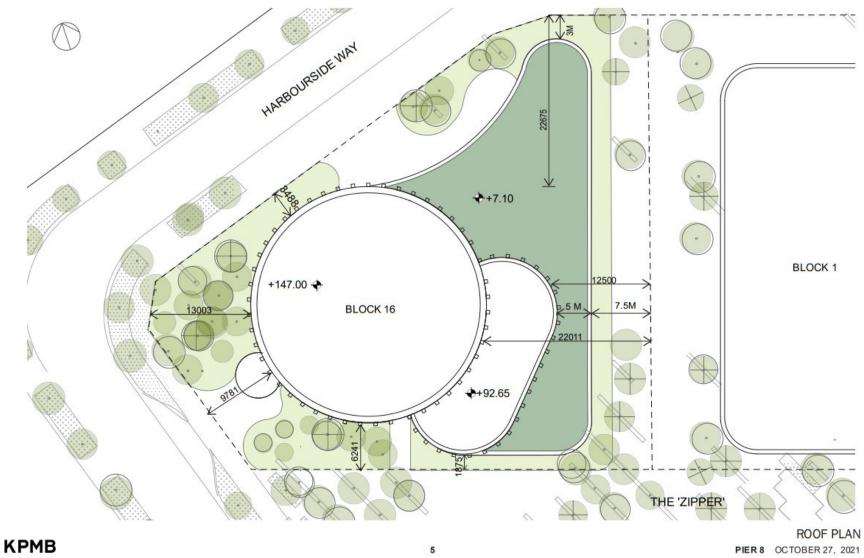


KPMB


PIER 8 SITE PLAN PIER 8 OCTOBER 27, 2021



4








KPMB

EAST ELEVATION PIER 8 OCTOBER 27, 2021



6



PIER 8 OCTOBER 27, 2021



7



Pier 8 lands as viewed from the intersection of Guise Street East and Discovery Drive looking north





View of Subject Lands





View of adjacent lands to the northwest





View of adjacent lands to the west





View of adjacent lands to the southwest







View of adjacent lands to the southeast








View of adjacent lands to the east





THANK YOU FOR ATTENDING

THE CITY OF HAMILTON PLANNING COMMITTEE

PLANNING & ECONOMIC DEVELOPMENT DEPARTMENT