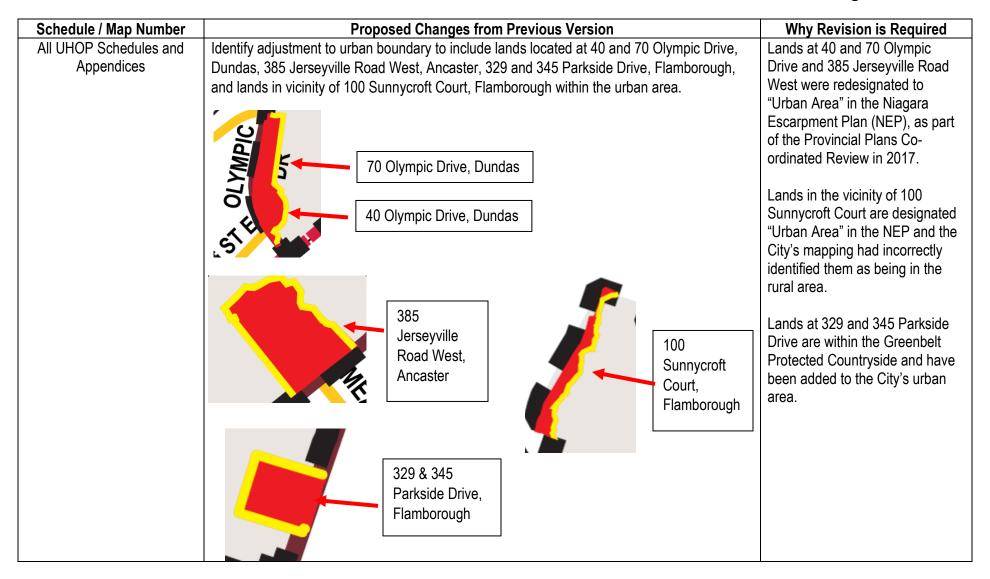
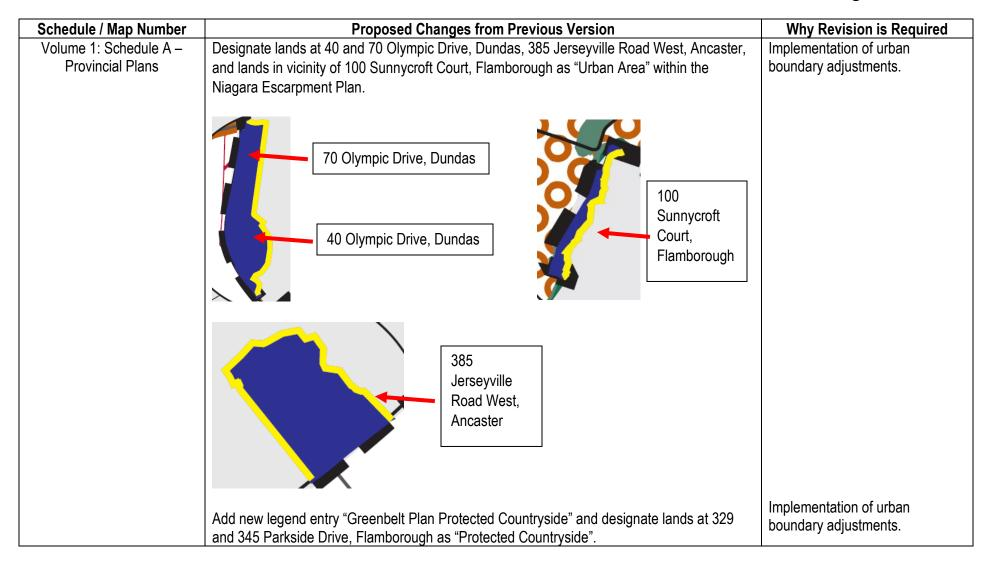
Revisions to Proposed Amendments to Urban Hamilton Official Plan Schedules, Appendices & Maps – Municipal Comprehensive Review

Schedule / Map Number	Proposed Changes from Previous Version	Why Revision is Required
Schedule / Map NumberVolume 1: Schedule A –Provincial Plans; Schedule C– Functional RoadClassification; Schedule E –Urban Structure; Schedule E-1 – Urban Land UseDesignations; Schedule F –Airport Influence Area;Schedule G – Local HousingMarket Zones; Appendix B –Major TransportationFacilities and Routes;Appendix D – NoiseExposure Forecast Contours;Appendix E – ContaminatedSites; Appendix G –Boundaries MapVolume 3:Map 1 – Area SpecificPolicies Key Map; Map 2 –Site Specific Key Map	Update schedules and appendices to correct the Municipal Boundary by identifying lands located at 340 Mountain Brow Road, 2000 Waterdown Road, a portion of 342, 344, and 348 Mountain Brow Road, and a large municipal road allowance (all in Flamborough) as being within the City of Hamilton in the Rural Area.	Proposed MCR Amendment referenced the correction on Volume 1: Schedule A – Provincial Plans only. However, the update applies to additional schedules, maps and appendices.

Appendix "D1" to Report PED21067(b) Page 2 of 19



Appendix "D1" to Report PED21067(b) Page 3 of 19



Appendix "D1" to Report PED21067(b) Page 4 of 19

Schedule / Map Number	Proposed Changes from Previous Version	Why Revision is Required
	329 & 345 Parkside Drive, Flamborough	
Volume 1: Schedule B – Natural Heritage System	Identify lands at 40 Olympic Drive, Dundas and lands in vicinity of 100 Sunnycroft Court, Flamborough as "Core Area". 40 Olympic Drive, Dundas 40 Olympic Drive, Dundas	Implementation of urban boundary adjustments.
	Identify lands at 70 Olympic Drive, Dundas and 385 Jerseyville Road West, Ancaster as "Core Area" and "Parks and General Open Space".	Implementation of urban boundary adjustments.

Appendix "D1" to Report PED21067(b) Page 5 of 19

Schedule / Map Number	Proposed Changes from Previous Version	Why Revision is Required
	40 Olympic Drive, Dundas 40 Olympic	
Volume 1: Schedule B-1 – Detailed Natural Heritage Features Life Science ANSI	Identify lands at 40 and 70 Olympic Drive, Dundas, 385 Jerseyville Road West, Ancaster and lands in vicinity of 100 Sunnycroft Court, Flamborough as "Key Natural Heritage Feature Life Science ANS!". 70 Olympic Drive, Dundas 40 Olympic Drive, Dundas	Implementation of urban boundary adjustments.

Appendix "D1" to Report PED21067(b) Page 6 of 19

Schedule / Map Number	Proposed Changes from Previous Version	Why Revision is Required
	385 Jerseyville Road West, Ancaster	
Volume 1: Schedule B-2 – Detailed Natural Heritage Features Significant Woodlands	Identify lands at 40 and 70 Olympic Drive, Dundas, 385 Jerseyville Road West, Ancaster and lands in vicinity of 100 Sunnycroft Court, Flamborough as "Key Natural Heritage Feature Significant Woodlands". 70 Olympic Drive, Dundas 40 Olympic Drive, Dundas 100 Sunnycroft Court, Flamborough 100 Sunnycroft Court, Flamborough	Implementation of urban boundary adjustments.

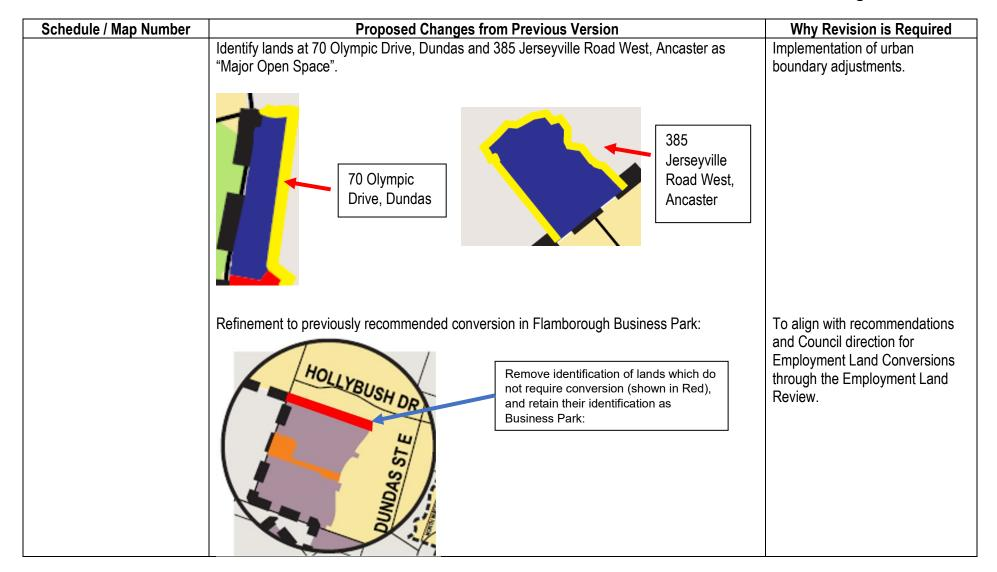
Appendix "D1" to Report PED21067(b) Page 7 of 19

Schedule / Map Number	Proposed Changes from Previous Version	Why Revision is Required
Volume 1: Schedule B-4 – Detailed Natural Heritage Features Key Natural Heritage Features and Key Hydrologic Feature Wetlands	Identify lands at 40 and 70 Olympic Drive, Dundas as "Key Natural Heritage Feature and Key Hydrologic Features Wetlands". 70 Olympic Drive, Dundas 40 Olympic Drive, Dundas	Implementation of urban boundary adjustments.
Volume 1: Schedule B-6 – Detailed Natural Heritage Features Local Natural Area Environmentally Significant Areas	Identify lands at 40 and 70 Olympic Drive, Dundas, 385 Jerseyville Road West, Ancaster and lands in vicinity of 100 Sunnycroft Court, Flamborough as "Key Natural Heritage Feature Local Natural Area Environmentally Significant Area". 70 Olympic Drive, Dundas 40 Olympic Drive, Dundas 100 Sunnycroft Court, Flamborough	Implementation of urban boundary adjustments.

Appendix "D1" to Report PED21067(b) Page 8 of 19

Schedule / Map Number	Proposed Changes from Previous Version	Why Revision is Required
	385 Jerseyville Road West, Ancaster	
Volume 1: Schedule E – Urban Structure	Identify lands at 40 Olympic Drive, Dundas, 329 and 345 Parkside Drive, Flamborough, and lands in vicinity of 100 Sunnycroft Court, Flamborough as "Neighbourhoods". 40 Olympic Drive, Dundas 329 & 345 Parkside Drive, Flamborough	Implementation of urban boundary adjustments.
	Flamborough	

Appendix "D1" to Report PED21067(b) Page 9 of 19



Appendix "D1" to Report PED21067(b) Page 10 of 19

Schedule / Map Number	Proposed Changes from Previous Version	Why Revision is Required
	Inclusion on one additional site in the Red Hill North Business Park for conversion Employment Area:	n from To align with recommendations and Council direction for Employment Land Conversions through the Employment Land Review. Review. Area yn as hurch own in apply of

Appendix "D1" to Report PED21067(b) Page 11 of 19

Schedule / Map Number	Proposed Changes from Previous Version	Why Revision is Required
	Identification of Priority Transit Corridor (shown in dashed red):	Addition of Priority Transit Corridor to align with policy updates to Chapter E with respect to Urban Corridors and Major Transit Station Areas
Volume 1: Schedule E-1 – Urban Land Use Designations	Designate lands at 329 and 345 Parkside Drive, Flamborough, and lands in vicinity of 100 Sunnycroft Court, Flamborough as "Neighbourhoods".	Implementation of urban boundary adjustments.

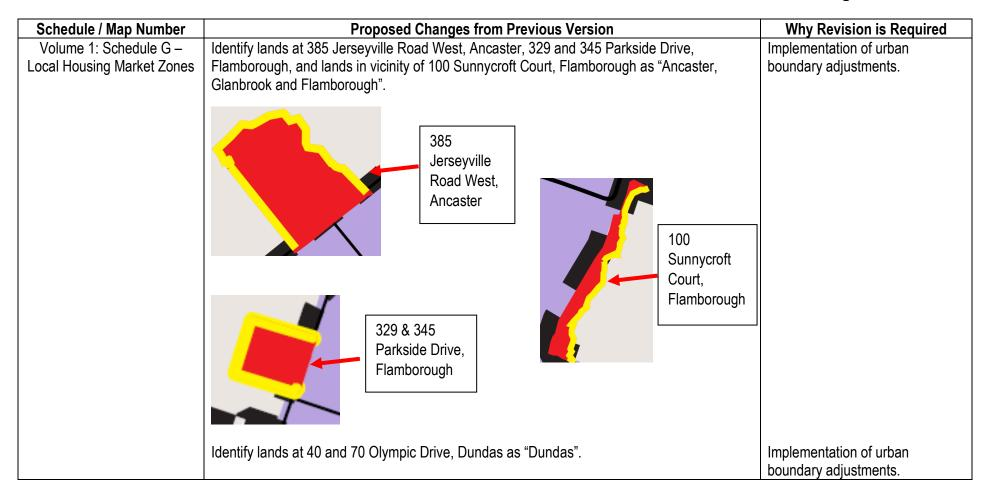
Appendix "D1" to Report PED21067(b) Page 12 of 19

Schedule / Map Number	Proposed Changes from Previous Version	Why Revision is Required
	Designate lands at 40 Olympic Drive, Dundas as "Utility". 40 Olympic Drive, Dundas	Implementation of urban boundary adjustments.
	Designate lands at 70 Olympic Drive, Dundas and 385 Jerseyville Road West, Ancaster as "Open Space".	Implementation of urban boundary adjustments.
	70 Olympic 70 Olympic 385 Drive, Dundas Image: Construction of the second	

Appendix "D1" to Report PED21067(b) Page 13 of 19

Schedule / Map Number	Proposed Changes from Previous Version	Why Revision is Required
	Refinement to previously recommended conversion in Flamborough Business Park:	To align with recommendations and Council direction for Employment Land Conversions
	Lands to remain in Business Park designation, no conversion required.	through the Employment Land Review.
	Inclusion on one additional site in the Red Hill North Business Park for conversion from Employment Area:	To align with recommendations and Council direction for Employment Land Conversions through the Employment Land Review.

Appendix "D1" to Report PED21067(b) Page 14 of 19



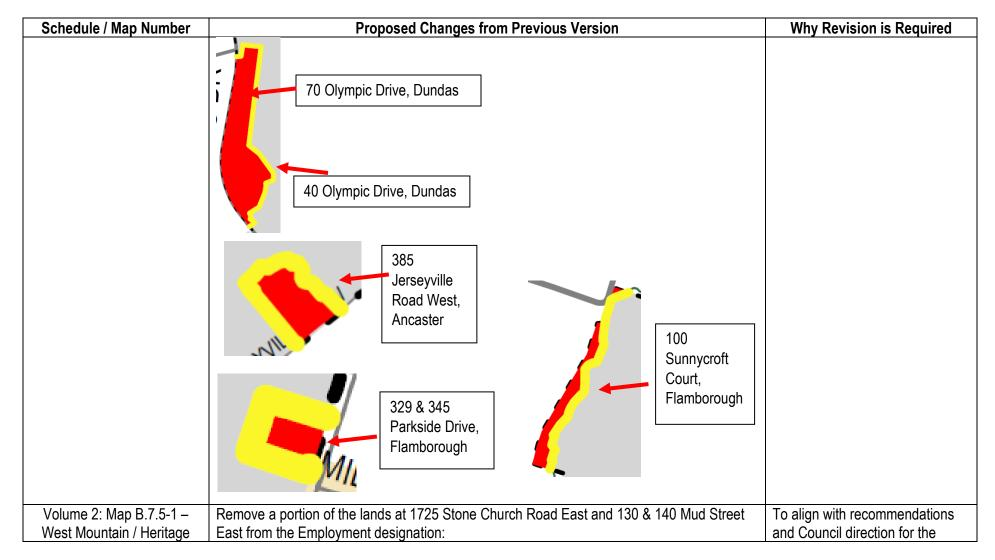
Appendix "D1" to Report PED21067(b) Page 15 of 19

Schedule / Map Number	Proposed Changes from Previous Version	Why Revision is Required
	70 Olympic Drive, Dundas	
Volume 1: Appendix A – Parks Classification	40 Olympic Drive, Dundas Identify lands at 70 Olympic Drive, Dundas and 385 Jerseyville Road West, Ancaster as City Wide Park.	Implementation of urban boundary adjustments.
	70 Olympic 385 Drive, Dundas Jerseyville Road West, Ancaster	

Appendix "D1" to Report PED21067(b) Page 16 of 19

Schedule / Map Number	Proposed Changes	from Previous Version	Why Revision is Required
Volume 1: Appendix B – Major Transportation Facilities and Routes	Replace text in the legend: Replace "Future Multi Modal Hub" with "Poter Replace "Potential Rapid Transit Line (B.L.A.S	Refinement to align legend entries with policy text.	
	Potential Rapid Transit Line (B.L.A.S.T.)	Replace "Potential Rapid Transit Line (B.L.A.S.T)" with "Potential Higher Order Transit"	
	Future Multi Modal Hub	Replace "Future Multi Modal Hub" with "Potential Multi Modal Hub"	
Volume 1: Appendix E – Contaminated Sites	Identify lands at 70 Olympic Drive, Dundas as "Former Landfill Site".		Implementation of urban boundary adjustments.
Volume 1: Appendix F-4 – Archaeological Potential	Identify lands at 40 and 70 Olympic Drive, Dundas, 385 Jerseyville Road West, Ancaster, 329 and 345 Parkside Drive, Flamborough, and lands in vicinity of 100 Sunnycroft Court, Flamborough as "Archaeological Potential".		Implementation of urban boundary adjustments.

Appendix "D1" to Report PED21067(b) Page 17 of 19



Appendix "D1" to Report PED21067(b) Page 18 of 19

Schedule / Map Number	Proposed Changes from Previous Version	Why Revision is Required
Green Secondary Plan – Land Use Plan	Remove the lands from the Employment designation on the Land Use Plan of the West Mountain / Heritage Green Secondary Plan, and remove lands from the Secondary Plan	subject lands through the Employment Land Review.
Volume 3: Map 2 – Urban Site Specific Key Map	Add new Site Specific Policy Area UHC-Y for 1725 Stone Church Road East, and 130 & 140 Mud St. East: Add new Site Specific Policy Area UHC-"Y"	To align with recommendations and Council direction for the subject lands through the Employment Land Review.

Appendix "D1" to Report PED21067(b) Page 19 of 19

Schedule / Map Number	Proposed Changes from Previous Version	Why Revision is Required
	Add new Site Specific Policy Area UFN-X for 329 – 345 Parkside Drive: Add new Site Specific Policy Area UFN-"X"	Alignment with recommendation to bring the lands into the urban boundary and to identify them with a site specific policy in the Neighbourhoods designation.