

#### WELCOME TO THE CITY OF HAMILTON

## PLANNING COMMITTEE

July 5, 2022

### PED22150 — (UHOPA-17-005 / ZAC-17-015 / 25T-201703)

Applications for Amendments to the Urban Hamilton Official Plan, Stoney Creek Zoning By-law No. 3692-92, and Hamilton Zoning By-law No. 05-200, and Draft Plan of Subdivision for Lands Located at 11, 19, 20, 21, 23, 27 and 30 Lakeside Drive and 81 Waterford Crescent, Stoney Creek.

Presented by: Tim Vrooman



#### Lake Ontario 10 12 16 R2 40 99 67 149 R3 147 WATERFORD 53 145 142 18 51 143 RM2-1 49 R5-1 140 141 20 139 138 22 45 137 136 24 Site Location Location Map 1 of 2 Hamilton PLANNING AND ECONOMIC DEVELOPMENT DEPARTMENT ZAC-17-015 & 25T-201703 & UHOPA-17-005 June 9, 2022 Planner/Technician: Appendix "A" N.T.S Subject Property 11, 19, 20, 21, 23, 27 and 30 Lakeside Drive and 81 Waterford Crescent Block 1 - Change in zoning from the Neighbourhood Development "ND" Zone to the Single Residential "R3-46" Zone, Modified Block 2 – Change in zoning from the Single Residential "R2" Zone to the Single Residential "R3-46" Zone, Modified Block 3 - Change in zoning from the Single Residential "R3-4" Zone, Modified to the Single Residential "R3-46" Zone, Modified Block 4 – Change in zoning from the Neighbourhood Development "ND" Zone to the Single Residential "R3-47" Zone, Modified Block 5 – Change in zoning from the Single Residential "R3" Zone, Modified to the Single Residential "R3-47" Zone, Modified Block 6 – Change in zoning from the Single Residential "R3-4" Zone, Modified to the Single Residential "R3-47" Zone, Modified Key Map - Ward 10

### PED22150 Appendix A

#### Lake Ontario 10 12 16 R2 40 99 67 149 R3 147 53 145 142 18 51 143 RM2-1 49 R5-1 140 141 20 139 138 22 45 137 136 24 Site Location Location Map 2 of 2 Hamilton PLANNING AND ECONOMIC DEVELOPMENT DEPARTMENT June 9, 2022 ZAC-17-015 & 25T-201703 & UHOPA-17-005 Planner/Technician: Appendix "A" N.T.S **Subject Property** 11, 19, 20, 21, 23, 27 and 30 Lakeside Drive and 81 Waterford Crescent Block 7 - Change in zoning from the Neighbourhood Development "ND" Zone to the Single Residential "R3-48" Zone, Modified Block 8 - Change in zoning from the Neighbourhood Development "ND" Zone to the Single Residential "R3-48(H)" Zone, Modified Block 9 – Change in zoning from the Single Residential "R3" Zone to the Single Residential "R3-49" Zone, Modified Block 10 – Change in zoning from the Neighbourhood Development "ND" Zone to the Single Residential "R4-38" Zone, Modified Block 11 – Change in zoning from the Single Residential "R3-4" Zone, Modified to the Single Residential "R4-38" Zone, Modified Lands to be zoned Conservation / Hazard Land (P5) Zone Key Map - Ward 10

### PED22150 Appendix A





SUBJECT PROPERTY



11, 19, 20, 21, 23, 27 and 30 Lakeside Drive and 81 Waterford Crescent, Stoney Creek

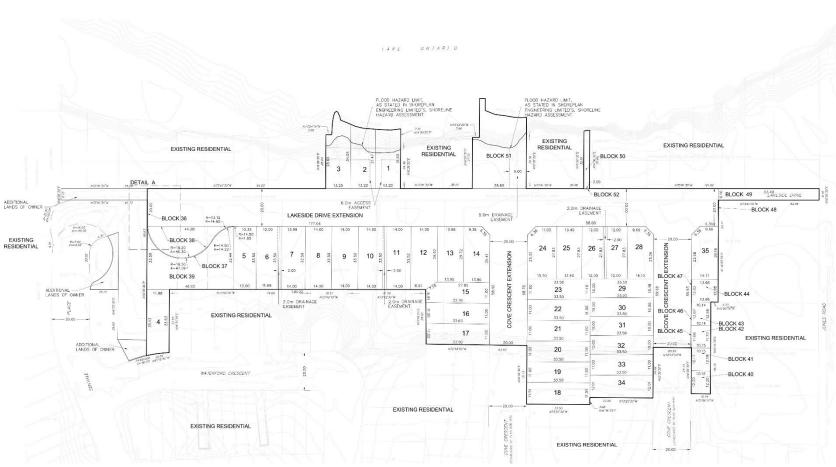




#### **PED22150**

#### Appendix F















**View of Subject Lands from Cove Crescent (east side)** 





View of Subject Lands from Cove Crescent (west side)





Cove Crescent temporary east-west connector road





View along Lakeside Drive to east from subject lands

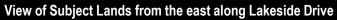




Existing development to east on lands at 515 Jones Road











Back of lots along Waterford Crescent from Lakeside Drive





**Example of existing built form along north side of Lakeside Drive** 





Existing eastern Linkage within Subject Lands

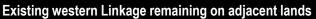




Existing western Linkage within Subject Lands











Existing development to west on lands at 47 Lakeside Drive











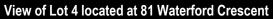
**View towards Sunvale Place from Lakeside Drive** 



## PED22150

Photo 16



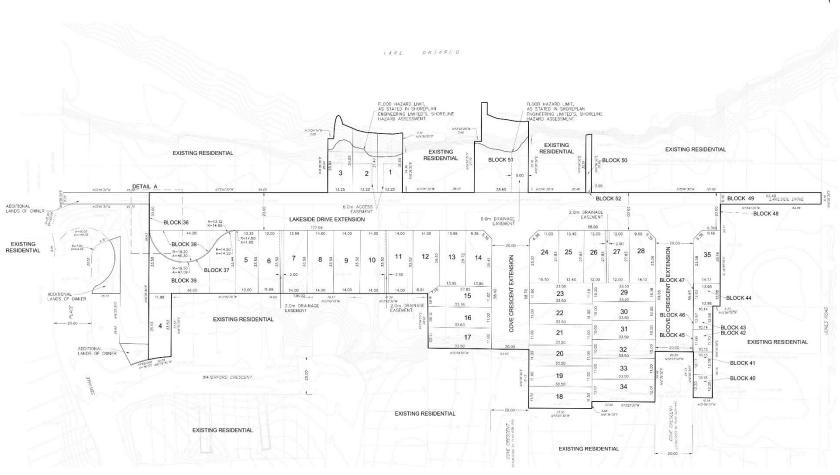




#### **PED22150**

#### Appendix F









# THANK YOU FOR ATTENDING

THE CITY OF HAMILTON PLANNING COMMITTEE