

WELCOME TO THE CITY OF HAMILTON

PLANNING COMMITTEE

August 3, 2020

PED22006 — (ZAC-21-002 & UHOPA-21-002)

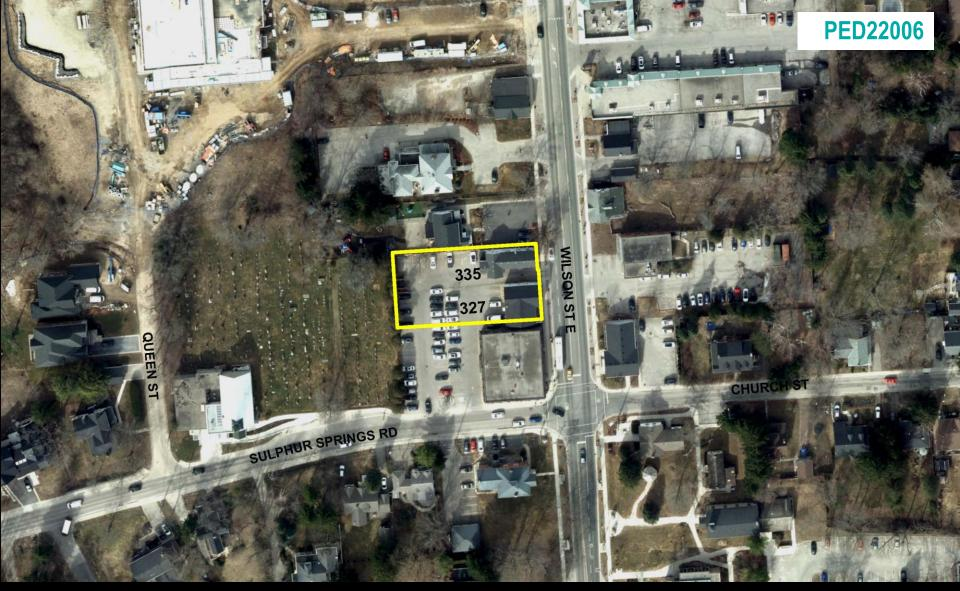
Applications to Amend the Urban Hamilton Official Plan and City of Hamilton Zoning By-law No. 05-200 for Lands Located at 327 and 335 Wilson Street East, Ancaster

Presented by: Jennifer Allen



378 C5a 365 644 365 367 363 C5a 370 359 ER 353 357 12 P5 347 347 351 341 346 H-RM3-442 342 340 R3 22 334 [≅] I1 37 15 25 326 CHURCH ST ER-SULPHUR SPRINGS RD 314 5 312 24 30 36 40 ER ER 311 22 C5a 11 P2 291 300 297 RM6-285 293 H Site Location **Location Map** PLANNING AND ECONOMIC DEVELOPMENT DEPARTMENT Date: January 12, 2022 File Name/Number: ZAC-21-002/UHOPA-21-002 Planner/Technician: Scale: Appendix "A" JA/NB N.T.S **Subject Property** 327 and 335 Wilson Street East, Ancaster (Ward 12) (1) Key Map - Ward 12

PED22006 Appendix A



SUBJECT PROPERTY



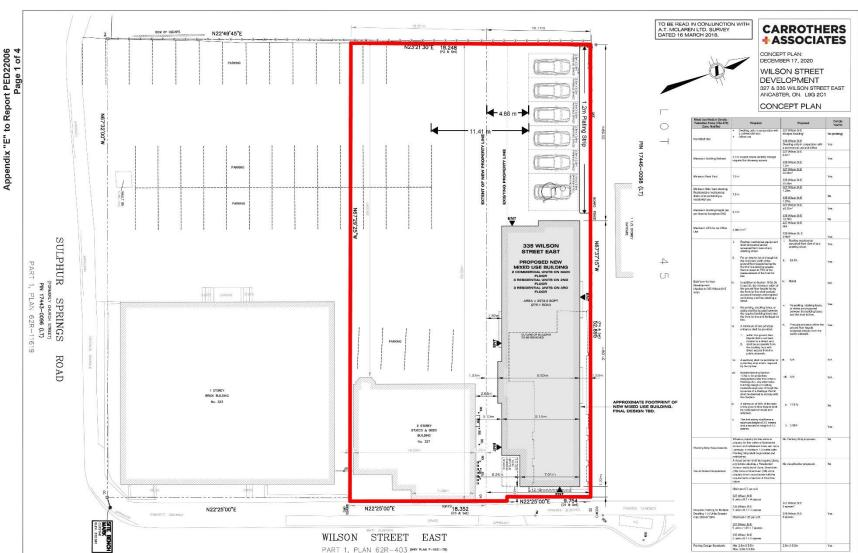
327 & 335 Wilson Street East, Ancaster





PED22006

Appendix D



























Subject Lands and surrounding area looking south west on Wilson Street East






Subject Lands looking south on Wilson Street East











Subject Lands and surrounding area looking north on Wilson Street East

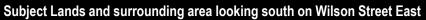




Subject Lands and surrounding area looking north on Wilson Street East

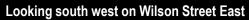








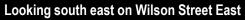






PED22006Photo 10















THANK YOU FOR ATTENDING

THE CITY OF HAMILTON PLANNING COMMITTEE