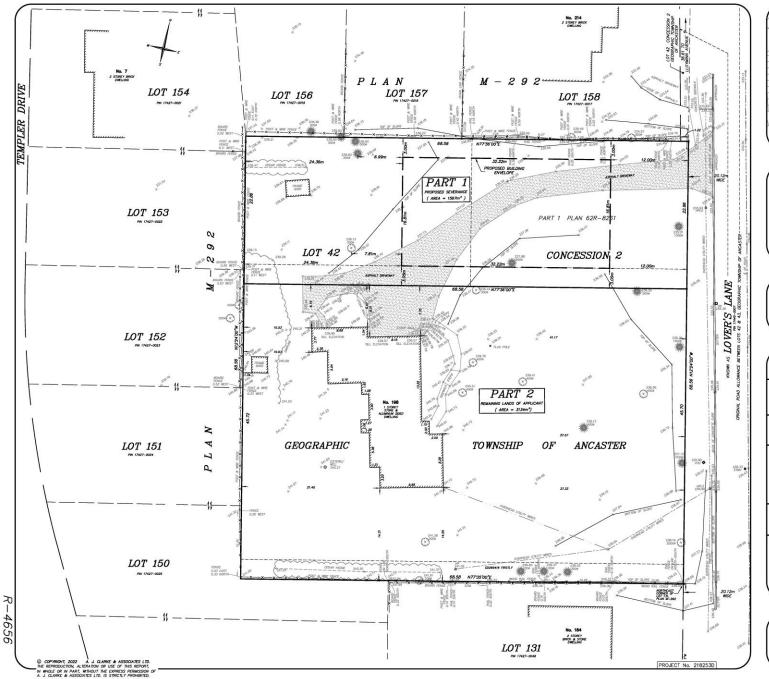
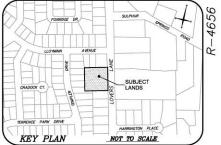
Appendix "C" to Report PED23041 Page 1 of 1





SKETCH FOR CONSENT TO SEVER 198 LOVERS LANE, ANCASTER CITY OF HAMILTON SCALE 1: 250

THE ABOVE NOTED LANDS ARE: PART OF LOT 42 CONCESSION 2 GEOGRAPHIC TOWNSHIP OF ANCASTER

DISTANCES SHOWN ON THIS PLAN ARE IN METRES AND CAN BE CONVERTED TO FEET BY DIVIDING BY 0.3048. THE BOUNDARIES AND MEASUREMENTS SHOWN ON THIS SKETCH ARE BASED ON A FIELD SURVEY COMPLETED BY OUR OFFICE JANUARY 10, 2022. THIS SKETCH IS NOT VALID UNLESS IT IS AN EMBOSSED ORIGINAL COPY OR CERTIFIED DIGITAL COPY ISSUED BY THE SURVEYOR


THIS SKETCH IS PREPARED TO ACCOMPANY AN APPLICATION TO THE LAND DIVISION COMMITTEE REQUESTING A GRANT OF SEVERANCE AND IS NOT INTENDED FOR REGISTRATION. CONSENT SCHEDULE:

PART 1 (PROPOSED SEVERANCE) PART 2 (REMAINING LANDS OF APPLICANT) AREA=1567m* AREA=3134m2

THIS IS NOT A PLAN OF SUBDIVISION AND SHALL NOT BE USED FOR TRANSACTION OR MORTGAGE PURPOSES.

JUNE 3, 2022 DATE

NICHOLAS P. MUTH



SURVEYORS · PLANNERS · ENGINEERS 25 MAIN STREET WEST, SUITE 300 HAMILTON, ONTARIO, LBP 1H1
TEL. 905–528–8761 FAX 905–528–2289 email: ojc@ajclarke.com