

Project # 22-098

Prepared by PE / RL / SI / KK / PB

### PREPARED FOR:

Delta Joint Venture Inc. 200 – 3170 Harvester Road Burlington, ON L7N 38W

### PREPARED BY:

ERA Architects Inc. #600-625 Church St Toronto ON, M4Y 2G1 416-963-4497



# CONTENTS

EXECUTIVE SUMMARY		IV
1	INTRODUCTION	1
	<ul> <li>1.1 Location Plan</li> <li>1.2 Existing Site Plan (Site Layout)</li> <li>1.3 Existing Floor Plans</li> <li>1.4 Site Description</li> <li>1.5 Context</li> <li>1.6 Present Owner and Contact Information</li> <li>1.7 Application History</li> </ul>	1 2 3 5 5 6 6
2	BACKGROUND RESEARCH AND ANALYSIS	7
	<ul> <li>2.1 Development History</li> <li>2.2 Cultural Heritage Value</li> <li>2.3 Research Materials</li> <li>2.4 Adjacent Properties</li> </ul>	7 7 14 26
3	STATEMENT OF SIGNIFICANCE	27
4	ASSESSMENT OF EXISTING CONDITION	31
5	DESCRIPTION OF PROPOSED DEVELOPMENT	32
6	IMPACT OF PROPOSED DEVELOPMENT	40
7	ALTERNATIVES OR MITIGATION MEASURES	44
8	CONSERVATION STRATEGY	54
9	PUBLIC CONSULTATION	61
10	CONCLUSION	62
11	PROJECT PERSONNEL	63
12	CITED MATERIALS	64
13	APPENDICES	72



## **EXECUTIVE SUMMARY**

### Background

This Cultural Heritage Impact Assessment ("CHIA") has been prepared by ERA Architects Inc. ("ERA") for the proposed redevelopment of the property known municipally as 1284 Main Street East, in Hamilton (the "Site").

### Heritage Status

The Site was designated under Part IV of the Ontario Heritage Act ("OHA") on April 9, 2014, by By-law 14-077. The property was designated following the consolidation of Hamilton-Wentworth School Board properties and the closure of Delta Secondary School, which operated from the Site.

The Staff Report recommending designation (PED14028) includes extensive research and outlines the Site's cultural heritage value in the context of the test for designation under O. Reg. 9/06 of the OHA. In accordance with that test, the Staff Report describes the design/physical, historical/associative and contextual value of the Site.

### Research and Analysis

Based on the evaluation under O. Reg. 9/06 in the Staff Report and our own independent review, ERA has developed priorities for heritage conservation and a series of Conservation Design Parameters (CDPs) for the Site, which set forth a heritage-first framework for its redevelopment.

The CDPs outline the following primary conservation objectives for the Site:

- Highlight the retained 1924 School Building;
- Site new buildings in response to the school's historic evolution;
- Form new massing to respond to and respect the 1924 School Building and the surrounding neighbourhood;
- Draw on a sympathetic material palette; and

 Offer a meaningful contribution to the public realm through landscaping and adaptive reuse

The proposed development has been designed to support these objectives.

### **Proposed Development**

The proposed development contemplates retention and adaptive reuse of the original 1924 School Building for residential purposes. The lawn in front of the 1924 School Building will remain open space to retain the visual prominence and setting of the principal elevation. The 1924 School Building will be subject to an extensive conservation scope of work, including the conservation of interior elements, to be described in a forthcoming Conservation Plan.

The 1948-1950 and 1972 additions are proposed to be removed to accommodate three new 14-strorey multi-residential buildings. A combination of three and four-storey townhomes and stacked townhomes are proposed along the south, east, and west perimeter of the Site.

The grounds, including the surface parking lots, will be reconfigured to provide publicly-accessible open spaces at the southeast and southwest corners of the Site, along Maple Avenue, and improve the landscape treatment on the balance of the Site.

The proposal would establish a total of 975 residential units, as well interior and exterior amenity space. The Planning Justification Report, prepared by GSP Group Inc., indicates that the approach to the Site as a location for intensification, as well as the proposed density, is appropriate from a planning perspective. The proposed building massing reflects this conclusion and has been deployed in locations that minimize the impact to heritage attributes, while reconciling the need for below grade parking and built form transitions to the neighbourhood. As indicated in the Planning Justification Report,



the retained heritage building and proposed multiresidential buildings are both mid-rise forms, and fall within the established angular planes.

### Impact of Proposed Development

The proposal will result in the removal of the attributes of the Southeast, Southwest, and South Back Wings that are included in the designation By-Law for the property as well as landscape attributes located to the rear of the 1924 School Building.

The highest priority built and landscape attributes of the Site, which include the original 1924 School Building and its original setting, incorporating the front and side lawn areas, will be retained in situ and subject to a conservation scope of work.

#### Considered Alternatives

In response to the property's designation by-law and extent of listed heritage attributes, the design team considered a number of alternative redevelopment scenarios which would avoid impact on the 1924 School Building as well as the 1948-50 additions. With full consideration of the objectives established through the project's CDPs, the alternative development scenarios examined do not represent the best balance between the heritage conservation and planning objectives for the Site.

#### **Mitigation Measures**

The impact of the proposed development has been mitigated through the following measures:

- Location of new development to the rear (south) of the 1924 School Building;
- Stepping back of new construction at the 5th storeys in alignment with the 1924 School Building;
- Symmetrical form and siting of new construction;

- Rehabilitation and enhancement of the open space frontage along Main Street East and the east and west entrances to the 1924 School Building;
- Addition of two new publicly accessible parkettes at the southeast and southwest corners of the block, including retention and integration of the arched canopy at the southwest corner;
- Addition of new greenspaces throughout the Site, resulting in a net increase to the greenspace across the Site; and
- Siting of taller structures in the centre of the block, to reduce visual impact and minimize shadowing on the surrounding context.

The primarily masonry material palette of the proposed townhouses and lower stories of the multi-residential buildings is further intended to be compatible with the retained heritage fabric.

Further details of the design and articulation of the towers will be developed as the project moves forward. Compatibility with the retained 1924 School Building will be a principal consideration in the design development.

#### **Conservation Strategy**

The overarching conservation strategy for the Site has been based on the conservation objectives described in ERA's CDPs and includes full retention of the original 1924 School Building, including the North Front Wing and South Centre Wing (auditorium) within its landscape setting. The siting and massing of new construction is designed to conserve the prominence of the retained building within its Main Street context.

The anticipated conservation scope of work for the 1924 School Building includes the following measures:



- Retain 1924 School Building in full, maintaining its legibility as a three-dimensional structure and the continuity of the existing streetscape;
- Remove rear additions dating from 1948-1972 and reconstruct rear elevation as a contemporary interface between the existing building and new development to the south;
- Proposed exterior conservation work includes: window upgrades; masonry and stucco repairs; masonry cleaning and selective repointing; roofing and flashing replacement, structural repairs to concrete; door and woodwork repair, rehabilitation and repainting;
- Restore and rehabilitate front entrance vestibule, lobby, alumni and auditorium (with some reversible modifications) to support new residential and amenity uses; and
- Stair upgrades to meet current building code requirements, repair and repainting of metalwork.

The conservation strategy is consistent with the direction in the Provincial Policy Statement ("PPS 2020") around reconciling conservation of cultural heritage resources with other provincial planning objectives and conforms to the cultural heritage policies in the City of Hamilton's Urban Hamilton Official Plan ("UHOP").

The conservation scope is preliminary, and subject to change as more detailed studies are completed and overall design/development moves forward. As a next step, it is recommended that the Conservation Strategy include:

 A Conservation Plan to provide more detail on the proposed conservation scope of work, including interface between the existing structure and proposed development;

- An Interpretation Plan that includes plaquing and commemorative design measures;
- A Documentation and Salvage Report that considers the reuse of salvaged material, such as the woodblock flooring in the machine shop, and interim artifact storage; and
- A Heritage Lighting Plan establishing a strategy for exterior lighting that is sympathetic to the retained building.

#### Conclusion

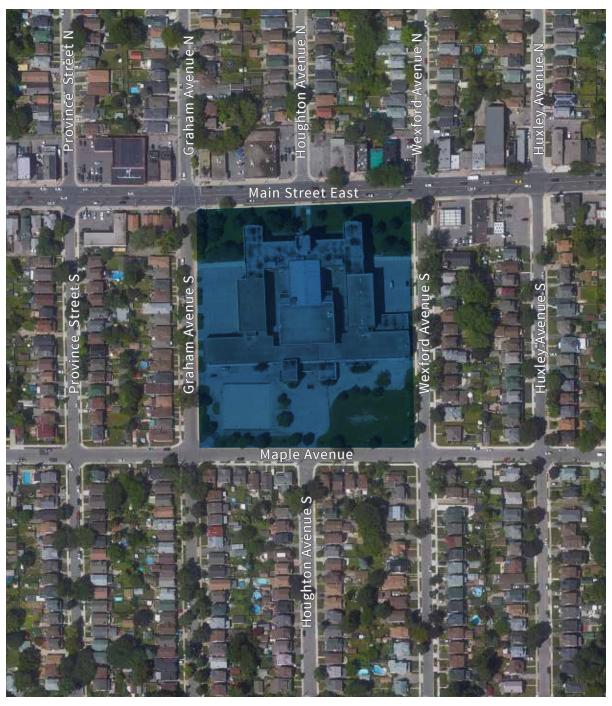
The proposed development will conserve the 1924 School Building and grounds along Main Street East and along the east and west elevations of the conserved structure. An extensive conservation scope of work will be applied to the exterior and interior of the retained building and its heritage attributes. The rehabilitation and adaptive reuse of the 1924 School Building will introduce a new and compatible residential use, while conserving the cultural heritage value of the Site.

The location of new development behind, and set back from, the retained 1924 School Building will conserve its visual prominence while introducing new housing to the area. A sympathetic material palette is intended to achieve compatibility with the retained heritage building and surrounding context, and is anticipated to be further refined as the design process progresses.



## 1 INTRODUCTION

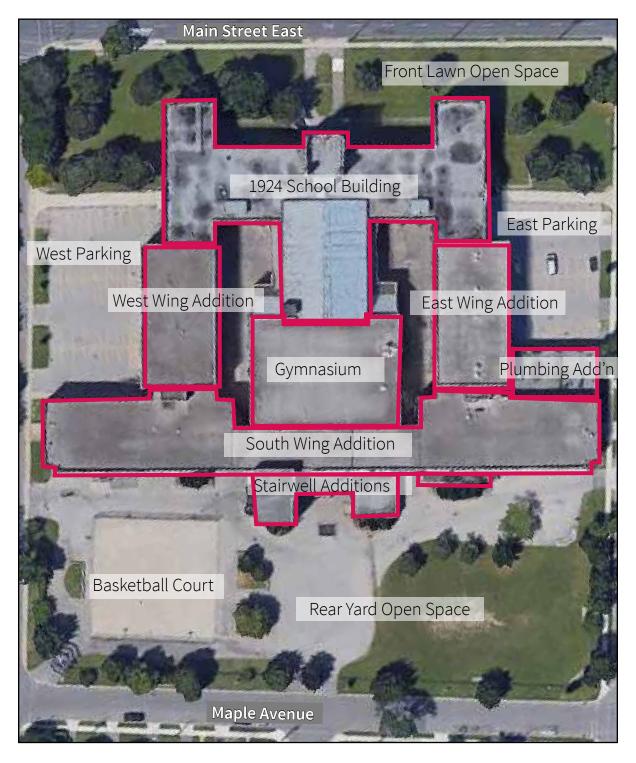
## 1.1 Location Plan



Aerial image showing the Site shaded in blue (Google Earth, 2022; annotated by ERA).



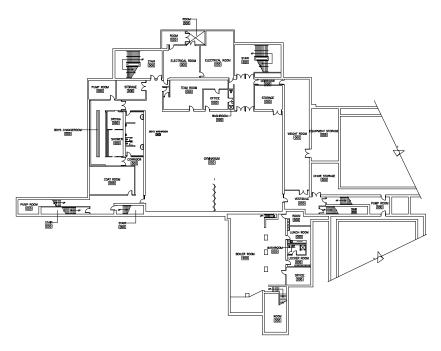
### 1.2 Existing Site Plan (Site Layout)



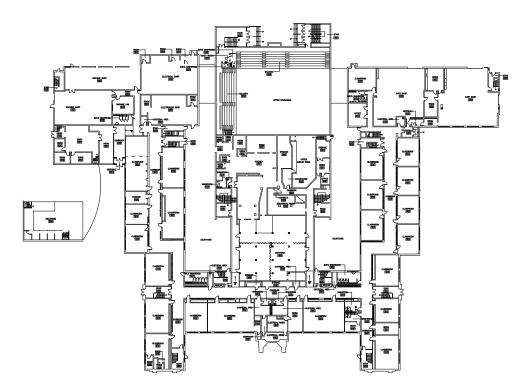
Aerial image showing the existing site layout (Google Earth, 2022; annotated by ERA).



## 1.3 Existing Floor Plans

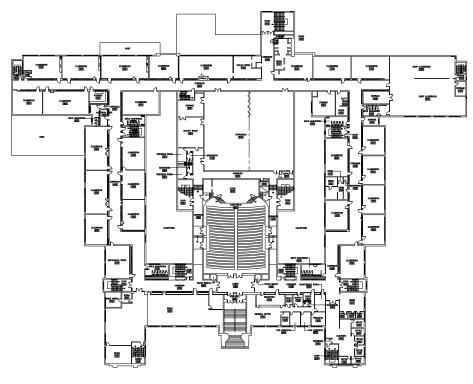


Basement floor plan (Hamilton Wentworth District School Board, 2019).

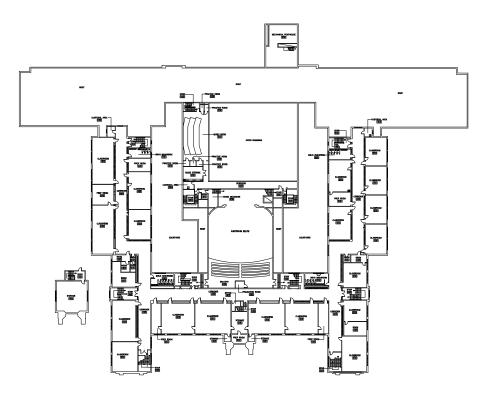


First floor plan (Hamilton Wentworth District School Board, 2019).





Second floor plan (Hamilton Wentworth District School Board, 2019).



Third floor plan (Hamilton Wentworth District School Board, 2019).



### 1.4 Site Description

The Site is municipally known as 1284 Main Street East, which consists of the block bounded by Main Street East to the north, Wexford Avenue South to the east, Maple Avenue to the south, and Graham Avenue South to the west. The Site contains the former Delta Secondary School building and grounds which were designated under Part IV of the Ontario Heritage Act on April 9, 2014, by By-law 14-077.

The former Delta Secondary School Building was originally constructed in 1923-24, with later additions constructed in 1948-1950 and 1972.

The 1924 School Building consists of the North Wing and South Central Wing. Facing Main Street East, the North Wing is a three-storey Modern Gothic structure set within a large landscaped front yard and side yards. The structure features a prominent five-storey tower centred on the terminus of Houghton Avenue North. Centred on the rear of the North Wing, the South Central Wing comprises the Auditorium and Gymnasium with subsequent additions in 1948-50 and 1970.

The 1948-50 additions consist of the Southeast, Southwest, and South Back Wings. The Southeast and Southwest Wings are located to the rear of the 1924 Building's North Wing, facing Wexford Avenue South and Graham Avenue South respectively. The identical three-storey structures feature modest Gothic details. Connecting the Southeast and Southwest Wings along the rear of the building, the South Back Wing is a two-storey modernist-style structure that faces the rear schoolyard.

### 1.5 Context

The Site is located in the Delta East neighbourhood which is bounded by Main Street East to the north, Kenilworth Avenue South to the east, the Niagara Escarpment to the south, and Ottawa Street South to the west. It was developed as a residential neighborhood in the 1920s and 1930s and is characterized by modest brick-clad one and two-storey detached residences. Its northern border, Main Street East, is a major arterial road comprised of a mix of residential and commercial uses of various construction dates and styles.

The north side of Main Street East, between Wexford Avenue South and Graham Avenue South, is characterized by a mix of small-scale one and two-storey commercial buildings, constructed between the 1920s and present, and four small parking lots.



The west side of Graham Avenue South, between Main Street East and Maple Avenue, consists of 16 identical 3 bay brick bungalows with front verandahs, while the south side of Maple Ave, between Wexford Avenue South and Graham Avenue South, is characterized by brick-clad 1.5 and 2 storey bungalow-style houses.

The east side of Wexford Avenue South, moving south from Main Street East to Maple Avenue, consists of a modern gas station, the c. 1928 Redeemer Lutheran Church, a row of ten identical two-storey brick houses, and two brick bungalows. Located at 15 Wexford Avenue South, Redeemer Lutheran Church is included on the City of Hamilton's Inventory of Places of Worship and the City's Inventory of Heritage Properties.

### 1.6 Present Owner and Contact Information

Delta Joint Venture Inc. 200 – 3170 Harvester Road Burlington, ON L7N 38W

### 1.7 Application History

This Cultural Heritage Impact Assessment (CHIA) was originally prepared and submitted to the City of Hamilton in December 2022 in support of the Official Plan Amendment (UHOPA-23-006) and Zoning By-law Amendment (ZAC-23-012) applications for the Site.

The CHIA was updated in response to comments provided by City of Hamilton Heritage Staff in March 2023, and resubmitted in support of a Heritage Permit application for the Site. ERA met with Heritage Staff, and received further comments in July 2023. The present CHIA has been further updated to reflect these comments and discussion.



### 2 BACKGROUND RESEARCH AND ANALYSIS

### 2.1 Development History

In 1923-24, the North Wing and South Central Wing of Delta Secondary School were constructed. Designed by architects Gordon Hutton and William Souter in the Modern Gothic style, the North Wing featured an H-shaped plan with central tower facing Main Street East, while the T-shaped South Central Wing was centred to the rear of the North Wing. The principal street-facing elevations of the North Wing were clad red rug-faced brick with Tyndall limestone crenelations and accents, while the rear elevation and South Central Wing were clad in plain red brick.

A "U"-shaped front walk created an approach to the formal central entrance, with secondary concrete walks located at the east and west ends of the structure leading from Main Street East to the North Wing's east and west side entrances. While plans submitted by Hutton and Souter proposed an oval quarter-mile running track to the rear of the South Central Wing, based aerial images from 1934 and 1943, it does not appear that such a track was constructed.

Between 1948-50 the Southeast, Southwest, and South Back Wings were constructed. Designed by Prack & Prack architects, the three-storey Southeast and Southwest Wings featured modest stone crenellations that referenced the Modern Gothic-style of the 1923 structure, providing a transition to the modernist two storey South Wing. Based on aerial photographs, between 1943 and 1950, the concrete sidewalks connecting the east and west side entrances to Wexford Avenue South and Graham Avenue South were constructed.

In 1970, major renovations were undertaken. An additional storey was added to the gymnasium section of the South Central Wing, a one-storey addition was placed on the southeast corner of the North Wing, and two stairwells on the central section of the South Back Wing were added.

### 2.2 Cultural Heritage Value

The City of Hamilton carried out research and analysis in their *Cultural Heritage Assessment Report on Delta Collegiate Institute/Delta Secondary School*, dated December 2013. Provided below is the evaluation under Ontario Regulation 9/06 undertaken as part of the report, which informed the Statement of Significance and list of attributes contained within By-law 14-077 to designate the Site under Part IV of the OHA.



Category 1: Design value or physical value

Criteria i: The property has design value or physical value because it is a rare, unique, representative or early example of a style, type, expression, material or construction method.

While the school's north front wing is an excellent example of the Modern Gothic style of architecture, the additions from 1948-50 are early illustrations of Modernism in Ontario. Delta Collegiate Institute, erected in 1923-24, was the first building in Hamilton to use Tyndall, Manitoba limestone for trim and one of the first to use it in Ontario.

Criteria ii: The property has design value or physical value because it displays a high degree of craftsmanship or artistic merit.

Considered one of the finest secondary schools in Canada when it opened, Delta Collegiate Institute/ Delta Secondary School still boasts handsome building elevations in Milton red rug brick and Tyndall limestone, a formal front entrance made of the best materials, a beautifully adorned central lobby, a large auditorium with proscenium arch at the stage and an upper tier of seating in its gallery, four castiron and marble stairways, a light-filled room atop the school's central tower where art classes were originally held, and other high-quality design elements.

Criteria iii: The property has design value or physical value because it demonstrates a high degree of technical or scientific achievement.

The property does not demonstrate a high degree of technical or scientific achievement.

Category 2: Historical value or associative value

Criteria i: The property has historical value or associative value because it has direct associations with a theme, event, belief, person, activity, organization or institution that is significant to a community.

Delta Secondary School is the oldest public secondary school still operating in the City of Hamilton. When opened in 1924, it was the second collegiate institute – the highest order of secondary school in Ontario in the 1920s – in all Wentworth County. After the destruction of Central Collegiate Institute by fire in 1946, Delta remained as the oldest surviving collegiate institute in the city.

Built in response to a surge in secondary school enrollment after the Province of Ontario had in 1921 raised the age of compulsory school attendance to 16 and had abolished school fees, Delta Collegiate



Institute stands at a turning point in secondary school education. The 1948-50 enlargement, which added technical and commercial programs to the school's academic curriculum, came immediately after the school board had recommended a system ending secondary schools specializing in academic, technical or commercial programs and offering instead a combined academic/technical/commercial school in each of the central, east, west and eventually, Mountain districts.

Criteria ii: The property has historical value or associative value because it yields, or has the potential to yield, information that contributes to an understanding of a community or culture.

The public investment in building Delta Collegiate Institute in an area about to be developed as a working-class neighbourhood symbolizes the high social value placed on education in the early twentieth century in Hamilton.

Criteria iii: The property has historical or associative value because it demonstrates or reflects the work or ideas of an architect, artist, builder, designer or theorist who is significant to a community.

Gordon Hutton and William Souter, whose partnership began in 1921, were appreciated for their scholastic work, having designed schools in Hamilton and other Ontario cities. Like Delta Collegiate Institute, Memorial School by Gordon Hutton (completed 1919) and Cathedral Roman Catholic High School by Hutton & Souter (1928) show mastery of the Modern Gothic style. The Hutton & Souter firm rose to a place of prominence in Hamilton in the early twentieth century, and is best-known for the Royal Connaught Hotel addition (1931), Basilica of Christ the King (1933) and Dominion Public Building (now John Sopinka Courthouse, 1936).

The 1948-50 additions to the school were designed by Prack & Prack, another important architectural firm in Hamilton. The firm is known for the Lister Block (1923), the Pigott Building (1928), Westdale Collegiate Institute (1930) and for their many large industrial buildings in Hamilton, Toronto and elsewhere. With their extensive experience in industrial design, Prack & Prack were well-placed to venture into Modernism, an emerging style in the 1940s, for Delta Secondary School.

Category 3: Contextual value

Criteria i: The property has contextual value because it is important in defining, maintaining or supporting the character of an area.



Filling an entire city block, the school is a focal point in the Delta East neighbourhood.

Criteria ii: The property has contextual value because it is physically, functionally, visually or historically linked to its surroundings.

The school is centred in the block bounded by Main Street East, Wexford Avenue South, Maple Avenue and Graham Avenue South, and the school's central tower is on axis with Houghton Avenue North. There is a "U"-shaped walk to the formal entrance on Main Street East, a walk leading from Wexford Avenue South to the east entrance and a walk leading from Graham Avenue South to the west entrance – all original to the Hutton & Souter block plan. The front facade, with its central tower and end pavilions, is set back from Main Street East, identifying a special place in the townscape. The rows of one- and two-storey buildings on the north side of Main Street East and along Wexford Avenue South, Maple Avenue and Graham Avenue South architecturally defer to the school. The arched canopy at the northeast corner of Graham Avenue South and Maple Avenue, a recent addition to the school grounds, helps further in defining the importance of the school within the neighbourhood.

Criteria iii: The property has contextual value because it is a landmark.

Intended as an architectural point of interest in the east end of the Lower city, Delta Collegiate Institute/ Delta Secondary School remains a landmark on Main Street East.

#### Heritage Conservation Priorities

The following Conservation Priorities were established for the Site based on the O. Reg. 9/06 evaluation, Statement of Significance, and list of attributes contained within By-law 14-077, as well as ERA's independent evaluation.

### Priority 1

Conservation areas with the strongest links to the Site's design value. These areas are intended to be retained in situ, and subject to a conservation scope of work.

#### Priority 2

Conservation areas that exhibit fewer attributes linked to design value/attributes with less design value. These areas are proposed for removal but are intended to be referenced in new construction as elements of the school's historic evolution.



Interior Priority Only

The original auditorium contains interior attributes linked to the school's cultural heritage value, but no exterior attributes.


Not Priority

These areas do not contain any heritage attributes linked to the Site's design value.





(Google Maps, 2022; annotated by ERA)



(Google Maps, 2022; annotated by ERA)





(Google Maps, 2022; annotated by ERA)

Our findings have informed the priorities for heritage conservation and CDPs for the Site, which set forth a heritage-first framework for its redevelopment. While we recognize the significance of Prack and Prack both to the community in Hamilton and more broadly, in our professional opinion the additions designed for Delta Collegiate do not exemplify the quality of their work to the extent that they must be retained.

The primary conservation objectives for the Site are as follows:

- Highlight the retained 1924 School Building;
- Site new buildings in response to the school's historic evolution:
- Form new massing to respond to and respect the historic building and the surrounding neighbourhood;
- Draw on a sympathetic material palette; and
- Offer a meaningful contribution to the public realm through landscaping and adaptive reuse.

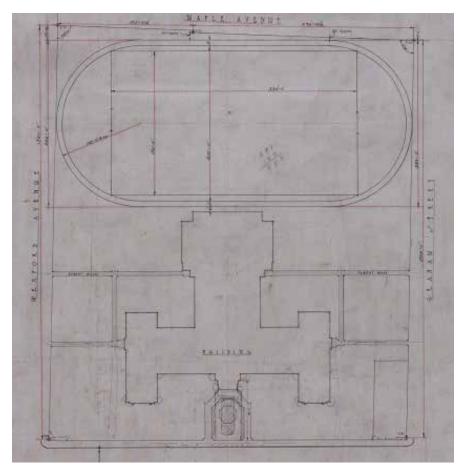
The proposed redevelopment of the Site has been designed to support these objectives.



### 2.3 Research Materials

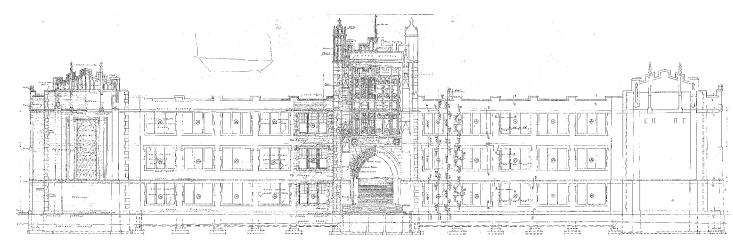


Undated image of Delta Collegiate (Archives of Ontario).



1923 proposed plan for Delta Collegiate (Archives of Ontario).

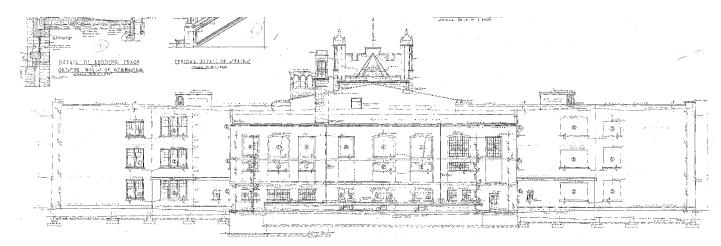




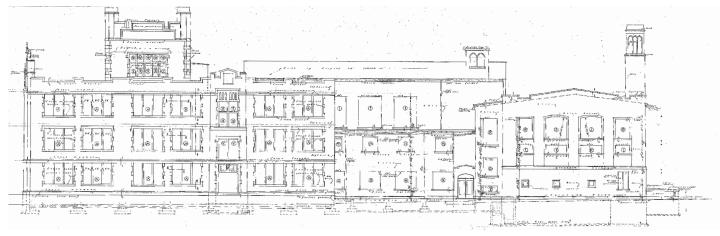
1923 North Elevation (Hutton and Souter).



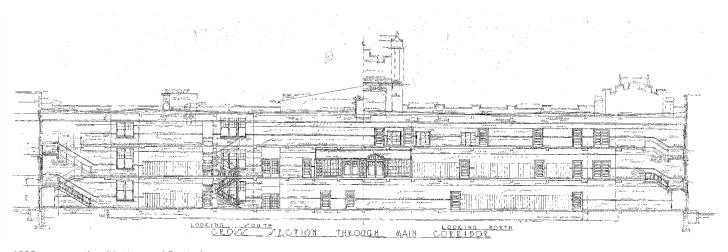
1923 East Elevation (Hutton and Souter).



1923 South Elevation (Hutton and Souter).

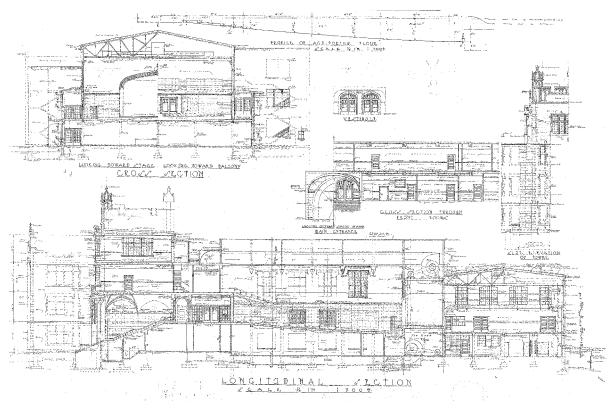


1923 West Elevation (Hutton and Souter).



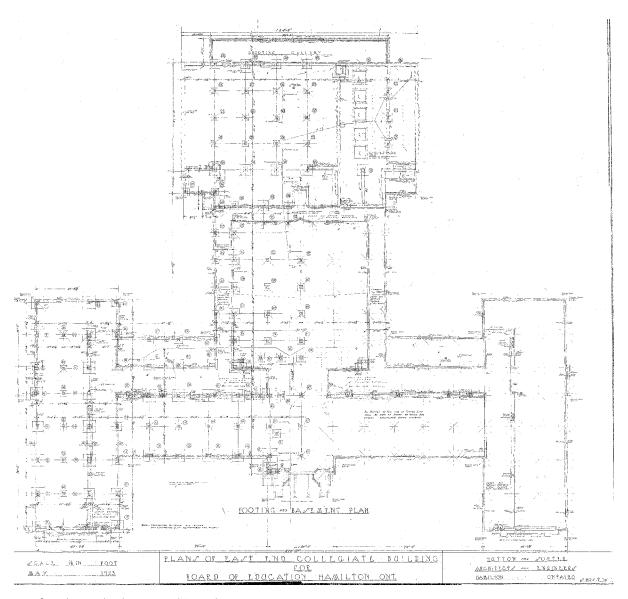
1923 cross section (Hutton and Souter).





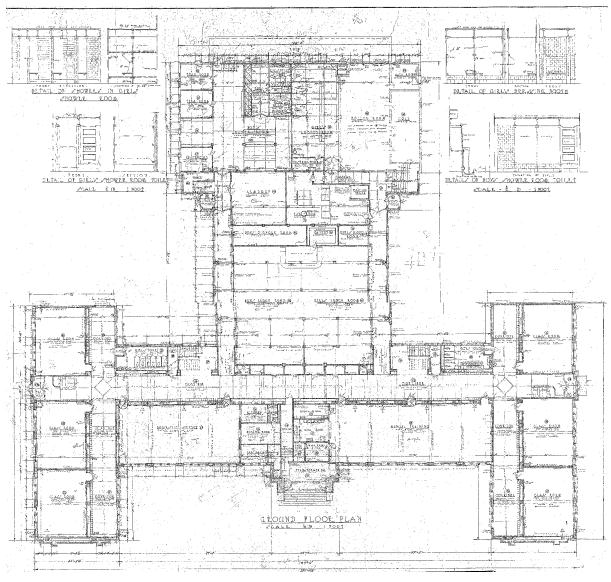
1923 cross and longitudinal sections (Hutton and Souter).





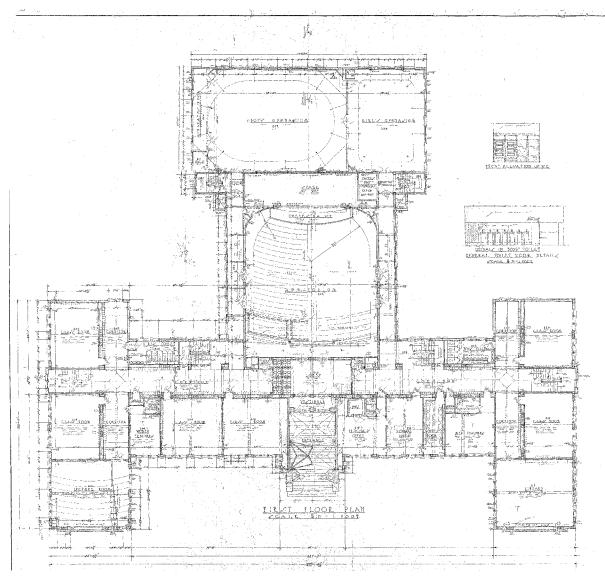
1923 foundation plan (Hutton and Souter).





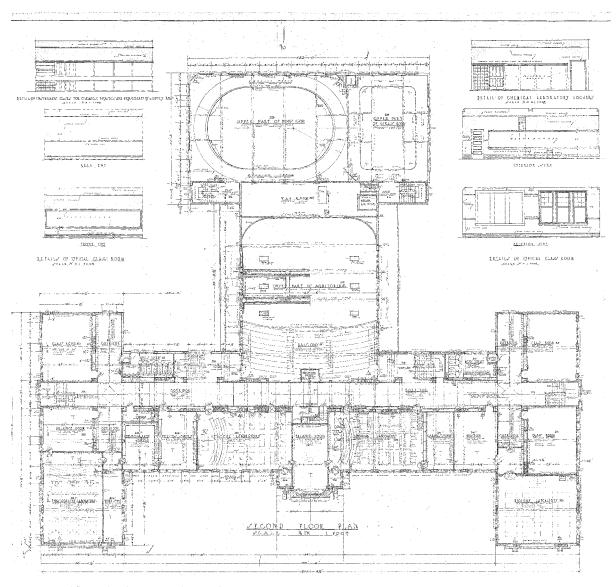
1923 ground floor plan (Hutton and Souter).





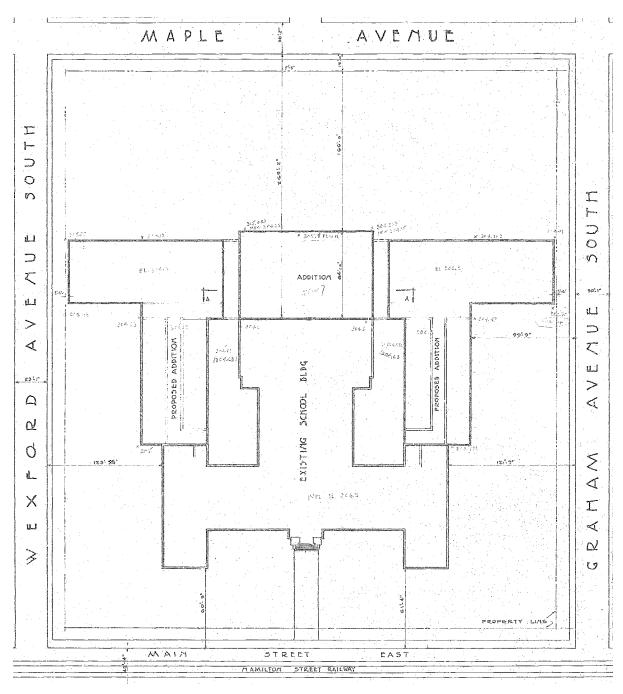
1923 first floor plan (Hutton and Souter).





1923 second floor plan (Hutton and Souter).



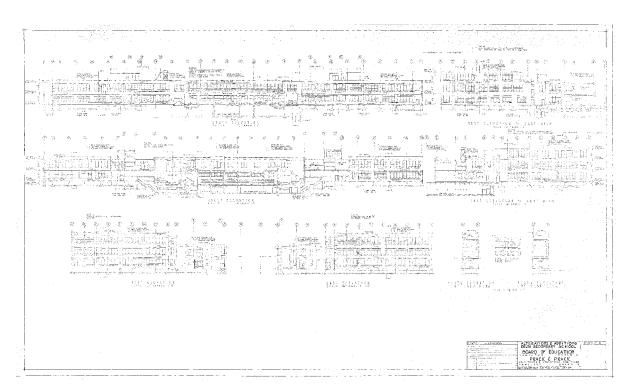


1948 Site Plan (Prack & Prack, Architects & Industrial Engineers).



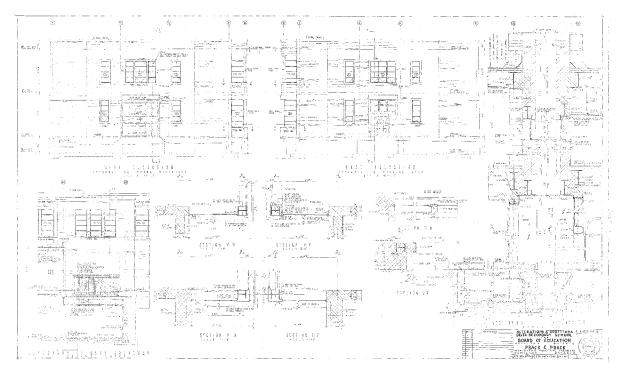


1950 image of South Back Wing (Hamilton Spectator, 30 August, 1950, p. 37.)

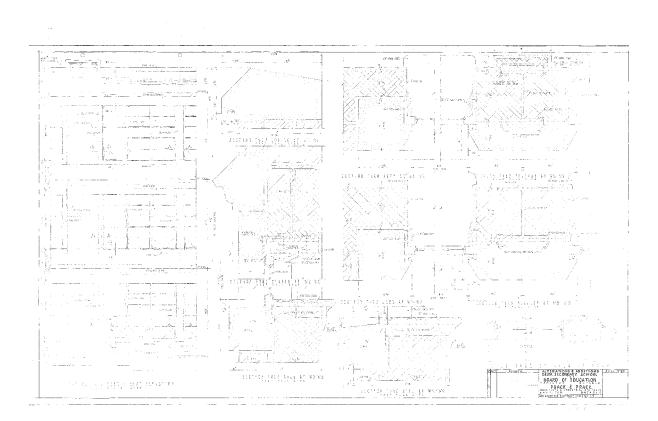


1948 elevations of 1948-1950 additions (Prack & Prack, Architects & Industrial Engineers).





1948 elevations of South Back Wing (Prack & Prack, Architects & Industrial Engineers).



1948 elevations of Southeast and Southwest Wings (Prack & Prack, Architects & Industrial Engineers).





1927 aerial image showing the Site outlined in blue (McMaster University Library, annotated by ERA).



1934 aerial image showing the Site outlined in blue (McMaster University Library, annotated by ERA).





1943 aerial image showing the Site outlined in blue (McMaster University Library, annotated by ERA).



1950 aerial image showing the Site outlined in blue (McMaster University Library, annotated by ERA).



### 2.4 Adjacent Properties

### Redeemer Evangelical Lutheran Church

The property is located across from the Site at 15 Wexford Avenue South, and is included on the City of Hamilton's Built Heritage Inventory. The property is included on the City of Hamilton's Built Heritage Inventory and is under review as part of the Place of Worship Inventory by the Inventory and Research Working Group of the Hamilton Municipal Heritage Committee (HUMC). The property was designed by W. H. E. Schmalz and constructed in 1928.

The Built Heritage Inventory provides the following rationale for inclusion on the inventory:

### Preliminary Design Value:

The property's design is influenced by the Neo-Gothic style of architecture. Notable building features include the two-storey tower with decorated parapet and pointed window and louvre openings.



The property is affiliated with the Lutheran church.

### Preliminary Contextual Value:

The property is important in defining the character of the area. The property is historically and visually linked to its surroundings, located at the east side of Wexford Avenue across the street from Delta Secondary School, constructed circa 1924.

#### Notable Building Features:

Decorative brickwork around windows, carved wooden doors, wrought iron fencing around property, corner tower, name stone, cornerstone 1928

### Associated Features:

Wrought iron fence encloses rear and side garden area.



West elevation - 15 Wexford Avenue (ERA, 2022).



North and West elevation - 15 Wexford Avenue (ERA, 2022)



### 3 STATEMENT OF SIGNIFICANCE

The Statement of Significance for the Site, which is included in By-Law 17-077 To Designate Land Located at 1284 Main Street East, City of Hamilton As Property of Cultural Heritage Value (2014), is attached to this report as Appendix A.

By-Law 17-077 To Designate Land Located at 1284 Main Street East, City of Hamilton As Property of Cultural Heritage Value (2014)

Statement of Cultural Heritage Value or Interest

The property known as Delta Collegiate Institute when the school opened in 1924 and Delta Secondary School since it was enlarged in the 1948-50 additions is designated for its historical significance, architectural merit and important place in the Delta East neighbourhood.

Built in response to a surge in secondary school enrollment after the Province of Ontario had in 1921 raised the age of compulsory school attendance to 16 and had abolished school fees, Delta Collegiate Institute stands at a turning point in secondary school education. When Ontario Premier and Minister of Education G. Howard Ferguson opened Delta Collegiate Institute, it had become the second collegiate institute - the highest order of secondary school in Ontario in the 1920s - in all Wentworth County. After the destruction of Central Collegiate Institute by fire in 1946, Delta remained as the oldest surviving collegiate institute in the city.

The 1948-50 enlargement, which added technical and commercial programs to the school's academic curriculum, came immediately after the school board had recommended a system ending secondary schools specializing in academic, technical or commercial programs and Offering instead a combined academic/technical/commercial school in each of the city's central, east, west and eventually, Mountain districts.

In 2013, Delta Secondary School is the oldest public secondary school still operating in the City of Hamilton.

Considered one of the finest secondary schools in Canada, Delta Collegiate Institute represented a major public investment in an area about to be developed as a working class neighbourhood. It symbolizes the high social value placed on post-elementary education in the early twentieth century in Hamilton. Delta Secondary School still boasts handsome building elevations in Milton red rug brick and Tyndall limestone - the first such use of this stone building material in Hamilton and one of the first instances of its use in Ontario. The school also exhibits a formal front entrance made of the finest materials, a beautifully adorned central lobby, a large auditorium with proscenium arch at the stage and an upper tier of seating in its gallery, four cast-iron and marble stairways, a



light-filled room atop the school's central tower where art classes were originally held, and other high-quality design elements.

The design of Delta Collegiate Institute by Hutton & Souter shows their mastery of the Modern Gothic style. Gordon Hutton and William Souter, whose partnership began in 1921, were appreciated for their scholastic work, having designed schools in Hamilton and other Ontario cities. Also in the Modern Gothic style, Gordon Hutton had designed Memorial Public School; and after Delta Collegiate Institute, Hutton & Souter designed Cathedral Roman Catholic High School. The Hutton & Souter firm rose to prominence in Hamilton in the early twentieth century, and is best-known for the Royal Connaught Hotel addition, Basilica of Christ the King and Dominion Public Building (John Sopinka Courthouse).

The 1948-50 additions to the school were designed by Prack & Prack, another important architectural firm in Hamilton. The firm is celebrated for the Lister Block, the Pigott Building, Westdale Collegiate Institute and for their many large industrial buildings in Hamilton, Toronto and elsewhere. With their extensive experience in industrial design, Prack & Prack were well positioned to venture into Modernism, an emerging style in the 1940s, for Delta Secondary School. Their additions are early illustrations of Modernism in Ontario.

Besides the many enduring architectural features from the 1923-24 building and from the 1948-50 additions, the school grounds, which fill an entire city block and are laid out according to Beaux-Arts Classical principles, retain the "U"-shaped central walk to the formal entrance on Main Street East and the walks to the school's primary east and west entrances in the same locations as shown in the Hutton & Souter block plan of 1923. As well, the school is centred in the block; the school's central tower is on axis with Houghton Avenue North; and the front facade, with its central tower and end pavilions, is set back from Main Street East, identifying a special place in the townscape. Furthermore, the arched canopy at the northeast corner of Graham Avenue South and Maple Avenue, a recent addition to the school's grounds and an entrance to the community park, helps further in defining the importance of the school within the Delta East neighbourhood. Intended as an architectural point of interest in the east end of the Lower city, the school continues to be a landmark on Main Street East and a focal point in the Delta East neighbourhood.

Description of Heritage Attributes

The following elements give meaning to the cultural heritage value of Delta Collegiate Institute/Delta Secondary School.

School Grounds

Heritage attributes of the school grounds include:



- the "U"-shaped central concrete walk to the formal entrance on Main Street East;
- the concrete walk from Wexford Avenue South to the school's east entrance;
- the concrete walk from Graham Avenue South to the school's west entrance;
- the arched canopy at the northeast corner of Graham Avenue South and Maple Avenue;
- the time capsules in the front lawn; the open space of the front lawn and side yards, which provide views of the school's front facade (north elevation) and secondary facades (east and west elevations);
- the open space of the rear yard accessed by the public for park purposes; and,
- the east court between the south centre wing and southeast wing, and the west court between the south centre wing and southwest wing.

North Front Wing Exterior

Heritage attributes of the north front wing's exterior comprise:

- all features of the front facade (north elevation), including the central tower and its front entry porch and flag mast, the end pavilions and the bays between the central tower and end pavilions; and,
- all features of the secondary facades (east and west elevations).

In the front facade and secondary facades, the fenestration design is a heritage attribute; but the replacement window sash, that perpetuates the original design, and the vents where once were glass panes are dispensable. Those original windows surviving in the north front wing are heritage attributes.

South Centre Wing Exterior

The heritage attributes of the south centre wing's exterior are focussed on the wing's gable-roofed portion with its vent stack. They include both court-facing elevations.

Southeast and Southwest Wings Exterior

Heritage attributes of the exteriors of the southeast and southwest wings comprise:

- all features of the street-facing east elevation of the southeast wing, except for the one-storey addition from the 1970-72 renovations;
- all features of the street-facing west elevation of the southwest wing; and.
- the wings' court-facing elevations.



### South Back Wing Exterior

Heritage attributes of the south back wing's exterior comprise all original features of the 1948-50 work on the south, east, west and north elevations but exclude work from the 1970-72 renovations. The banding applied at the top of the walls is also excluded.

#### Interior of North Front Wing

Heritage attributes of the north front wing's interior include:

- the front vestibule's doorways and vaulted plaster ceiling;
- the front lobby's marble floor and baseboard, war memorial wall plaque, plaster cove ceiling executed in strapwork, and doorways to the eastwest corridor and to the auditorium;
- all original features of the auditorium the raked floor, curving rows of seating, walls of ornamental plaster, the stage and its proscenium plaster arch, panelled and bracketed plaster ceiling, gallery and its columns and brackets, and flatheaded or pointed-arched entrances/exits;
- the ramped corridors running along the auditorium's outer east and west walls and beside the windowed walls of the south centre wing;
- the layout of the other corridors in the north front wing, the corridors' marble baseboard and the moulded wood casing to doors facing the corridors;
- the four cast-iron and marble stairways and the provision of natural light to them:
- the fenestration and open layout of the room atop the tower and the marble staircase leading to it; and,
- the pattern of original wood window trim in classrooms.

#### Interior of Southwest Wing

• The wood-block floors in the woodworking rooms are heritage attributes.



## 4 ASSESSMENT OF EXISTING CONDITION

ERA undertook an assessment of the Site's existing condition in May 2022, included in Appendix B of this report.



## 5 DESCRIPTION OF PROPOSED DEVELOPMENT

As discussed in the Planning Justification Report, prepared by GSP Group, the Site is located within an Urban Corridor under the Urban Hamilton Official Plan that is planned for higher order transit. As such, the Site is within an area where residential intensification is envisioned to occur.

The proposed development contemplates retention and adaptive reuse of the 1924 School Building for residential purposes. The lawn in front of the original building will remain open space to ensure that the visual prominence and setting of the principal elevation is retained. The 1924 School Building will be subject to a conservation scope of work, including the conservation of interior elements, to be described in a forthcoming Conservation Plan.

The 1948-1950 and 1970 additions are proposed to be removed to accommodate three new 14-strorey multi-residential buildings. A new contemporarily-designed interface would join the retained 1924 School Building with two of these new multi-residential building, sited in a similar location and orientation to the 1948-1950 east and west additions. A combination of three and four-storey townhomes and stacked townhomes are proposed along the south, east, and west perimeter of the Site.

The 1924 School Building's Main Street East-facing forecourt, as well as the historic side yards, will be conserved as publicly-accessible open spaces while two new parkettes will be created at the southeast and southwest corners of the Site, along Maple Avenue.

The proposal would establish a total of 975 residential units, as well as interior and exterior amenity space. The number of units proposed requires a minimum of 590 parking spaces, as indicated in the Planning Justification Report prepared by GSP Group, and 1137 parking spaces are currently proposed. In order to meet parking requirements, three levels of underground parking are proposed which will require excavation of the area where the Southeast, Southwest and South Back wings are located.



# 5.1 Renderings



Axonometric view looking southeast (Graziani & Corazza Architects Inc., 2022).



Looking northwest from Maple Avenue and Wexford Avenue South (Graziani & Corazza Architects Inc., 2022).





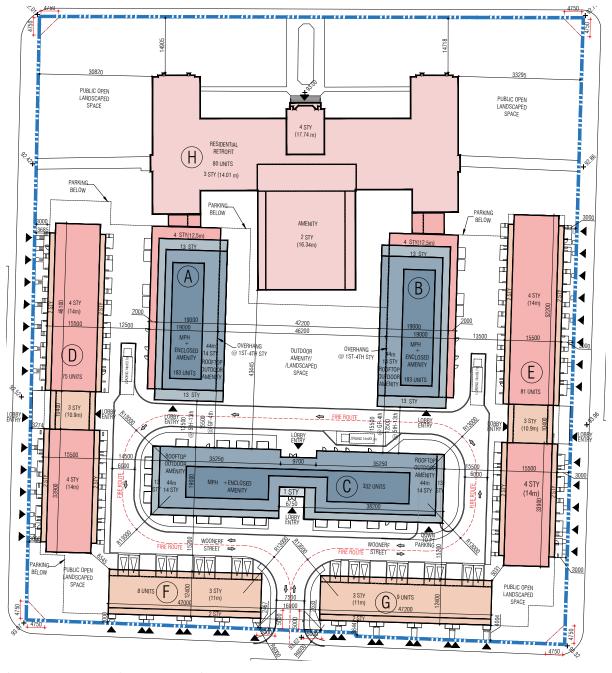
Looking south along Graham Avenue South from Main Street East (Graziani & Corazza Architects Inc., 2022).



Looking east along Maple Avenue from Graham Avenue South (Graziani & Corazza Architects Inc., 2022).



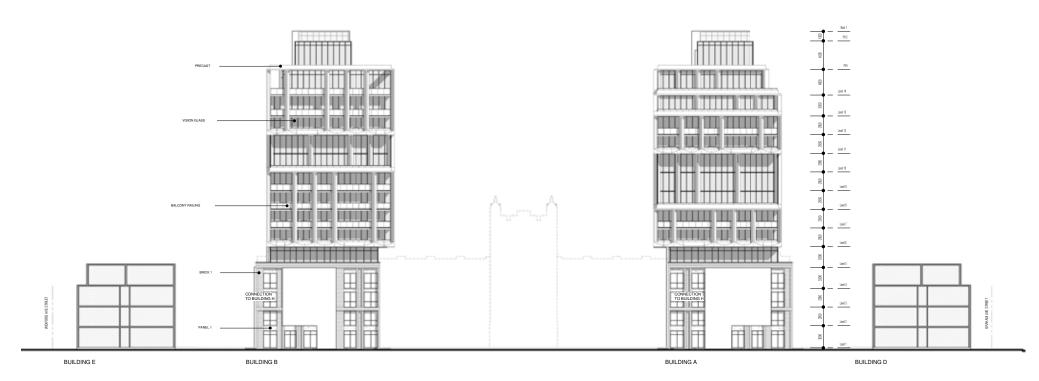
### 5.2 Site Plan




(Graziani & Corazza Architects Inc., 2022).



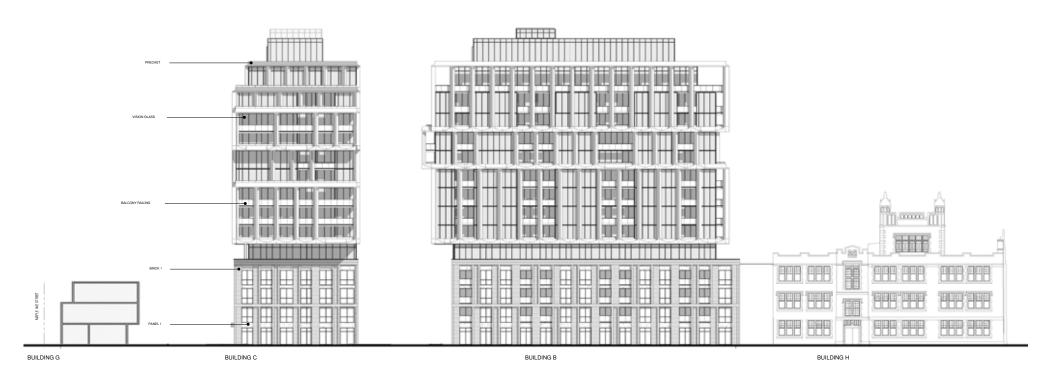
## 5.3 Elevations






North elevations of Buildings A and B (Graziani & Corazza Architects Inc., 2022).

Interior east elevation of Building A (Graziani & Corazza Architects Inc., 2022).

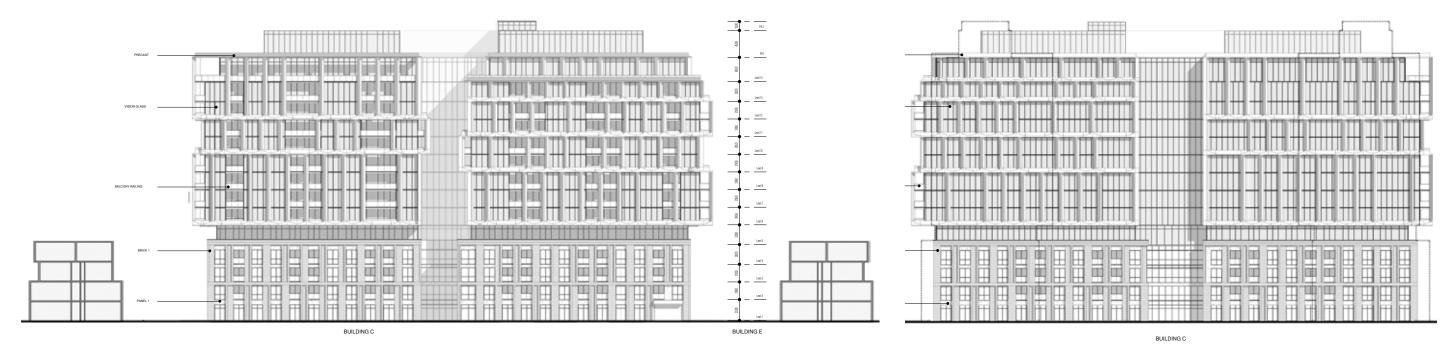




East elevations of Buildings C, B and H (Graziani & Corazza Architects Inc., 2022).

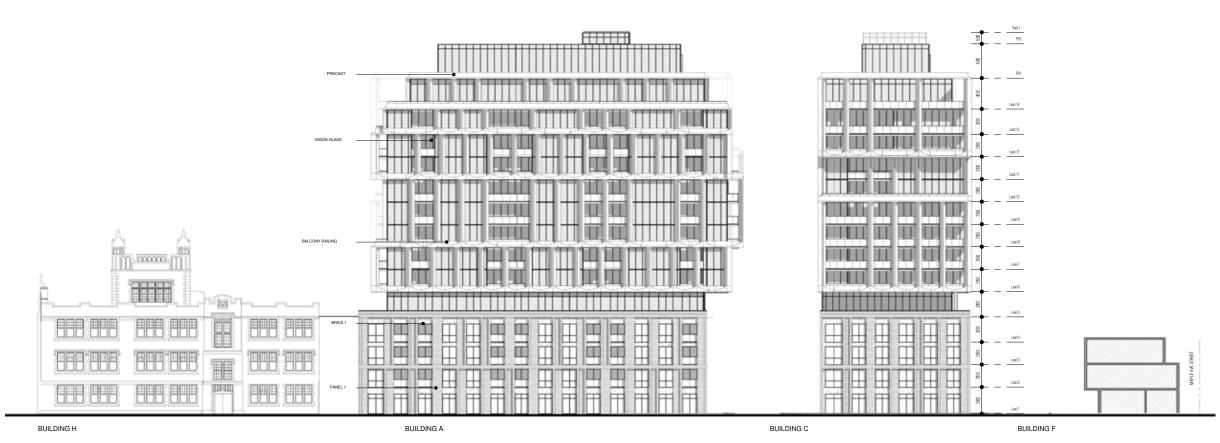
Interior west elevation of Building B (Graziani & Corazza Architects Inc., 2022).





South elevation of Building C (Graziani & Corazza Architects Inc., 2022).

Interior south elevation of Building C (Graziani & Corazza Architects Inc., 2022).



West elevation of Buildings H, A, and C (Graziani & Corazza Architects Inc., 2022).





East elevation of Building D (Graziani & Corazza Architects Inc., 2022).



West elevation of Buildings H and D (Graziani & Corazza Architects Inc., 2022).

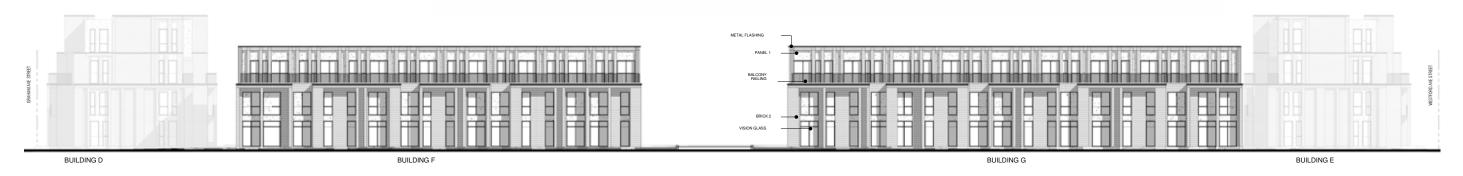




East elevation of buildings E and H (Graziani & Corazza Architects Inc., 2022).



West elevation of building E and G (Graziani & Corazza Architects Inc., 2022).



South elevation of Buildings F and G (Graziani & Corazza Architects Inc., 2022).



## 6 IMPACT OF PROPOSED DEVELOPMENT

### Summary

The proposal will result in the removal of the attributes of the Southeast, Southwest, and South Back Wings that are included in the designation By-Law for the property. It will also result in the removal of the following landscape attributes located to the rear of the 1924 School Building:

- The open space of the rear yard accessed by the public for park purposes; and
- The east court between the south centre wing and southeast wing, and the west court between the south centre wing and southwest wing.

The highest priority built and landscape attributes of the Site, which include the original 1924 School Building and its original setting, incorporating the front and side lawn areas, will be retained in situ and subject to a conservation scope of work. The front and side lawns, historically accessible to the public (but held in private ownership), will remain publicly accessible, protecting the setting of the 1924 School Building.

Table 1 identifies all applicable impacts as provided in the Ontario Heritage Toolkit's Heritage Resources in the Land Use Planning Process. The Toolkit requires the identification of any impact that proposed development will have on a cultural heritage resource.

Areas of the original school building that contain high priority interior features will be made accessible as lobby and amenity space within the new development to allow for greater appreciation for its architectural and design value. Table 2 provides greater detail on the listed interior heritage attributes and their treatment in the proposed development. Any interior attributes required to be temporarily removed will be stored in a secure location until rehabilitated or repurposed.

In this way, and through the additional mitigation measures described in this report, the proposal seeks to achieve balance between the intensification objectives for the Site and the impact on its heritage attributes.



Table 1: Detailed Impact Assessment

Impact	Y/N	Description
Destruction of any, or part of any, significant heritage attributes or features.	Yes	Removal of Southeast, Southwest, and South Back Wings; rear yard accessed by the public for park purposes; and the east and west courts.
Alteration that is not sympathetic, or is incompatible, with the historic fabric and appearance.	No	Overall design is informed by Conservation Design Parameters and mitigation measures that achieve a balance between the intensification objectives for the Site and the impact on its heritage attributes.
		The materiality of the proposed townhouses and multi-residential four storey base buildings is intended to be sympathetic to the retained 1924 School Building through the use of masonry materiality, punched window openings and datum lines that corresponds to the retained building's roofline. The new residential building mass has been set back behind the retained building to maintain its visual prominence from Main Street East.
		A contemporary and sympathetic interface is proposed between the retained 1924 School Building and new east and west multi-residential buildings. A material palette of predominantly dark grey / near black aluminum and glass is proposed (illustrated in Appendix D). The connections are to be set back from the east and west elevations of the retained heritage building, to reinforce legibility of the 1924 School as an independent building.
Shadows created that alter the appearance of a heritage attribute or change the viability of a natural feature or plantings, such as a garden.	No	Additional shadowing will not alter the appearance of the 1924 School Building or the open space of the front lawn and side yards.
Isolation of a heritage attribute from its surrounding environment, context or a significant relationship.	No	Property will continue to maintain relationship with Main Street East and surrounding neighbourhood.



Table 1: Detailed Impact Assessment Cont'd

Impact	Y/N	Description
Direct or indirect obstruction of significant views or vistas within, from, or of built and natural features.	No	Although significant views or vistas have not been defined, views of Property along Main Street East and Houghton Avenue North will not be obstructed.
A change in land use such as rezoning a battlefield from open space to residential use, allowing new development or site alteration to fill in the formerly open spaces.	Yes	Existing schoolyard will be developed. Two parkettes will be introduced at the southeast and southwest corners of the Site.
Land disturbances such as a change in grade that alters soils, and drainage patterns that adversely affect an archaeological resource.	No	Stage 1-2 archaeological report (P1208-0117-2022) signed off by Province for compliance with licensing requirements in a letter dated September 9, 2022. Staff is of the opinion that the municipal interest in the archaeology of this portion of the site has been satisfied.



Table 2: Detailed Interior Impact Assessment

North Front Wing	Conservation Approach
Front vestibule's doorways and vaulted plaster ceiling.	Retain and rehabilitate
Front lobby's marble floor and baseboard, war memorial wall plaque, plaster cove ceiling executed in strapwork, and doorways to the east-west corridor and to the auditorium.	Retain and rehabilitate
All original features of the auditorium - the raked floor, curving rows of seating, walls of ornamental plaster, the stage and its proscenium plaster arch, panelled and bracketed plaster ceiling, gallery and its columns and brackets, and flatheaded or pointed-arched entrances/exits.	Retain and rehabilitate*
Ramped corridors running along the auditorium's outer east and west walls and beside the windowed walls of the south centre wing.	Retain and rehabilitate*
Layout of the other corridors in the north front wing, the corridors' marble baseboard and the moulded wood casing to doors facing the corridors.	Modification of corridors* Salvage/Repurpose **
Four cast-iron and marble stairways and the provision of natural light to them.	Retain and rehabilitate*
The fenestration and open layout of the room atop the tower and the marble staircase leading to it.	Retain and rehabilitate*
Pattern of original wood window trim in classrooms.	Retain, rehabilitate, reconstruct*
Southwest Wing	
Wood-block floors in the woodworking rooms.	Salvage/Repurpose**

<sup>\*</sup> Some alterations may be required to facilitate use, to be detailed in a forthcoming Conservation Plan.



<sup>\*\*</sup> To be detailed in forthcoming Documentation and Salvage Report.

## 7 ALTERNATIVES OR MITIGATION MEASURES

### 7.1 Alternatives

In response to the property's designation by-law and extent of listed heritage attributes, the design team considered a number of alternative redevelopment scenarios which would avoid or further reduce impact on the 1924 School Building as well as the 1948-50 additions. These alternative scenarios are illustrated on the following pages.

The Planning Justification Report, prepared by GSP Group Inc., indicates that the Site is an appropriate location for residential intensification. All five scenarios assume an economically feasible residential unit yield (975 units) as well as sufficient parking to meet City requirements and market demand (1122 spaces). The feasibility of the approach accounts for the financial implications of building retention and adaptive reuse, as well as the extensive conservation work proposed. Given these baseline assumptions, all scenarios consider the establishment of additional building mass on the Site. As such, a scenario contemplating retention and adaptation of all existing buildings without the addition of new building fabric, has not been included.

Alternatives 1 and 2 consider conserving the retained 1924 and 1948-50 structures by locating all new development on the side and rear yards. Alternative 1 divides new construction between the side and rear yards, and Alternative 2 would locate all new construction on the rear yard.

Alternatives 3 and 4 both consider conserving the 1924 and 1948-50 structures, and front and side yards, by placing new construction above the retained structures. Alternative 3 would locate new construction above the 1948-50 structure and on the rearyard. Alternative 4 would locate new construction above the rear of the 1924 structure, above the 1948-50 structure, and on the rear yard.

Alternative 5 considers conserving the 1924 School Building, the 1948-50 East and West Wing Additions, and front and side yards, but removing the 1948-50 South Wing Addition and placing new construction to the rear of the retained structure. This alternative contemplates construction of a new three-storey wing to the rear of the 1924 School Building, between the East and West Wing Additions, followed by two 25-storey towers atop a shared three-storey podium, and a row of three-storey towhnhouses fronting onto Maple Avenue.

While these alternatives have the potential to preserve additional listed heritage attributes (beyond those preserved under the proposed



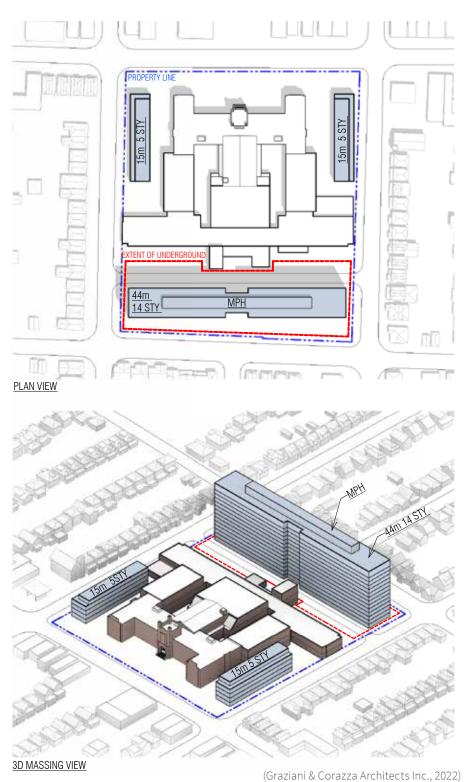
development described in Section 5), all scenarios necessarily impact some listed attributes, whether open space or built fabric.

Retention of the 1948-50 additions frustrate either: a) the objective of providing a lower-density transition to the surrounding neighbourhood along Graham, Wexford, and Maple Avenues; or b) the objective of retaining the 1924 School Building without additional intensification above the existing building. It should also be noted that the proposed underground parking necessitates excavation in the location of 1948-1950 additions.

With full consideration of the objectives established through the project's CDPs, as well as the Heritage Conservation Priorities for the Site, the alternative development scenarios examined do not represent the best balance between the heritage conservation and planning objectives for the Site.

The proposed development sets new massing behind the retained high priority building fabric, allowing it to maintain its visual prominence when experienced from Main Street East, while concentrating the greatest heights near the centre of the Site. In this way, the building massing as proposed, has been deployed in locations that minimize impacts to the Site's heritage value as well as the surrounding neighbourhood, while reconciling the need for below grade parking and built form transitions to the neighbourhood.





STUDY OPTION \*1\* STATISTICS JOB No: 1939.21

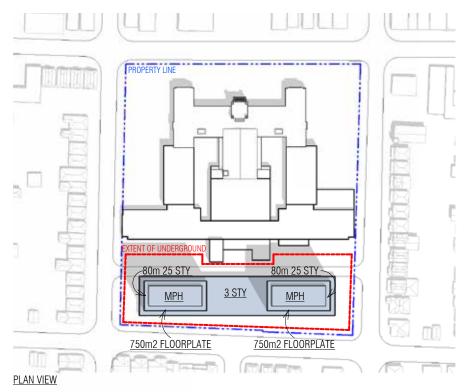
01. SITE AREA	[m2]
PROPERTY AREA	24900
STIE AREA WITH DAYLIGHT TRIANGLES EXCLUDED	24771

02. AREA BREAK DOWN	GCA [m2]
RESIDENTIAL RETROFIT - original building	8174.2
RESIDENTIAL RETROFIT - later additions	12576
NEW RESIDENTIAL TOWNHOUSES	35560 6558
TOTAL	62868
03. F.S.I	2.54

04. UNIT COUNT	
RESIDENTIAL RETROFIT -	
original building	87
RESIDENTIAL RETROFIT -	
later additions	183
NEW RESIDENTIAL	605
TOWNHOUSES	100
TOTAL UNIT COUNT	975

05 PARKING COUNT	@1.15/unit
SURFACE PARKING (TH)	17
GARAGE (TH)	17
P1	118
P2	121
P3	121
P4	121
P5	121
P6	121
P7	121
P8	121
P9	123
TOTAL	1122





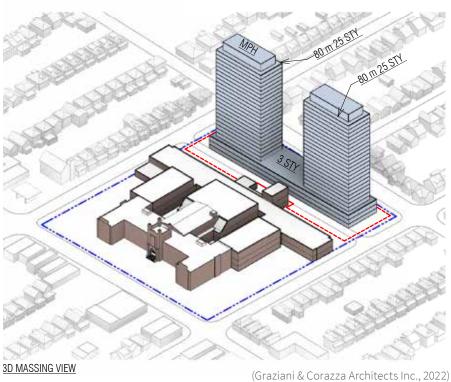
STUDY OPTION "2" STATISTICS JOB No: 1939.21

01. SITE AREA	[m2]
PROPERTY AREA	24900
STIE AREA WITH DAYLIGHT TRIANGLES EXCLUDED	24771

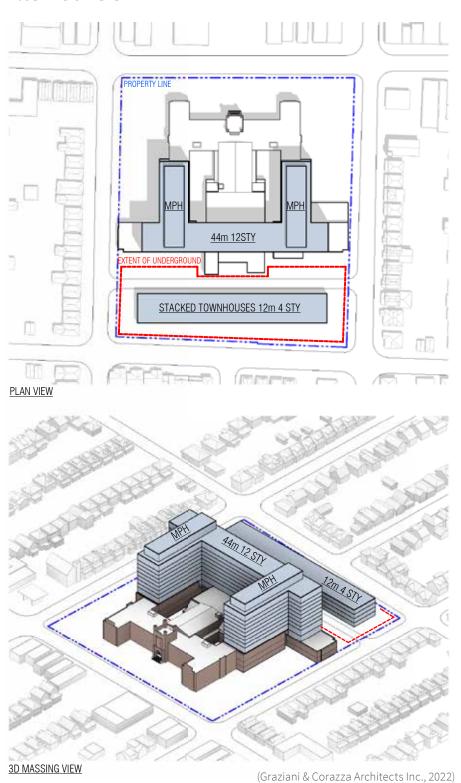
02. AREA BREAK DOWN	GCA [m2]
RESIDENTIAL RETROFIT - original building	8174.2
RESIDENTIAL RETROFIT - later additions	12576
NEW RESIDENTIAL	42120
TOTAL	62870
03. F.S.I	2.54

04. UNIT COUNT	
RESIDENTIAL RETROFIT -	
original building	87
RESIDENTIAL RETROFIT -	
later additions	183
NEW RESIDENTIAL	705
TOTAL UNIT COUNT	975

05 PARKING COUNT	@1.15/unit
SURFACE PARKING (TH)	17
GARAGE (TH)	17
P1	118
P2	121
P3	121
P4	121
P5	121
P6	121
P7	121
P8	121
P9	123
TOTAL	1122







STUDY OPTION \*3\* STATISTICS JOB No: 1939 21

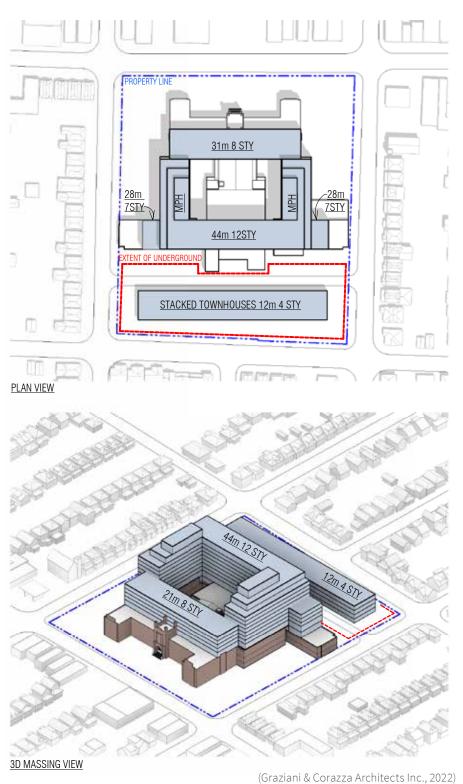
01. SITE AREA	[m2]
PROPERTY AREA	24900
STIE AREA WITH DAYLIGHT TRIANGLES EXCLUDED	24771

02. AREA BREAK DOWN	GCA [m2]
RESIDENTIAL RETROFIT - original building	8174.2
RESIDENTIAL RETROFIT - later additions	12576
NEW RESIDENTIAL	33768
TOWNHOUSES	8324
TOTAL	62842
03. F.S.I	2.54

04. UNIT COUNT	
RESIDENTIAL RETROFIT -	
original building	87
RESIDENTIAL RETROFIT -	
later additions	183
NEW RESIDENTIAL	554
STACKED TOWNHOUSES	151
TOTAL UNIT COUNT	975

05 PARKING COUNT	@1.15/unit
SURFACE PARKING (TH)	17
GARAGE (TH)	17
P1	118
P2	121
P3	121
P4	121
P5	121
P6	121
P7	121
P8	121
P9	123
TOTAL	1122





STUDY OPTION "4" STATISTICS JOB No: 1939 21

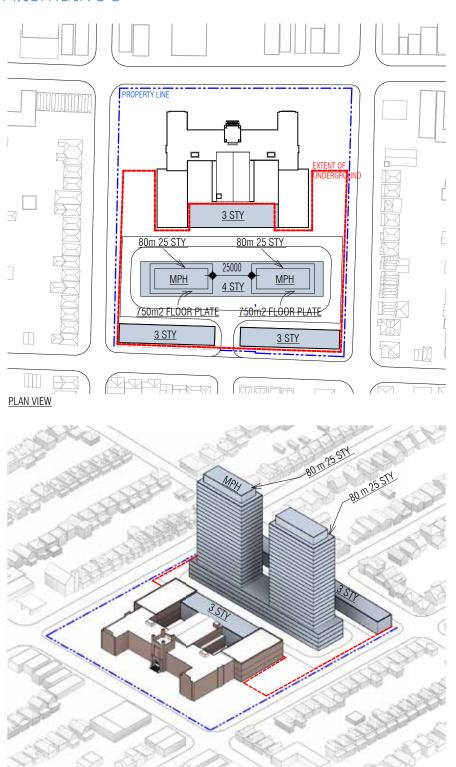
01. SITE AREA	[m2]
PROPERTY AREA	24900
STIE AREA WITH DAYLIGHT TRIANGLES EXCLUDED	24771

02. AREA BREAK DOWN	GCA [m2]
RESIDENTIAL RETROFIT - original building	8174.2
RESIDENTIAL RETROFIT - later additions	12576
NEW RESIDENTIAL	33710
TOWNHOUSES	8324
TOTAL	62784
03. F.S.I	2.53

04. UNIT COUNT	
RESIDENTIAL RETROFIT - original building	87
RESIDENTIAL RETROFIT - later additions	183
NEW RESIDENTIAL 554	
STACKED TOWNHOUSES	151
TOTAL UNIT COUNT	975

05 PARKING COUNT	@1.15/unit
SURFACE PARKING (TH)	17
GARAGE (TH)	17
P1	118
P2	121
P3	121
P4	121
P5	121
P6	121
P7	121
P8	121
P9	123
TOTAL	1122





STUDY OPTION "5" STATISTICS JOB No: 1939.21

01. SITE AREA	[m2]
PROPERTY AREA	24900
STIE AREA WITH DAYLIGHT TRIANGLES EXCLUDED	24771

02. AREA BREAK DOWN	GCA [m2]
RESIDENTIAL RETROFIT - original building	8174.2
RESIDENTIAL RETROFIT - later additions	4362
NEW RESIDENTIAL	44552
TOWNHOUSES	4611
TOTAL	61699
03. F.S.I	2.49

04. UNIT COUNT	
RESIDENTIAL RETROFIT -	
original building	87
RESIDENTIAL RETROFIT -	
later additions	84
NEW RESIDENTIAL	716
TOWNHOUSES	25
TOTAL UNIT COUNT	912

05 PARKING COUNT	@1.15/unit	
SURFACE PARKING (TH)	25	
GARAGE (TH)	25	
P1	300	
P2	300	
P3	300	
P4	110	
TOTAL	1060	



3D MASSING VIEW

(Graziani & Corazza Architects Inc., 2022)

## 7.2 Mitigation Measures

These mitigation measures have been developed to mitigate potential adverse impacts of the proposed development on the cultural heritage value of the Site, as described in the Statement of Significance. Further information on the Site's cultural heritage value is provided in the City of Hamilton's Cultural Heritage Assessment 9/06 evaluation, included in Section 2.4 of this report.

Overall, the proposed development implements a number of strategies for the retention that mitigate potential impacts, including:

- Location of new development to the rear (south) of the 1924 School Building, maintaining visual prominence of the original structure from Main Street;
- Stepping back of new construction at the 5th storey to align with the building height of the 1924 School Building;
- Symmetrical form and siting of new construction, sensitive to and compatible with the beaux arts symmetry of the original 1924 School Building;
- Sympathetic and compatible material palette for new construction (See Appendix D);
- Rehabilitation and enhancement of the open space frontage along Main Street East and the east and west entrances to the 1924 School Building, including upgrading surface treatment of the central walk and appropriate new plantings;
- Addition of two new publicly accessible parkettes at the southeast and southwest corners of the block, including retention and integration of the arched canopy at the southwest corner;
- Addition of new greenspaces throughout the Site including a central courtyard, east and west courts, and a pedestrian mews, resulting in a net increase to the greenspace across the Site; and
- Siting of taller structures in the centre of the block, to reduce visual impact and minimize shadowing on the surrounding context.

Table 3 lists methods of minimizing or avoiding negative impacts on cultural heritage resources, per the Ontario Heritage Toolkit's Heritage Resources in the Land Use Planning Process. Corresponding mitigation measures contemplated as part of the proposed development are described.



Table 3: Mitigation Measures Chart

Mitigation Measure (Ontario Heritage Toolkit)	Y/N	Description
Alternative development approaches.	Yes	Five alternatives were explored based on similar density and parking count or spaces. With full consideration of the objectives established through the project's CDPs, the alternative development scenarios examined do not represent the best balance between the heritage conservation and planning objectives for the Site.
Isolating development and site alteration from significant built and natural features and vistas.	Yes	Proposed development is to the rear of the 1924 School Building away from Main Street East and the southern terminus of Houghton Avenue North.
Design guidelines that harmonize mass, setback, setting, and materials.	Yes	A sympathetic material palette is proposed for the three and four-storey townhouses reference 1924 School Building materials and height.
Limiting height and density.	Yes	Higher density residential towers are located towards the centre of the Site, transitioning to three and four-storey townhouses along Graham, Wexford, and Maple Avenues.
Allowing only compatible infill and additions.	Yes	The proposed new additions have been designed to be symmetrical in form and siting, for compatibility with the beaux arts symmetry of the retained 1924 School Building. The primarily masonry material palette of the proposed townhouses and lower stories of the multiresidential buildings is further intended to be compatible with the retained heritage fabric.
		Further details of the design and articulation of the towers will be developed as the project moves forward. Compatibility with the retained 1924 School Building will be a principal consideration in the design development.
Reversible alterations.	No	The Southeast, Southwest, and South Back Wings, and rear open space are proposed to be removed. To the extent feasible, alterations to the 1924 School Building will be reversible as further detailed in Section 8.
Buffer zones, site plan control, and other planning mechanisms.	Yes	Site Plan control is in effect for the property.



## 7.3 Commemoration

It is recommended that an Interpretation Plan be prepared to communicate the historical/ associative values attributed to the property.



## 8 CONSERVATION STRATEGY

The conservation strategy for the Site, which follows from the CDPs attached as Appendix C, includes full retention of the 1924 School Building, including the North Front Wing and South Centre Wing (auditorium). The full three-dimensional form of the 1924 School Building will be retained, maintaining continuity of the existing Main Street East streetscape and ensuring that the heritage resource remains legible as an early-twentieth century contextual landmark. Rear additions dating from 1948-1972 will be removed and rear walls reconstructed as a contemporary interface with the new development to the south. Existing building setbacks, rooflines, and relationships to grade will be maintained.

Interior alterations to the 1924 building will be required to facilitate adaptive reuse for residential purposes, while conserving and rehabilitating interior heritage attributes to the extent feasible.

Alterations to the exterior of the 1924 school building, such as the introduction of new openings will be minimized. Mechanical venting associated with new residential units will be directed vertically, where feasible, to avoid introducing new openings through the exterior masonry.

The proposed conservation work includes the following:

#### General

- Remove all existing ivy and other vegetal growth from heritage fabric;
- Remove all redundant exterior attachments over all retained facades, including but not limited to electrical conduit, miscellaneous fasteners, equipment and signage;
- Carefully dismantle and salvage good quality bricks from facades to demolished in sufficient quantity to complete conservation work;
- Carefully panelize and salvage existing wood block floor in woodworking shop for future interpretive reuse; and
- Provide new bird deterrence protection at exterior projections (entrance portal).



### Doors and Windows

- Rehabilitate and reglaze original main entrance and lobby doors, transoms, and associated hardware; strip, prepare and refinish wood;
- Remove non-original sash windows and replace with new wood sash windows, similar to original design;
- Remove non-original steel doors on east and west elevations and replace with new glazed wood doors, similar to original;
- Provide new metal windows in existing infilled openings, similar to original design (courtyard facing clerestory windows in auditorium that have been bricked in); and
- Remove non-original steel windows and replace with new metal windows, similar to original design (courtyard facing steel windows and tower [alumni room] windows).

#### Masonry

- Clean all areas of masonry from soiling, staining, paint, efflorescence and algae;
- Selectively repair damaged, chipped, spalled, or cracked bricks;
- 100% repoint mortar joints where required (base of all exterior walls, all exterior steps)
- Cut out and selectively repoint mortar joints where required;
- Rebuild masonry at demolition cut lines to match adjacent areas;
- Rebuild areas of mismatched brick with salvaged bricks (courtyard walls where there is mismatched brick);
- Repair cracked, spalled, and delaminated stone units; and
- Patch areas of spalled, damaged, or cracked stucco finish.

#### Metals

- Strip paint, remove rust, prime and repaint existing metalwork (handrails, gate, interior stairwells);
- Provide new metal flashings at copings, reglets, eaves, roofs, cornices and other projections; and
- Replace all raingear, eaves and downspouts with new prefinished metal.



#### Roofs

- Replace existing pitched roof membrane above auditorium with new standing seam metal roofing;
- Repair existing concrete roof decks as required; and
- Replace existing flat roof membrane with new.

#### Interiors - General

- 100% clean existing marble floors in lobby, steps and landings at stairwells;
- Provide privacy glazing at stairwell windows facing residential suites;
- Strip, remove rust, prepare and repaint existing metal balustrade pickets, newel posts and stringers;
- Strip, prepare and repaint existing wood handrails;
- Provide new solid metal rod above existing handrails to meet building code height requirements; and
- Restore plaster ceilings and wall elements in lobby and alumi rooms.

### Interiors - Auditorium

- Retain and rehabilitate existing auditorium space with modifications to stage proscenium (retaining decorative arched opening/surround), mezzanine and seating areas to support new amenity use;
- Conserve decorative plaster ceilings and mouldings;
- Install new floating floor system above existing sloped floor in a reversible manner to support new amenity use; and
- Salvage existing wood doors and casings in auditorium; modify openings to suit new floor level.

#### Lighting

- Restore two original exterior light fixtures at main entrance; and
- Provide new exterior lighting fixtures.

Detailed specifications outlining special procedures and interim protection measures for any salvaged materials will be issued as part of the Contract Documents for the conservation scope of work. It is the intent of these specifications to protect the existing Heritage fabric at all times during pre-construction, demolition, construction and closeout.



This includes managing ambient conditions inside the building to maintain stable interior temperatures and constant ventilation.

A detailed plan of work, including the sequencing and scheduling of on-site activities, will be coordinated by the Construction Manager prior to any removals taking place, and undertaken by a qualified Contractor that specializes in the conservation and restoration of Heritage buildings. All salvaged elements will be carefully removed, numbered, catalogued and recorded prior to dismantling, and stored off-site in a safe, dry location.

The conservation strategy is consistent with applicable policies of the Provincial Policy Statement ("PPS 2020") including, in particular:

- Part III of the PPS 2020 entitled "How to Read the Provincial Policy Statement", which cites the need to consider its many policies and objectives as a whole and encourages the reconciliation of multiple objectives as an outcome of development;
- The policies within Section 2.6 of the PPS 2020, which direct that significant built heritage resources be conserved;
- The definition of conserved within the PPS 2020, which incorporates the identification, protection, management and use of built heritage resources, cultural heritage landscapes and archaeological resources in a manner that ensures their cultural heritage value or interest is retained (and is broadly consistent with the definition of conserved in the UHOP);

The conservation strategy conforms to the Cultural Heritage Policies in the City of Hamilton's Urban Hamilton Official Plan ("UHOP") including, in particular:

- UHOP Policy 3.4.1.3, which directs that all new development, site alterations, building alterations, and additions be contextually appropriate and maintain the integrity of all on-site and adjacent cultural heritage resources;
- UHOP Policy 3.4.2.1(a), which provides that the City will conserve tangible built heritage resources;
- UHOP Policy 3.4.2.1(c), which directs the City to promote public and private stewardship of heritage resources;
- UHOP Policy 3.4.2.1 (g), which provides that the City will ensure the conservation and protection of cultural heritage resources in planning and development matters through appropriate planning and design measures; and
- UHOP Policy 3.5.2 regarding original location.

Established historical neighbourhoods are neighbourhoods that were substantially built prior to 1950. These neighbourhoods exhibit unique character, provide examples of historical development patterns, and contain concentrations of cultural heritage resources (UHOP, 2013).



The conservation strategy acknowledges that the Site is within an **Established Historical Neighbourhood** in which the following UHOP Policies apply:

- The City shall protect established historical neighbourhoods, as identified in the cultural heritage landscape inventory, secondary plans and other City initiatives, by ensuring that new construction and development are sympathetic and complementary to existing cultural heritage attributes of the neighbourhood, including lotting and street patterns, building setbacks and building mass, height, and materials.
- UHOP Policy 3.4.3.7, which provides the following:

  Intensification through conversion of existing built heritage resources shall be encouraged only where original building fabric and architectural features are retained and where any new additions, including garages or car ports, are no higher than the existing building and are placed to the rear of the lot or set back substantially from the principal façade. Alterations to principal façades and the paving of front yards shall be avoided.

In response to Policy 3.4.3.6, the proposal has been designed to transition in scale from higher intensity uses on the interior of the site to lower scale residential buildings adjacent to the house-form buildings on Graham, Wexford, and Maple Avenues. The three-storey height, material palette, and set-back of the proposed townhouses along Graham, Wexford, and Maple Avenues introduces a complimentary use that is sympathetic to the heritage attributes and the surrounding residential neighbourhood. The predominantly masonry material palette of the proposed townhouses is also intended to be sympathetic to the surrounding neighbourhood, largely characterized by masonry-clad houses.

In response to Policy 3.4.3.7, the Site is atypical within the Established Historical Neighbourhood. The surrounding area consists predominantly of low-rise, low-density, residential dwellings, on modestly sized lots, fronting neighbourhood streets. Since 1924, the Site has differed from the surrounding low-rise, narrow-lot residential character to the east, south, and west, and low-rise main street commercial character along Main Street East to the north. Compared with its surroundings, the Site has accommodated greater height, higher intensity uses, a larger footprint, and a different proportion



of built to landscaped area than the typical surrounding residential and commercial lots. The Site fronts onto a major arterial road and does not directly abut lower-scale residential or commercial uses. The reference to garages and carports in policy 3.4.3.7 further indicates that the policy is directed towards development on typical single or semi-detached residential lots within the Established Historical Neighbourhood.

It is ERA's opinion that the intent of Policy 3.4.3.7 is to direct the design of new additions to achieve compatibility with existing buildings. The CDPs prepared by ERA, are intended to establish an approach that is compatible and complimentary to the retained heritage fabric and responsive to the unique nature of the Site. ERA will continue to provide design guidance as the project progresses, further ensuring compatibility with the 1924 School Building and surrounding Established Historical Neighbourhood.

In response to Policy 3.4.1.3, the proposed multi-residential buildings have been designed to be contextually appropriate through the predominant use of masonry materiality at the lower storeys (1-4), consistent with the 1924 School Building and much of the surrounding neighbourhood. The fenestration at these levels is characterized by punched openings as well as a consistent datum line that corresponds to the retained building's roofline, marked by a stepback and transition in materiality above the fourth storey. As indicated in the Planning Justification Report, the retained heritage building and proposed multi-residential buildings are both mid-rise forms, and fall within the established angular planes.

Further details of the design and articulation of the towers will be developed as the project moves forward. Compatibility with the retained 1924 School Building will be a principal consideration in the design development.

In response to Policy 3.4.2.1 (g), the proposed development seeks to conserve and protect of the cultural heritage resource by retaining and rehabilitating the highest priority areas of the Site, notably the full 1924 School Building, in the context of its intensification. Lower priority areas, which exhibit fewer attributes linked directly to the established heritage value of the Site, are proposed to be referenced in new construction, for example by siting new buildings in a manner that draws on the property's historic evolution while accommodating a transition down to the surrounding neighbourhood.



In response to Policy 3.4.3.7, the proposed development allows for intensification through:

- Retention and conversion of the 1924 School Building;
- Location of parking underground, and to the rear of the townhouses fronting onto Maple Avenue;
- Location of more intense uses on the interior of the Site, substantially set back from the principle facades of the 1924 School Building; and,
- Creation of landscaped front yards in front of the townhouses fronting onto Graham, Wexford, and Maple Avenues.

Analysis around the introduction of barrier-free access to the retained school building, per UHOP Policy 3.4.7.1, will be conducted during detailed design and submitted along with the Conservation Plan for the Site

As a next step, it is recommended that the Conservation Strategy include:

- A Conservation Plan to provide more detail on the proposed conservation scope of work, including interface between the existing structure and proposed development;
- An Interpretation that includes plaquing and commemorative design measures;
- A Documentation and Salvage Report that considers the reuse of salvaged material and interim artifact storage; and
- A Heritage Lighting Plan establishing a strategy for exterior lighting that is sympathetic to the retained building.



## 9 PUBLIC CONSULTATION

An on-Site public open house regarding the proposed development was held on Tuesday, March 7, 2023. The open house was attended by over 400 people. Information panels describing the heritage aspects of the proposed development were located in the second-floor foyer outside of the former auditorium. Representatives from ERA were available to discuss the heritage approach and answer questions. Frequently noted heritage-related comments from members of the public can be summarized as follows:

- The importance of heritage preservation to the plan;
- Support for retention of the original 1924 School Building; and
- Desire to see public use of the auditorium.

Members of the public were also able to provide their written comments on flip chart paper. These written comments generally expressed how members of the community valued the greenspace on the Site and their concern that the scale of the proposal will create too much density within the neighbourhoood.



### 10 CONCLUSION

The proposed development will conserve the original 1924 Delta Secondary School structure and grounds along Main Street East and along the east and west elevations of the conserved structure. The rehabilitation and adaptive reuse of the 1924 School Building will introduce a new and compatible residential use, while maintaining the cultural heritage value of the Site.

The 1948-50 and 1970 additions and rear grounds are proposed to be removed as part of the proposal, however the highest priority heritage attributes will be retained. A robust conservation scope of work will be applied to the exterior and interior of the retained 1924 School Building and its heritage attributes.

The location of new development to the rear of the 1924 School Building conserves the Site's visual prominence, while the siting of new buildings respects the beaux arts symmetry of the retained 1924 School Building. A sympathetic material palette, defined by the use of masonry on the proposed townhouses and lower stories of proposed multi-residential buildings is intended to be compatible with the retained heritage building and surrounding context. Design elements such as consistent datum lines and punched window openings, are further intended to achieve compatibility, and along with the proposed material palette are recommended to be further refined as the design process progresses. Further details of the design and articulation of the towers will be developed as the project moves forward. Compatibility with the retained 1924 School Building will be a principal consideration in the design development.

The removed 1948-50 additions will be referenced in the siting of new buildings on the Site. Additional opportunities for commemoration and interpretation strategies to tell the story of Delta Secondary School and the Delta East neighbourhood should be explored with the community, key stakeholders, the landowner and City Staff as the development process moves forward. Documentation and salvage strategies for material removed as part of the development should be explored.



### 11 PROJECT PERSONNEL

Philip Evans OAA, AAA, MRAIC, ICOMOS, CAHP is a principal at ERA and the founder of Culture of Outports and small. Over the course of 20 years working in the field of heritage conservation, he has led a wide range of conservation, adaptive reuse, design, and feasibility planning projects.

Ryan Love LEED AP, OAA is a senior associate at ERA. He received his Master of Architecture from the University of Toronto after completing an undergraduate degree in architectural studies and philosophy. He has been with the firm since 2010 and specializes in building and material conservation, adaptive reuse and new design.

Samantha Irvine JD, ICOMOS, CAHP is an associate with the heritage planning team at ERA, where she has overseen projects that impact culturally significant buildings, neighbourhoods and landscapes since 2015. She holds a BA in History and Sociology from McGill university (Great Distinction); MA degrees in Historical & Sustainable Architecture (NYU) and Sustainable Urbanism (Wales); and a JD from Queen's university. She is a member of the Ontario Bar Association and a former Fellow of Sustainable Urbanism with the Prince's Foundation in London, England.

**Kasper Koblauch MCIP, RPP** is a project manager and planner at ERA with over seven years of public and private-sector professional planning experience. He holds a Master of Planning from Toronto Metropolitan university (formerly Ryerson university).

Patrick Brown BURPI is a planner with the heritage team at ERA Architects. He holds a Bachelor of Urban and Regional Planning from Toronto Metropolitan university (formerly Ryerson university), as well as a diploma in Heritage Conservation from the Willowbank School of Restoration Arts.



## 12 CITED MATERIALS

## 12.1 Site Photographs

## **Building Elevations**

All photos by ERA in 2022, unless otherwise indicated.



North elevation, 1924 School Building.



1924 School Building, north elevation.



1924 School Building, east elevation.



1924 School Building, west elevation.



1924 School Building, north elevation tower.





East elevation - 1924 School Building (right) and 1948-50 Southeast Wing (left).



West elevation - 1924 School Building (left) and 1948-50 Southwest Wing (right).



West elevation - 1948-50 Southwest Wing (left) and 1948-50 South Centre Wing (right).



East elevation - 1948-50 South Centre Wing (left) and 1970 plumbing shop addition (right).



South elevation - 1948-50 South Wing and 1970 addition (near right).




South elevation - 1948-50 South Wing.



South elevation - 1948-50 South Wing.



### Interiors



Stairwell balustrade.



Stairway landing newel posts.



Stairway landing newel posts from below.



Upper stairway landing.





Front entrance and doorways.



Interior front entrance vestibule doorway.



Front entrance vestibule.



Front entrance lobby plaster ceiling.





Auditorium looking towards stage.



## 12.2 Context Photographs



Looking west down Main Street from the corner of Main Street and Huxley Avenue (ERA, 2022).



Looking northwest along Main Street from the intersection of Main Street and Graham Avenue (ERA, 2022).



Looking northwest from the corner of Graham Avenue and Maple Avenue (ERA, 2022).





Looking northwest along Main Street from the corner of Main street and Wexford Avenue (ERA, 2022).



Looking southeast along Wexford Avenue from the Site's Wexford frontage (ERA, 2022).



Looking north along Graham Avenue towards the Site from south of Maple Avenue (ERA, 2022).



#### 12.3 References

- City of Hamilton. (2013). Cultural Heritage Assessment Report on Delta Collegiate Institute/Delta Secondary School. Hamilton: Ontario.
- Ministry of Tourism Culture and Sport. (2006). Ontario Heritage Toolkit: Designating Heritage Properties. Queen's Press: Toronto.
- Ministry of Heritage, Sport, Tourism and Culture Industries. (2021). Update to Ontario Heritage Toolkit: Heritage Property Evaluation, A Guide to Identifying, Researching and Evaluating Heritage Properties in Ontario Communities [Draft]. Retrieved from chrome-extension://efaidnbmnnnibpcajpcglclefindmkaj/https://prod-environmental-registry.s3.amazonaws.com/2021-05/HPE\_FINAL%20DRAFT-compressed.pdf
- Hutton & Souter. (n.d.). Delta Collegiate. [Photograph of front facade, front entrance and auditorium]. (C 12-2-0-1, Container B-868, Barcode B230391), Archives of Ontario, North York.
- National Air Photo Library (1924, 1934, 1943, 1950). Greater Hamilton Area, from Caledonia to Vineland. [Aerial Images]. McMaster University Library. Retrieved from https://library.mcmaster. ca/maps/aerialphotos/index.html
- The Hamilton Spectator. (August 30, 1950). Untitled. [Photograph of south back wing], Hamilton Archives.
- Hutton & Souter. (May 1923). Plans of East End Collegiate Building for Board of Education, Hamilton, Ont. [Architectural Drawings]. (C 12-1-0-787, Container L-1224, Barcode B732604), Archives of Ontario, North York.
- Moffat Moffat & Kinoshita. (3 April 1970). Alterations & Additions to Delta Secondary School for the Board of Education for the City of Hamilton. (Architectural Drawings), Hamilton City Hall, Hamilton.
- Prack & Prack. "Alterations & Additions, Delta Secondary School for Board of Education, Hamilton, Ontario." 18 Aug. 1948. Hamilton City Hall.



## 13 APPENDICES



### APPENDIX A

BY-LAW 17-077 TO DESIGNATE LAND LOCATED AT 1284
MAIN STREET EAST, CITY OF HAMILTON AS PROPERTY
OF CULTURAL HERITAGE VALUE (2014)

Authority: Item 2, Planning and Economic

Development Committee Report 14-003 (PED14028). CM: February 26, 2014

Bill No. 077

#### CITY OF HAMILTON

#### BY-LAW NO. 14-077

#### To Designate:

#### LAND LOCATED AT 1284 MAIN STREET EAST, CITY OF HAMILTON

As Property of:

#### CULTURAL HERITAGE VALUE

WHEREAS the Council of the City of Hamilton did give notice of its intention to designate the property mentioned in section 1 of this by-law in accordance with subsection 29(3) of the Ontario Heritage Act, R.S.O. 1990, Chapter 0.18;

AND WHEREAS no notice of objection was served on the City Clerk as required by subsection 29(5) of the said Act;

AND WHEREAS it is desired to designate the property mentioned in section 1 of this by-law in accordance with clause 29(6) (a) of the said Act.

NOW THEREFORE the Council of the City of Hamilton enacts as follows:

- 1. The property located at 1284 Main Street East, Hamilton, Ontario and more particularly described in Schedule "A" hereto annexed and forming part of this by-law, is hereby designated as property of cultural heritage value.
- 2. The City Solicitor is hereby authorized and directed to cause a copy of this by-law, together with the statement of cultural heritage value or interest and description of heritage attributes set out in Schedule "B" hereto annexed and forming part of this by-law, to be registered against the property affected in the proper registry office.
- The City Clerk is hereby authorized and directed,
  - a. to cause a copy of this by-law, together with reasons for the designation, to be served on The Ontario Heritage Trust by personal service or by registered mail;

Page 2 of 7

b. to publish a notice of this by-law once in a newspaper having general circulation in the City of Hamilton.

PASSED this 9th day of April, 2014.

R. Bratina

Mayor

M. Gallagher

Acting City Clerk

Page 3 of 7

Schedule "A" To By-law No. 14-077

1284 Main Street East Hamilton, Ontario

PIN: 17239-0002 (LT)

Legal Description:

LTS 1, 2, 3, 4, 189, 190, 191, 192, 193, 194, 195, 196, 197, 198, 199 & 222, PL 512; PT LT 3, CON 3 BAR, AS IN BR23840, EXCEPT BL830; PT LT 3, CON 3 BAR, AS IN HA267995; CITY OF HAMILTON

Page 4 of 7

Schedule "B" To By-law No. 14-077

1284 Main Street East Hamilton, Ontario

# STATEMENT OF CULTURAL HERITAGE VALUE OR INTEREST AND DESCRIPTION OF HERITAGE ATTRIBUTES

#### Statement of Cultural Heritage Value or Interest

The property known as Delta Collegiate Institute when the school opened in 1924 and Delta Secondary School since it was enlarged in the 1948-50 additions is designated for its historical significance, architectural merit and important place in the Delta East neighbourhood.

Built in response to a surge in secondary school enrollment after the Province of Ontario had in 1921 raised the age of compulsory school attendance to 16 and had abolished school fees, Delta Collegiate Institute stands at a turning point in secondary school education. When Ontario Premier and Minister of Education G. Howard Ferguson opened Delta Collegiate Institute, it had become the second collegiate institute – the highest order of secondary school in Ontario in the 1920s – in all Wentworth County. After the destruction of Central Collegiate Institute by fire in 1946, Delta remained as the oldest surviving collegiate institute in the city.

The 1948-50 enlargement, which added technical and commercial programs to the school's academic curriculum, came immediately after the school board had recommended a system ending secondary schools specializing in academic, technical or commercial programs and offering instead a combined academic/technical/commercial school in each of the city's central, east, west and eventually, Mountain districts.

in 2013, Delta Secondary School is the oldest public secondary school still operating in the City of Hamilton.

Considered one of the finest secondary schools in Canada, Delta Collegiate Institute represented a major public investment in an area about to be developed as a working-class neighbourhood. It symbolizes the high social value placed on post-elementary education in the early twentieth century in Hamilton. Delta Secondary School still boasts handsome building elevations in Milton red rug brick and Tyndall limestone – the first such use of this stone building material in Hamilton and one of the first instances of its use in Ontario. The school also exhibits a formal front entrance made of the finest materials, a beautifully adorned central lobby, a large auditorium with

Page 5 of 7

proscenium arch at the stage and an upper tier of seating in its gallery, four cast-iron and marble stairways, a light-filled room atop the school's central tower where art classes were originally held, and other high-quality design elements.

The design of Delta Collegiate Institute by Hutton & Souter shows their mastery of the Modern Gothic style. Gordon Hutton and William Souter, whose partnership began in 1921, were appreciated for their scholastic work, having designed schools in Hamilton and other Ontario cities. Also in the Modern Gothic style, Gordon Hutton had designed Memorial Public School; and after Delta Collegiate Institute, Hutton & Souter designed Cathedral Roman Catholic High School. The Hutton & Souter firm rose to prominence in Hamilton in the early twentieth century, and is best-known for the Royal Connaught Hotel addition, Basilica of Christ the King and Dominion Public Building (John Sopinka Courthouse).

The 1948-50 additions to the school were designed by Prack & Prack, another important architectural firm in Hamilton. The firm is celebrated for the Lister Block, the Pigott Building, Westdale Collegiate Institute and for their many large industrial buildings in Hamilton, Toronto and elsewhere. With their extensive experience in industrial design, Prack & Prack were well positioned to venture into Modernism, an emerging style in the 1940s, for Delta Secondary School. Their additions are early illustrations of Modernism in Ontario.

Besides the many enduring architectural features from the 1923-24 building and from the 1948- 50 additions, the school grounds, which fill an entire city block and are laid out according to Beaux-Arts Classical principles, retain the "U"-shaped central walk to the formal entrance on Main Street East and the walks to the school's primary east and west entrances in the same locations as shown in the Hutton & Souter block plan of 1923. As well, the school is centred in the block; the school's central tower is on axis with Houghton Avenue North; and the front facade, with its central tower and end pavilions, is set back from Main Street East, identifying a special place in the townscape. Furthermore, the arched canopy at the northeast corner of Graham Avenue South and Maple Avenue, a recent addition to the school's grounds and an entrance to the community park, helps further in defining the importance of the school within the Delta East neighbourhood. Intended as an architectural point of interest in the east end of the Lower city, the school continues to be a landmark on Main Street East and a focal point in the Delta East neighbourhood.

#### Description of Heritage Attributes

The following elements give meaning to the cultural heritage value of Delta Collegiate Institute/ Delta Secondary School.

#### School Grounds

Heritage attributes of the school grounds include:

- the "U"-shaped central concrete walk to the formal entrance on Main Street East;
- the concrete walk from Wexford Avenue South to the school's east entrance;
- the concrete walk from Graham Avenue South to the school's west entrance:

Page 6 of 7

- the arched canopy at the northeast corner of Graham Avenue South and Maple Avenue;
- the time capsules in the front lawn;
- the open space of the front lawn and side yards, which provide views of the school's front facade (north elevation) and secondary facades (east and west elevations);
- the open space of the rear yard accessed by the public for park purposes; and,
- the east court between the south centre wing and southeast wing, and the west court between the south centre wing and southwest wing.

#### North Front Wing Exterior

Heritage attributes of the north front wing's exterior comprise:

- all features of the front facade (north elevation), including the central tower and its
  front entry porch and flag mast, the end pavilions and the bays between the central
  tower and end pavilions; and,
- all features of the secondary facades (east and west elevations).

In the front facade and secondary facades, the fenestration design is a heritage attribute; but the replacement window sash, that perpetuates the original design, and the vents where once were glass panes are dispensable. Those original windows surviving in the north front wing are heritage attributes.

#### South Centre Wing Exterior

The heritage attributes of the south centre wing's exterior are focussed on the wing's gable-roofed portion with its vent stack. They include both court-facing elevations.

#### Southeast and Southwest Wings Exterior

Heritage attributes of the exteriors of the southeast and southwest wings comprise:

- all features of the street-facing east elevation of the southeast wing, except for the one-storey addition from the 1970-72 renovations;
- all features of the street-facing west elevation of the southwest wing; and,
- the wings' court-facing elevations.

#### South Back Wing Exterior

Heritage attributes of the south back wing's exterior comprise all original features of the 1948-50 work on the south, east, west and north elevations but exclude work from the 1970-72 renovations. The banding applied at the top of the walls is also excluded. Interior of North Front Wing

Heritage attributes of the north front wing's interior include:

the front vestibule's doorways and vaulted plaster ceiling;

Page 7 of 7

- the front lobby's marble floor and baseboard, war memorial wall plaque, plaster cove ceiling executed in strapwork, and doorways to the east-west corridor and to the auditorium;
- all original features of the auditorium the raked floor, curving rows of seating, walls of ornamental plaster, the stage and its proscenium plaster arch, panelled and bracketed plaster ceiling, gallery and its columns and brackets, and flatheaded or pointed-arched entrances/exits;
- the ramped corridors running along the auditorium's outer east and west walls and beside the windowed walls of the south centre wing;
- the layout of the other corridors in the north front wing, the corridors' marble baseboard and the moulded wood casing to doors facing the corridors;
- the four cast-iron and marble stairways and the provision of natural light to them;
- the fenestration and open layout of the room atop the tower and the marble staircase leading to it; and,
- the pattern of original wood window trim in classrooms.

#### Interior of Southwest Wing

The wood-block floors in the woodworking rooms are heritage attributes.

## APPENDIX B

# CONDITION ASSESSMENT PREPARED BY ERA ARCHITECTS INC, DATED MAY, 2022



## **CONTENTS**

ASSESSMENT OF EXISTING CONDITION

1

#### PREPARED FOR:

New Horizons Development Group 3170 Harvester Rd #200 Burlington, ON L7N 3W8

#### PREPARED BY:

ERA Architects Inc. #600-625 Church Street Toronto, Ontario M4Y 2G1 416-963-4497

COVER PAGE: 1284 Main Street, ERA Architects



#### ASSESSMENT OF EXISTING CONDITION

ERA Architects was engaged in May 2022 to assess the condition of heritage elements with regard to the conservation and potential adaptive reuse of the property at 1284 Main Street East in Hamilton, Ontario, also known as the Delta Secondary School. The building is designated under Part IV of the Ontario Heritage Act. The intent of this investigation is to provide a detailed description and assessment of heritage elements, specifically items described in the Designation Bylaw passed by the City of Hamilton on April 9, 2014. The information provided herein is based on historical research and a limited visual inspection of the building from grade and 1924 roof levels. No destructive testing or selective removals were undertaken as part of this investigation. The roofs of the 1948-1972 additions were not accessed.

#### Exterior

North Front Wing

The North Front Wing, representing the portion of the building completed in 1924, is constructed of solid brick and stone masonry at the exterior walls, set into a concrete a nd steel structural frame that supports reinforced concrete floors. The backup wall behind the face brick and stone is comprised of 12" hollow clay tile. The exterior face brick entrance, parapet coping, and east, west and central towers. The rug face brick is in generally good condition, with only minimal spalling and chipping in evidence (Fig. 1 & Fig. 2) and minor concentrations of efflorescence predominantly near the wall base (Fig. 3 - Fig. 7). The efflorescence is consistently represented as a tide mark across the first several brick courses, most notably at the north and east elevations, and is likely a result of frequent snow buildup and leaching of soluble salts into the masonry. Mortar joints are slightly recessed from the brick face and in good condition generally, with localized erosion and loss of material occurring primarily near the base of the exterior walls (Fig. 8 - Fig. 10). Joints along the Tyndall limestone base and window sills are generally washed out. Select portions of the building appear to have been previously repointed, as evidenced by the change in appearance of the mortar joints near the top of walls (Fig. 11).

Stone elements on the exterior walls are generally in good condition, with only minor cracking and chipping in select areas (Fig. 12 - Fig. 14). Frequent staining, light surface pitting and occasional organic growth was observed at window sills (Fig. 15 - Fig. 17). A number of sills in the east and west parking lot areas have been overpainted (Fig. 18 - Fig. 20).

**DEFINITION OF TERMS** 

The building components were graded using the following assessment system:

**Good:** Normal result. Functioning as intended; normal deterioration observed; no maintenance anticipated within the next five years.

**Fair:** Functioning as intended; Normal deterioration and minor distress observed; maintenance will be required within the next three to five years to maintain functionality.

**Poor:** Not functioning as intended; significant deterioration and distress observed, maintenance and some repair required within the next year to restore functionality.

**Defective:** Not functioning as intended; significant deterioration and major distress observed.







Fig. 2. Example of minimal spalling.



Fig. 3. Example of efflorescence towards base of exterior.



Fig. 4. Example of efflorescence towards base of exterior.



Fig. 5. Example of efflorescence towards base of exterior.



Fig. 6. Example of efflorescence towards base of exterior.



Fig. 7. Example of efflorescence towards base of exterior.



Fig. 8. Recessed mortar joints between stone and brick.





Fig. 9. Recessed mortarjoints.



Fig. 10. Recessed mortar joints.



Fig. 11. Evidence of repointing in the lighter areas of brick.



Fig. 12. Example of stone cracking.



Fig. 13. Areas of minor stone chipping surrounding window.



Fig. 14. Example of stone cracking.



Fig. 15. Example of stone staining, holes and rust.



Fig. 16. Significant stone staining and organic growth.



The front entrance features a pointed archway and decorative surround flanked by gabled pilaster elements. Joints have typically eroded in this area (Fig. 21), with moderate pitting and loss of detail observed in areas around the archway (Fig. 22). Large cracks have formed at the base of both pilasters, with complete fracture and loss of material on the west side (Fig. 23 - Fig. 25). The stone front steps are generally worn, with moderate surface pitting, staining and organic growth noted throughout (Fig. 26). A section of missing stone on the west pilaster was observed, which is indicative of a previous patch repair held in place with mechanical fixings still embedded in the stone (Fig. 27). There is significant ivy overgrowth on the west side of the tower, which impeded most observation of the underlying masonry at the time of inspection (Fig. 28). In the areas that were visible, joints appear to be generally washed out (Fig. 29).



Fig. 18. Example of overpainting on exterior sills.



Fig. 19. Example of overpainting on exterior sills.



Fig. 17. Significant stone staining and organic growth.



Fig. 20. Example of overpainting on exterior sills.



Fig. 21. Eroded stone joints & organic growth.





Fig. 22. Moderate pitting and loss of detail in stone arch.





Fig. 23. Large cracks at base of pilasters.



Fig. 27. Evidence of patch repair damage to stone.



Fig. 24. Large cracks at base of pilasters.



Fig. 28. Growth on the tower impeded proper inspection.



Fig. 25. Large cracks at base of pilasters.



Fig. 29. Washed out joints are visible behind growth.



Overall, the decorative stone carved elements at the upper portion of the central tower and east and west facades, appear to be in a good state of repair (Fig. 30 - Fig. 32). An unsympathetic joint sealant was used to point the east facing stone window surrounds of the central tower (Fig. 33).

The rib vaulted entrance stair is in fair to good condition overall, with most ceiling and wall elements intact – particularly towards the top of the stair. There is some local deterioration of the stucco coating and rib elements lower down at the outer wall, notably around the upper half of the stone archway (Fig. 34 & Fig. 35). These areas appear to have suffered extensive wetting leading to corrosion and rust-jacking of the expanded metal lath, as well as localized failure of the stucco from freeze-thaw damage. There is general soiling of finish surfaces throughout, primarily from dirt and pigeon droppings (Fig. 36 & Fig. 37). Metal handrails are not original but remain serviceable.



Fig. 30. Damage and staining to steps.



Fig. 31. Evidence of patch repair damage to stone.



Fig. 32. Growth on the tower impeded proper inspection.



Fig. 33. Washed out joints are visible behind growth.





Fig. 34. Local deterioration to to stucco and rib elements.



Fig. 35. Local deterioration to to stucco and rib elements.



Fig. 36. Soiling at base and floor.

Marble veneer wall panels are in good condition, with some local deterioration and a missing piece on the north face (Fig. 38). Graffiti markings were noted at the west side of the upper landing. Most wall joints have opened and are in need of repointing. A central pendant light fixture was operational at the time of inspection and appears to be in good condition with general soiling evident on the outer surfaces (Fig. 39). Marble steps appear in fair to good condition, with moderate surface wear and occasional vertical cracking found on individual risers.



Fig. 37. Soiling at base and floor.



Fig. 38. Missing piece of marble veneer.



Fig. 39. Minimal soiling on outer surface of pendant light.

Most of the original windows in the North Front Wing have been replaced with new metal clad vinyl sash windows with insulated glazing units, fabricated to approximate the original appearance. The replacement glass has a reflective low-e coating and strong greenish tint. The windows appear to have been installed in 2004 and are in good condition generally, with no visible signs of condensation, damage or disrepair. Caulking at the brick moulds ranges from fair to good condition overall, with some areas exhibiting light crazing and debonding at the Tyndall stone (Fig. 40). The upper row of trefoil arched openings near the top of the central tower features the original glazing, which appears to be in good condition (Fig. 41 & Fig. 42).





Fig. 43. Cast in place concrete base wall.



Fig. 40. Debonding between stone and caulking.





Fig. 41. Trefoil arched openings with original glazing.



Fig. 45. Unsympathetic brick replacement.



#### South Centre Wing Courtyards

Courtyard walls are comprised of smooth faced red brick laid in stretcher bond, with Tyndall limestone elements at the ground floor windows and parapet coping. There is a cast stone band course above the ground floor windows on the north wall, and the wall base consists of cast in place concrete (Fig. 43). Upper floor windows in the courtyards feature cast stone sills (Fig. 44). In the east courtyard, there has been extensive brick replacement on the north wall using an unsympathetic substitute brick (Fig. 45). This brick has also been used to infill the original clerestory windows of the east upper wall of the auditorium (Fig. 46). There is severe efflorescence with occasional spalling on the lower portion of the wall (Fig. 47 & Fig. 48), which is indicative of previous water ingress at the window jambs and sills. Flashing has been added to shed water from the headers of the first floor windows (Fig. 49 & Fig. 50), and PVC downspouts have been added at both lower and upper roofs (Fig. 51). There is a displacement in the upper downspout, which has led to failure of the water management system at this location. Noticeable staining and organic growth around the roof drain is indicative of excess water and inadequate drain capacity. There is significant vegetal overgrowth at the base of the north wall (Fig. 52).



Fig. 47. Severe efflorescence and some spalling.



Fig. 48. Severe efflorescence and some spalling.



Fig. 49. Added flashings over first floor windows.



Fig. 46. Brick infill of pre-existing clerestory.



Fig. 50. Added flashings over first floor windows.





Fig. 51. Added flashings and PVC downspout.



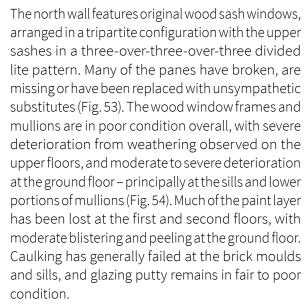
Fig. 52. Vegetal growth at base of north wall.



Fig. 53. Unsympathetic window replacements



Fig. 54. Large cracks at base of pilasters.



The adjacent walls enclosing the auditorium corridor feature eight original steel factory glazed windows, arranged in a grid pattern with operable casements on the ground floor. Many of the individual lites have been replaced as part of a previous repair and maintenance program (Fig. 55 & Fig. 56). The steel frames have been overpainted several times making it difficult to assess the condition of the underlying steel (Fig. 57). Occasional corrosion blooms were observed on the exterior frame, suggesting light to moderate corrosion of the steel substrate beneath the paint layer. Further testing will be required to confirm this. Caulking joints around the windows have generally cracked and have completely failed at the sills (Fig. 58).



Fig. 55. Infilled window lite.





Fig. 56. Replaced window lites.



Fig. 57. Overpainting of steel frames.



Fig. 58. Failed caulking joints at window sills.



Fig. 59. Pitting, staining and organic growth on parapet.



Fig. 60. Pitting, staining and organic growth on parapet.



Fig. 63. Pitting, staining and organic growth on parapet.



Fig. 61. Failed mortar joint.



Fig. 62. Replaced mortar joint.



#### Parapets

Moderate to severe surface pitting of the Tyndall coping stones was generally noted, with some areas exhibiting staining and organic growth (Fig. 59 - Fig. 61). Some older joint sealants at the coping stones and parapet wall flashing have generally reached the end of their service life (Fig. 62), while more recently applied sealants appear to be performing adequately (Fig. 63 & Fig. 64) with only a few areas exhibiting visible signs of stress and related degradation (Fig. 65 & Fig. 66). The smooth-faced brickwork ranges from good to poor condition generally, with some sections exhibiting varying degrees of spalling and surficial loss (Fig. 67 - Fig. 70). Mortar joints are in fair condition overall, with occasional erosion and loss of material (Fig. 69 & Fig. 71). Other sections of the parapet wall have cracked along joints (Fig. 72). Some previous spalls and open joints have been patched with an incompatible cement (Fig. 70, Fig. 73- Fig. 76).



Fig. 64. Replaced mortar joint.



Fig. 65. Area of stone degradation.



Fig. 66. Area of stone degradation and chipping



Fig. 67. Evidence of spalled brick and Incompatible repairs.



Fig. 68. Chips and spalled brick.



Fig. 69. Spalled brick and loss of mortar joints.





Fig. 70. Brick and mortar failure underneath parapet stone.



Fig. 71. Significant lose of mortar joints.



Fig. 72. Mortar cracking between bricks.



Fig. 73. Incompatible spall repair.



Fig. 74. Incompatible spall repair.



Fig. 75. Incompatible brick replacement (left).



Fig. 76. Incompatible brick replacements.



#### **Exterior Doors**

The north entrance doors are original and appear to be in fair condition generally, with some surface scratching present on the exterior facing stiles and bottom rails through repeated use and vandalism (Fig. 77 - Fig. 79). The exterior clear coat over the stain has begun to degrade, as evidenced by the general presence of crazing (Fig. 80 & Fig. 81). The top transom windows are in good condition, with original glass still present and few signs of disrepair aside from bird droppings along the sill line (Fig. 82). One small section of the moulding on the east transom has broken away (Fig. 83). Door hardware appears to be original, and glazing inserts have been previously replaced with wired safety glass (Fig. 84).

The east facing exterior wood doors are original and remain in fair condition. Two of the transom lites have been replaced with acrylic substitutes (Fig. 85). The glazing insert on the left has been previously replaced with wired safety glass, while the right insert has been boarded up with plywood (Fig. 86 - Fig. 87). One original bronze handset remains intact, while the other has been replaced with a steel pull plate (Fig. 88). Wood surfaces have been painted and are showing signs of moderate wear through repeated use, with previous red paint layers showing through in several spots (Fig. 88). Further paint deterioration has occurred at and around the inset panels and bottom rails (Fig. 89 - Fig. 91). Weatherstripping is not original and appears to be in serviceable condition. There is a small section at the corner of the left lower panel moulding that has separated and is being held in place with a machine screw (Fig. 92).

The west facing exterior doors and frames are not original and have been replaced with hollow metal doors (Fig. 93).



Fig. 77. Surface scratching of northern entrance door.



Fig. 78. Surface scratching of northern entrance door.



Fig. 79. Surface scratching of northern entrance door.



Fig. 80. Crazing of wood coating.





Fig. 81. Crazing of wood coating.



Fig. 82. Bird droppings on otherwise intact transom.



Fig. 83. Broken section of moulding below transom.



Fig. 84. Original door hardware.



Fig. 85. Replaced transom lites.



Fig. 86. Plywood pane infill.



Fig. 87. Wired safety glass panel infill.



Fig. 88. One original handset and one replaced push plate.





Fig. 89. Paint deterioration.



Fig. 90. Paint deterioration.



Fig. 91. Paint deterioration.



Fig. 92. Separated moulding attached via screw.

#### Interior

The main lobby and vestibule spaces are in good condition with most finishes, including plaster ceiling elements, original wood doors and marble flooring, intact and exhibiting only minimal signs of surface wear on the floor and doors (Fig. 94 - Fig. 97). The existing pendant lights in the lobby and vestibule are not original. Further destructive work is needed to confirm that the original wood paneling was removed as part of the 1970s renovations (Fig. 98).

The auditorium space has gone through previous alterations but still features the original plaster ceiling, proscenium arch and wall elements, decorative plaster faced columns, carved wood doors and door surrounds (Fig. 99 - Fig. 101). All original remaining features are in an good state of repair, with only light surface wear observed. Original clerestory steel windows have been infilled and replaced with acoustic panels (Fig. 102). The corridors at either side of the auditorium are in fair condition, also having gone through previous renovations. The wood double doors originally at either end of both corridors have been removed. It is unknown if the original ceiling finishes are intact behind the suspended ceiling panels. Prolonged moisture damage is evident along the exterior wall and has left much of the paint coating and plasterwork in a general state of disrepair (Fig. 103). Damage ranges from light crazing and blistering to severe flaking and widespread loss of paint.



Fig. 93. Replaced double doors.





Fig. 94. Main lobby plaster ceiling.



Fig. 95. Main lobby original wood doors.



Fig. 96. Main lobby original wood doors.



Fig. 97. Main lobby surface wear.



Fig. 98. Obscured wood paneling.



Fig. 99. Auditorium interior with original door surrounds.



Fig. 100. Auditorium interior with original door surrounds.





Fig. 101. Auditorium door surround detail.



Fig. 102. Infilled windows.



Fig. 103. Moisture damage to plaster and paint



Fig. 104. Moisture damage to plaster and paint.

Where the primer coat has broken away, there is visible staining of the substrate and occasional crystallized salt formations (Fig. 104).

The original stairwells are in a good state of repair, with light to moderate surface wear observed throughout. There is minor flaking and scratching of paint on the metal railings, stringers and newel components (Fig. 105), and some corrosion of the metalwork at the bottom of the west stair (Fig. 106). The original marble landing, treads and risers are in good condition with no visible signs of disrepair (Fig. 107).

The alumni room, which is situated at the top level of the central tower, is generally in a poor state of repair due to the infiltration of moisture at the windows and roof. An opening above the west A/C unit has led to the entry of birds and rodents, leading to general soiling of the carpet. There is general flaking and blistering of paint at the window mullions, sills, jambs and headers, and some lower sections of the concrete have failed locally due to thermal expansion and corrosion of the expanded metal lath (Fig. 108 & Fig. 109). Above the windows, the concrete structure is partially visible. In the areas exposed, reinforcing bars have corroded, leading to cracking and delamination of the cement finish coat (Fig. 110). The ceiling of the room has been overlaid with tiles, which are adhered to a flat plaster substrate, presumably the original ceiling finish. In one location, the plaster has fallen away exposing the board-formed concrete roof deck (Fig. 111).



Fig. 105. Minor flaking on railings.





Fig. 106. Corrosion at base of west stair.



Fig. 107. Original marble stairs in good condition.



Fig. 108. Failed concrete sill.



Fig. 109. Failed concrete sill.



Fig. 110. Deteriorated cement finish.



Fig. 111. Missing ceiling tiles and exposed roof deck.



Fig. 112. Deteriorated wooden sills.



Fig. 113. Original trefoil glazed openings.



Interior wood sills have generally deteriorated near the windows (Fig. 112). The trefoil arched single glazed openings above the window appear to be original and intact (Fig. 113). Below these openings, fixed vinyl replacement windows have been installed.

#### South Centre and Back Wing Additions

The exterior rug brickwork appears to be in good condition on all elevations, with general soiling and streaking from dirt buildup and water runoff. Mortar joints appear to have been extensively repointed at the west parapet, as evidenced by the change in mortar colour. Parapets on the South Back Wing have been overclad with metal siding (Fig. 114). Stone window surrounds, belt course, base and coping elements are in good condition overall, with minor instances of chipping and cracking. There is general soiling and staining of the stone, notably at the copings, sills and wall bases. Stone joints have generally eroded and are in need of repointing. There is significant vegetal overgrowth present at the base of the west and south walls of the South Back Wing (Fig. 114). Steel sash windows range from fair to poor condition generally, with many of the clear glass lites having been replaced or infilled (Fig. 115). Paint coatings and sealants have generally deteriorated at the frames, particularly at the sills.

Interiors are in a good state of repair generally, having gone through previous renovations. Ceilings have been overclad with suspended acoustic tile, and floors consist of mastic tile. It is unclear if the mastic tiles are original or a later replacement. The wood shop consists of a 2 in. thick wood block floor over a concrete slab. The block floor is generally intact and in good condition, with moderate to heavy surface wear throughout and a few areas patched with concrete (Fig. 116 & Fig. 117).



Fig. 114. South Back Wing facade.



Fig. 115. Infilled window panes



Fig. 116. Block flooring concrete patches.



Fig. 117. Block flooring concrete patches.



#### CONSERVATION STRATEGY

The conservation strategy for the site includes full retention of the original 1924 Hutton & Souter building footprint, including the North Front Wing and South Centre Wing (auditorium). The full three-dimensional form of the 1924 building will be retained, maintaining continuity of the existing Main streetscape and ensuring that the heritage resource remains legible as an early-twentieth century contextual landmark that has been altered through adaptive reuse for residential purposes. Rear additions dating from 1948-1972 will be removed and rear walls reconstructed as a contemporary interface with the new development to the south. Existing building setbacks, rooflines, and relationships to grade will be maintained.

An outline of the conservation strategy for 1284 Main Street is as follows:

- Retain 1924 building in full, maintaining its legibility as a threedimensional structure and the continuity of the existing streetscape;
- Remove rear additions dating from 1948-1972 and reconstruct rear elevation as a contemporary interface between the existing building and new development to the south;
- Proposed exterior conservation work includes: window upgrades; masonry and stucco repairs; masonry cleaning and selective repointing; roofing and flashing replacement, structural repairs to concrete; door and woodwork repair, rehabilitation and repainting;
- Proposed interior conservation work includes:
- o Restore and rehabilitate front entrance vestibule, lobby, alumni and auditorium spaces to support new residential and amenity uses;
- o Stair upgrades to meet current building code requirements, repair and repainting of metalwork.



#### APPENDIX C

## CONSERVATION DESIGN PARAMETERS PREPARED BY ERA ARCHITECTS INC, DATED SEPTEMBER, 2022



## **BACKGROUND**

The Site is located at 1284 Main Street East in Hamilton and contains the former Delta Secondary School.

The Site is designated under Part IV of the Ontario Heritage Act, through City of Hamilton By-law No. 14-077.

The Site is bounded by Main Street to the north, a traditional commercial main street with low-rise buildings and uses. Low-rise residential house-form buildings surround the Site to the east, west, and south.



Subject site highlighted in blue.



The Conservation Design Parameters are heritage-driven urban-design directives intended to guide the conservation of value on site while addressing the site's urban context and achieving its planning goals.

- A
- Highlight the retained original historic building
- B
- Site new buildings in response to the school's historic evolution
- C
- Form new massing to respond to and respect the historic building and the surrounding neighbourhood
- D
- Draw on a sympathetic material palette
- Ε
- Offer a meaningful contribution to the public realm through landscaping and adaptive reuse

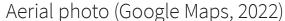


# A

#### Highlight the retained original historic building

• Develop the site in a manner that preserves and celebrates the original (1924) Delta Secondary School building and front lawn as an important East Hamilton Landmark.







North Elevation (Google Maps, 2022)

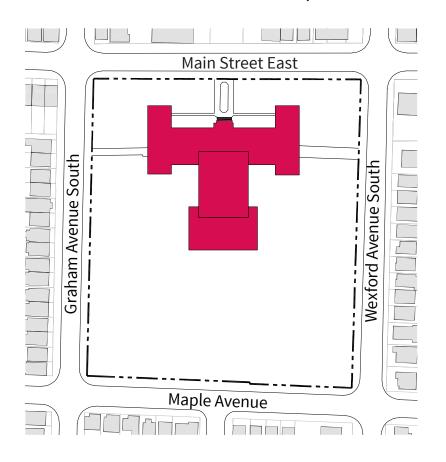


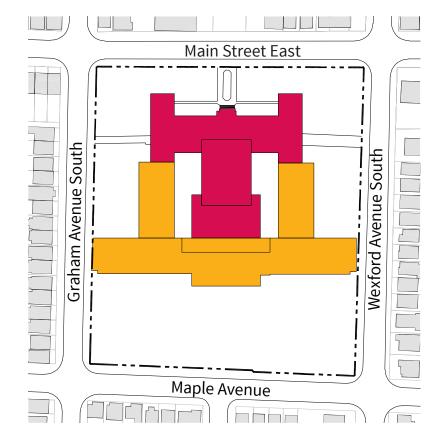
В

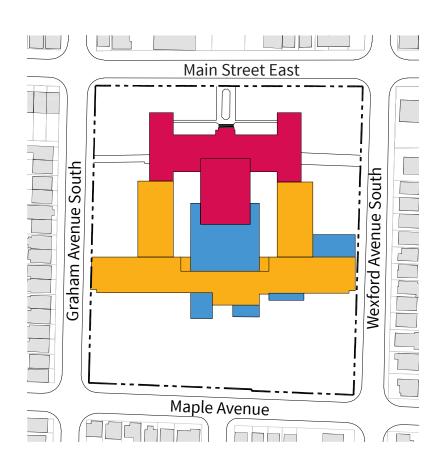
#### Site new buildings in response to the school's historic evolution

• Reference the orientation and footprint of historic buildings and additions

#### Evolution of the Site (1924 - 1972)







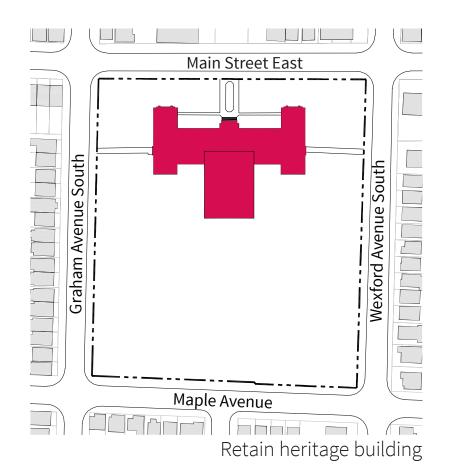




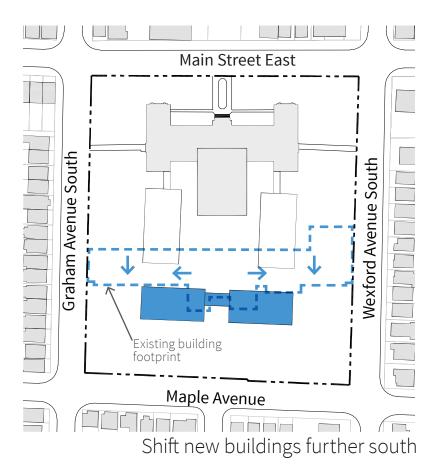
## B

#### Site new buildings in response to the school's historic evolution

- Retain existing heritage building
- Shift new buildings away from retained building while referencing historic footprint
- Push new buildings inward to open space around perimeter for transition to low-scale buildings
- Working from historic footprints, shift new buildings south









## B

#### Site new buildings in response to the school's historic evolution

- Create additional space in-between new buildings to allow for open space, access, and circulation
- Design new low-rise residential buildings along the Site's perimeter to be compatible, and sympathetic to, surrounding houses
- Maintain the existing street rhythm and character, typified by vegetated boulevards and absence of integrated garages





Typical 1-storey built form adjacent to subject site; 24-28 Graham Ave. S. (Google Maps, 2022)



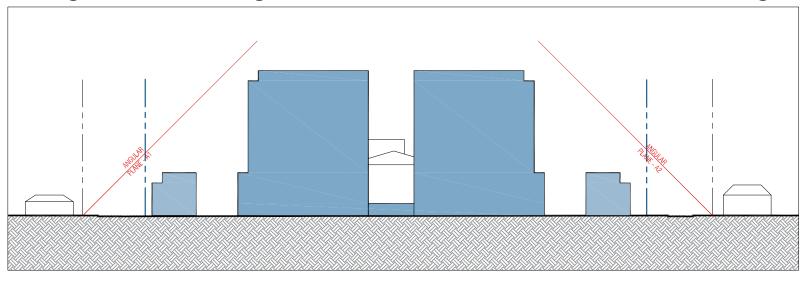
Typical 2.5-storey built form adjacent to subject site; 35-41 Wexford Ave. S. (Google Maps, 2022)

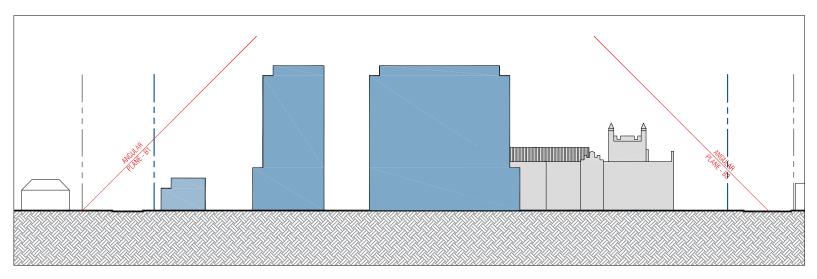




# Form new massing to respond to and respect the historic building and the surrounding neighbourhood

- Step-down and transition massing to the historic building and the surrounding houses on Wexford, Maple, and Graham Avenues
- Mitigate the new heights with the character of the historic building on site and surrounding buildings









#### Draw on a sympathetic material palette

• Reference historic materials and datum lines of the original school and historic additions in the design of new multi-residential buildings



Continuous datum line across existing building and additions (Google Maps, 2022)





### Draw on a sympathetic material palette

• Reference historic materials and datum lines of the original school and historic additions in the design of new multi-residential buildings



Precedent - Existing masonry building with contemporary infill - Stinson School Lofts (ICON Architects)



Precedent - Datum lines on 556 Yonge St, Toronto (ERA, 2022)





### Draw on a sympathetic material palette

• Explore a material palette referencing the varied masonry of the surrounding houses in the design of new low-rise residential



Precedent - Contemporary townhouses reference varied masonry material palette (superkul architects, Harbord Towns, Toronto)




Precedent - Contemporary townhouses reference varied masonry material palette (TACT Architecture, Riverdale Towns, Toronto)





#### Offer a meaningful contribution to the public realm through landscaping and adaptive reuse

- Preserve and enhance the historic setback on Main Street as a new parkland area
- Provide a series of landscaped paths responding to the original Beaux Arts vision
- Provide a new landscaped courtyard area behind the historic original building
- Provide tree-lined entrances into the Site



Precedents - Beaux Arts cultural heritage landscape





#### Offer a meaningful contribution to the public realm through landscaping and adaptive reuse

- Adapt the historic auditorium as a new public-facing amenity
- Preserve existing landscape commemorative features
- Commemorate use of the Site as a community institution



Precedent - Toronto Music Gardens outdoor auditorium (BlogTO, 2020)





Commemorative features on site (ERA, 2022)



## SUMMARY OF CONSERVATION DESIGN PARAMETERS

#### A. Highlight the retained original historic building

• Develop the site in a manner that preserves and celebrates the original (1924) Delta Secondary School Building and front lawn as an important East Hamilton Landmark.

## B. Site new buildings in response to the school's historic evolution

- Reference the orientation and footprint of historic buildings and additions
- Retain existing heritage building
- Expand new buildings away from retained building while referencing historic footprint
- Push new buildings inward to open space around perimeter for transition to low-scale buildings
- Working from historic footprints, shift new buildings south
- Create additional space in-between new buildings to allow for open space, access, and circulation

- Design new low-rise residential buildings along the Site's perimeter to be compatible, and sympathetic to, surrounding houses
- Maintain the existing street rhythm and character, typified by vegetated boulevards and absence of integrated garages
- C. Form new massing to respond to and respect the historic building and the surrounding neighbourhood
- Step-down and transition massing to the historic building and the surrounding houses on Wexford, Maple, and Graham Avenues
- Mitigate the new heights with the character of the historic building on site and surrounding buildings



### SUMMARY OF CONSERVATION DESIGN PARAMETERS

#### D. Draw on a sympathetic material palette

- Reference historic materials and datum lines of the original school and historic additions in the design of new multiresidential buildings
- Reference historic materials and datum lines of the original school and historic additions in the design of new multiresidential buildings
- Explore a material palette referencing the varied masonry of the surrounding houses in the design of new low-rise residential

## E. Offer a meaningful contribution to the public realm through landscaping and adaptive reuse

- Preserve and enhance the historic setback on Main Street as a new parkland area
- Provide a series of landscaped paths responding to the original Beaux Arts vision
- Provide a new landscaped courtyard area behind the historic original building
- Provide tree-lined entrances into the Site
- Adapt the historic auditorium as a new public-facing amenity
- Preserve existing landscape commemorative features
- Commemorate use of the Site as a community institution

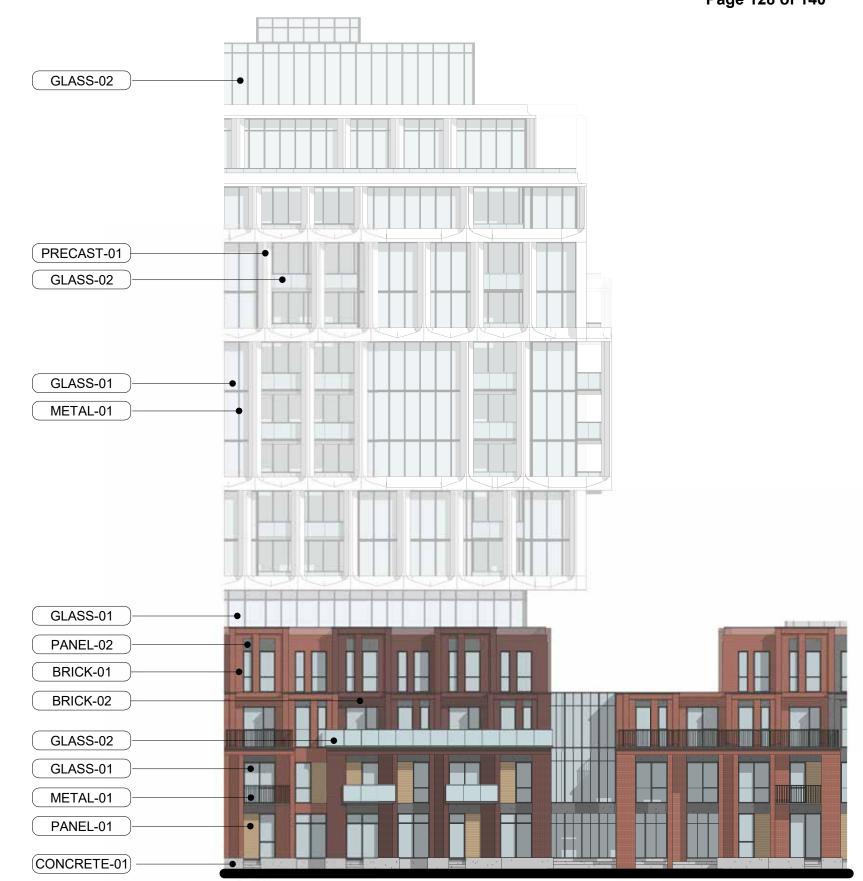


#### APPENDIX D

## MATERIAL CHART PREPARED BY GRAZIANI & CORAZZA ARCHITECTS INC, DATED MAY 19, 2023

#### **GRAZIANI + CORAZZA ARCHITECTS** 1939.21 DELTA SECONDARY SCHOOL MATERIAL CHART

ITEM	TAG	PICTURE	PRODUCT INFO
PRECAST FAÇADE ELEMENTS	PRECAST-01		GFRC Glass Fiber Reinforced Concrete Color White
MASONRY	BRICK-01		MASONRY, shades of red, brown and grey, or Approved Equal
MASONRY	BRICK-02		MASONRY, shades of dark red, dark brown and black or Approved Equal
ELEVATION PANELS	PANEL-01		Aluminium elevation panels with wood imitation finish or Approved Equal
ELEVATION PANELS	PANEL-02		Fiber cement or other composite panels, shades of grey and dark grey or Approved Equal
FOUNDATION	CONCRETE-01		Concrete Cast in Place Color Light Grey
VISION GLASING	GLASS-01		
RAILING	GLASS-02		
MULLIONS RAILING FLASHING	METAL-01		Metal Color Black



### Appendix "C" to Report PED23224 PAPଗୁଡ଼ି 129 of 140

Fiber cement panel or other composuite panels,
Color white / off-white / light grey

#### PANEL -04

Aluminium elevation panels Color Dark grey / almost black

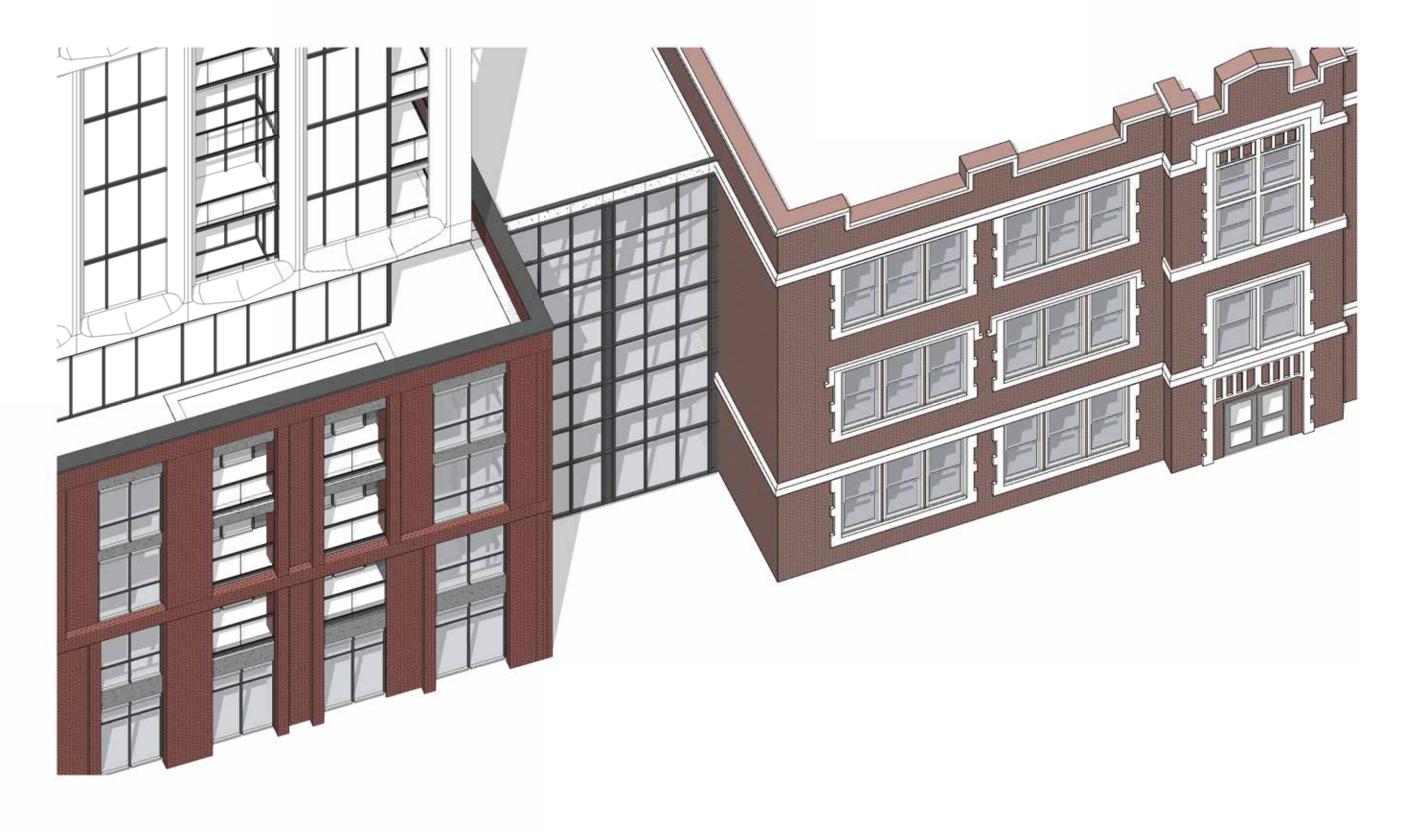
#### MULLIONS

Aluminium mullion Color Dark grey / almost black

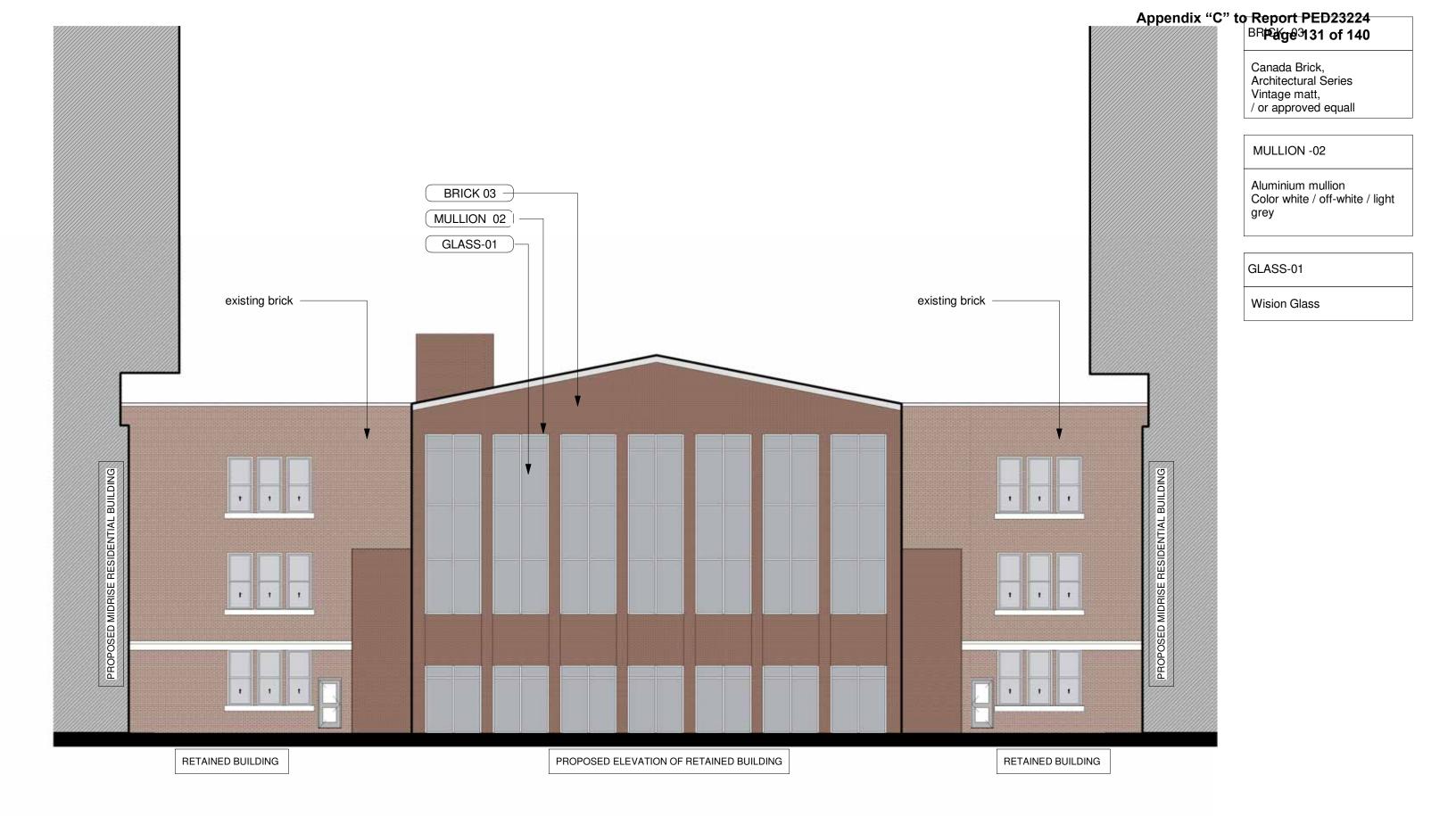
#### GLASS-01

Wision Glass













#### APPENDIX E

ARCHITECTURAL DRAWINGS PREPARED BY GRAZIANI & CORAZZA ARCHITECTS INC, DATED NOVEMBER 14, 2022

#### APPENDIX F

## COMPARISON OF HERITAGE ATTRIBUTES TO 2014 ANALYSIS UNDER ONTARIO REGULATION 9/06

Appendix F: Designation By-law Attributes and Ontario Regulation 9/06 Criteria

Designation By-law Attributes	2014 9/06 Evaluation Criteria
School Grounds	
"U"-shaped central concrete walk to the formal entrance on Main Street East	Criteria 8 (formerly 3(ii)): contextual value because it is physically, functionally, visually or historically linked to its surroundings.
Concrete walk from Wexford Avenue South to the school's east entrance	Criteria 8 (formerly 3(ii)): contextual value because it is physically, functionally, visually or historically linked to its surroundings.
Concrete walk from Graham Avenue South to the school's west entrance	Criteria 8 (formerly 3(ii)): contextual value because it is physically, functionally, visually or historically linked to its surroundings.
Arched canopy at the northeast corner of Graham Avenue South and Maple Avenue	Criteria 8 (formerly 3(ii)): contextual value because it is physically, functionally, visually or historically linked to its surroundings.
Time capsules in the front lawn	None
Open space of the front lawn and side yards, which provide views of the school's front facade (north elevation) and secondary facades (east and west elevations)	Criteria 8 (formerly 3(ii)): contextual value because it is physically, functionally, visually or historically linked to its surroundings.
Open space of the rear yard accessed by the public for park purposes	None
East court between the south centre wing and southeast wing, and the west court between The south centre wing and southwest wing	None



#### North Front Wing Exterior

All features of the front facade (north elevation), including the central tower and its front entry porch and flag mast, the end pavilions and the bays between the central tower and end pavilions

Criteria 1 (formerly 1(i)): design value or physical value because it is a rare, unique, representative or early example of a style, type, expression, material or construction method.

Criteria 2 (formerly 1(ii): design value or physical value because it displays a high degree of craftsmanship or artistic merit.

Criteria 4 (formerly 2(i)): historical value or associative value because it has direct associations with a theme, event, belief, person, activity, organization or institution that is significant to a community.

Criteria 5 (formerly 2(ii): historical value or associative value because it yields, or has the potential to yield, information that contributes to an understanding of a community or culture.

Criteria 6 (formerly 2(iii)): historical or associative value because it demonstrates or reflects the work or ideas of an architect, artist, builder, designer or theorist who is significant to a community.

Criteria 7 (formerly 3(i)): contextual value because it is important in defining, maintaining or supporting the character of an area.

Criteria 8 (formerly 3(ii)): contextual value because it is physically, functionally, visually or historically linked to its surroundings.

Criteria 9 (formerly 3(iii)): contextual value because it is a landmark.



All features of the secondary facades (east and west elevations)	All criteria listed in previous row
South Centre Wing Exterior	
Gable-roofed portion with vent stack and court-facing elevations	None
Southeast and Southwest Wings Exterior	
Features of the street-facing east elevation of the southeast wing, except for the one-storey addition from the 1970-72 renovations	Criteria 1 (formerly 1(i)): design value or physical value because it is a rare, unique, representative or early example of a style, type, expression, material or construction method.
	Criteria 5 (formerly 2(ii): historical value or associative value because it yields, or has the potential to yield, information that contributes to an understanding of a community or culture.
	Criteria 6 (formerly 2(iii)): historical or associative value because it demonstrates or reflects the work or ideas of an architect, artist, builder, designer or theorist who is significant to a community.
All features of the street-facing west elevation of the southwest wing	All criteria listed in previous row
Both court-facing elevations	All criteria listed in previous row



South Back Wing Exterior	
Heritage attributes of the south back wing's exterior comprise all original features of the 1948-50 work on the south, east, west and north elevations but exclude work from the 1970-72 renovations. The banding applied at the	Criteria 1 (formerly 1(i)): design value or physical value because it is a rare, unique, representative or early example of a style, type, expression, material or construction method.
top of the walls is also excluded	Criteria 5 (formerly 2(ii): historical value or associative value because it yields, or has the potential to yield, information that contributes to an understanding of a community or culture.
	Criteria 6 (formerly 2(iii)): historical or associative value because it demonstrates or reflects the work or ideas of an architect, artist, builder, designer or theorist who is significant to a community.
North Front Wing Interior	
Front vestibule's doorways and vaulted plaster ceiling	Criteria 5 (formerly 2(ii): historical value or associative value because it yields, or has the potential to yield, information that contributes to an understanding of a community or culture.
	Criteria 6 (formerly 2(iii)): historical or associative value because it demonstrates or reflects the work or ideas of an architect, artist, builder, designer or theorist who is significant to a community.
Front lobby's marble floor and baseboard, war memorial wall plaque, plaster cove ceiling executed in strapwork, and doorways to the east-west corridor and to the auditorium	All criteria listed in previous row
All original features of the auditorium - the raked floor*, curving rows of seating*, walls of ornamental plaster, the stage and its proscenium plaster arch, panelled and bracketed plaster ceiling, gallery and its columns and brackets, and flatheaded or pointed-arched entrances/exits	All criteria listed in previous row
Ramped corridors running along the auditorium's outer east and west walls and beside the windowed walls of the south centre wing	None



Layout of the other corridors in the north front wing	None
Corridors' marble baseboard and the moulded wood casing to doors facing the corridors	None
*Four fraktimp and marklestring as and the provision of natural light to them	Criteria 2 (formerly 1(ii): design value or physical value because it displays a high degree of craftsmanship or artistic merit.
Fenestration and open layout of the room atop the tower and the marble staircase leading to it	Criteria 2 (formerly 1(ii)*: design value or physical value because it displays a high degree of craftsmanship or artistic merit.
Pattern of original wood window trim in classrooms	None
Southwest Wing Interior	
Wood-block floors in the woodworking rooms are heritage attributes	None



Appendix "C" to Report PED23224 Page 140 of 140