Schedule "1"

DRAFT Urban Hamilton Official Plan Amendment No. X

The following text, together with:

Appendix "A"	Volume 1: Schedule E-1 – Urban Land Use Designations
Appendix "B"	Volume 1: Appendix A – Parks Classification Map
Appendix "C"	Volume 3: Map 2 – Urban Site Specific Key Map

attached hereto, constitutes Official Plan Amendment No. X to the Urban Hamilton Official Plan.

1.0 Purpose and Effect:

The purpose and effect of this Amendment is to redesignate a portion of the subject lands from "Open Space" to "Neighbourhoods", to establish an Urban Site Specific Policy to reduce daylighting triangle requirements, to permit a minimum net residential density of 55 units per hectare within a medium density residential area of the Neighbourhoods Designation, and to permit the dedication of a woodlot to the City of Hamilton as parkland dedication.

2.0 Location:

The lands affected by this Amendment are known municipally as 311 and 313 Stone Church Road East, in the former City of Hamilton.

3.0 Basis:

The basis for permitting this Amendment is:

- The proposed development is consistent with the Neighbourhoods policies of the Urban Hamilton Official Plan, save and except the scale policies for net residential density for Medium Density Residential areas;
- The proposed development is compatible with existing and planned development in the immediate area, implements the Residential Greenfield Design policies of the Urban Hamilton Official Plan, and contributes to the development of a range of

Urban Hamilton Official Plan	Page	H
Amendment No. X	1 of 3	Hamilton

housing forms;

- The proposed development is consistent with the Parkland Dedication policies of the Urban Hamilton Official Plan for the dedication of land as parkland for residential proposals, save and except lands identified as woodlots are not considered eligible to satisfy parkland dedication requirements; and,
- The Amendment is consistent with the Provincial Policy Statement, 2020 and conforms to the Growth Plan for the Greater Golden Horseshoe, 2019, as amended.

4.0 <u>Actual Changes</u>:

4.1 Volume 1 – Parent Plan

Schedules and Appendices

4.1.1 Schedule

- a. That Volume 1: Schedule E-1 Urban Land Use Designations be amended by redesignating a portion of the subject lands from "Open Space" to "Neighbourhoods", as shown on Appendix "A", attached to this Amendment.
- b. That Volume 1: Appendix A Parks Classification Map be amended by identifying a portion of the subject lands as "Natural Open Space", as shown on Appendix "B", attached to this Amendment.

4.2 <u>Volume 3 – Special Policy Areas, Area Specific Policies, and Site Specific</u> Policies

Text

4.2.1 Chapter C – Urban Site Specific Policies

a. That Volume 3, Chapter C – Urban Site Specific Policies – Hamilton Neighbourhoods be amended by adding a new Site Specific Policy, as follows:

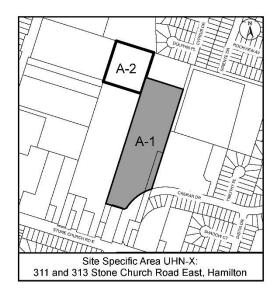
"UHN-X 311 and 313 Stone Church Road East, former City of Hamilton

1.0 Notwithstanding Policies C.4.5.6.5 and C.4.5.7 c), for lands located at 311 Stone Church Road East, the daylighting triangle at the northwest corner of the

Urban Hamilton Official Plan	Page	H
Amendment No. X	2 of 3	Hamilton

intersection the arterial road (Stone Church Road East) and the collector road (Crerar Drive) shall be 9.60 metres x 9.60 metres.

- 2.0 Notwithstanding Policy E.3.5.7 of Volume 1, for lands located at 311 and 313 Stone Church Road East, identified as Area A-1, for medium density residential uses, the *net residential density* shall be between 55 and 100 units per hectare.
- 3.0 Notwithstanding Policy F.1.18.3 of Volume 1, for the lands located at 313 Stone Church Road East, identified as Area A-2, the existing woodlot shall be



considered acceptable lands eligible to satisfy parkland dedication."

Maps and Appendices

4.2.2 Map

a. That Volume 3: Map 2 – Urban Site Specific Key Map be amended by identifying the subject lands as UHN-X, as shown on Appendix "C", attached to this Amendment.

5.0 Implementation:

Amendment No. X

An implementing Zoning By-Law Amendment and Site Plan will give effect to the intended uses on the subject lands.

This Official Plan Amendment is Schedule "1" to By-law No. _____ passed on the ___th day of ___, 2021.

The City of Hamilton

Urban Hamilton Official Plan	Page	

3 of 3

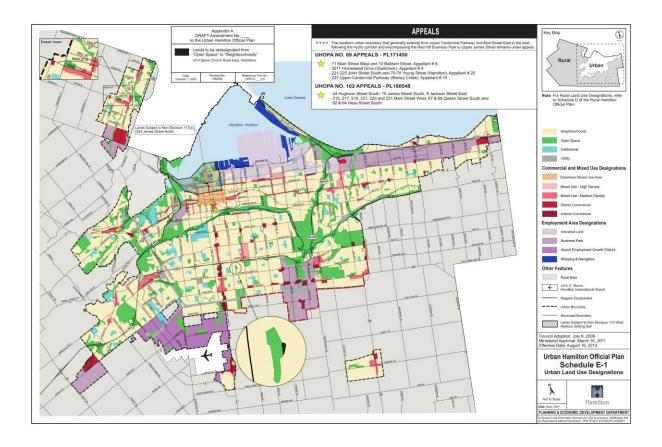


Appendix "B" to Report PED21221 Page 4 of 7

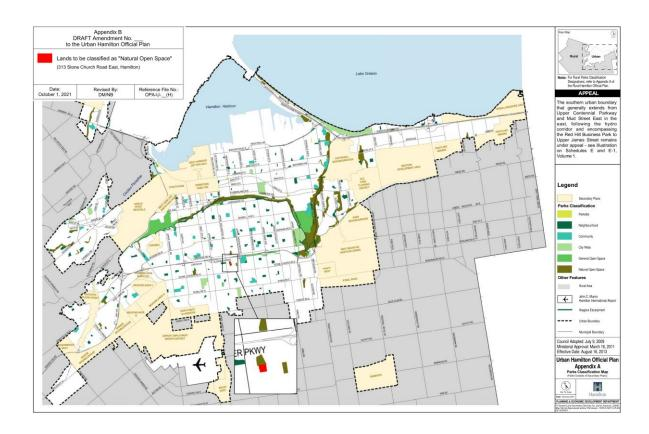
F. Eisenberger MAYOR A. Holland CITY CLERK



Appendix "B" to Report PED21221 Page 5 of 7



Appendix "B" to Report PED21221 Page 6 of 7



Appendix "B" to Report PED21221 Page 7 of 7

