

WELCOME TO THE CITY OF HAMILTON

PLANNING COMMITTEE

February 6, 2024

PED24028 - (ZAC-23-006 & UHOPA-23-005)

Appeal of Urban Hamilton Official Plan Amendment Application UHOPA-23-005 and Zoning By-law Amendment Application ZAC-23-006 to the Ontario Land Tribunal for Lack of Decision for Lands Located at 1065 Paramount Drive, Stoney Creek.

Presented by: James Van Rooi





SUBJECT PROPERTY



1065 Paramount Drive, Stoney Creek





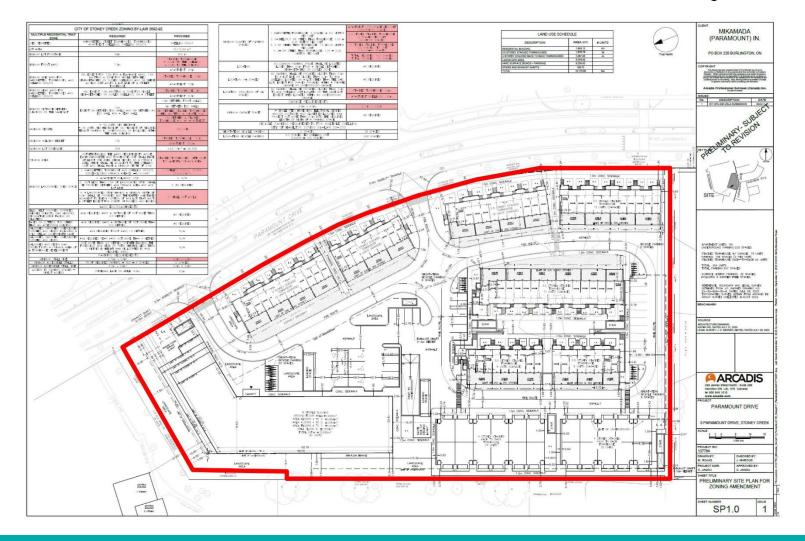
P1 RM₂ - R2 RM2-14 **I1 R3** 16 15 RM3 13 12 24 RM5-4 Site Location **Location Map** PLANNING AND ECONOMIC DEVELOPMENT DEPARTMENT Date: December 20, 2022 File Name/Number: ZAC-23-006 & UHOPA-23-005 Scale: Planner/Technician: Appendix "A" CT/VS N.T.S **Subject Property** 1065 Paramount Drive (1) Key Map - Ward 9

PED24028 Appendix A

PED24028

Appendix B

Appendix "B" to Report PED24028 Page 1 of 5





Appendix B

Appendix "B" to Report PED24028 Page 2 of 5



PED24028 Appendix B

Appendix "B" to Report PED24028 Page 3 of 5





PED24028 Appendix B

Appendix "B" to Report PED24028 Page 4 of 5





PED24028 Appendix B

Appendix "B" to Report PED24028 Page 5 of 5















Looking north on Paramount Drive





Looking east from site







Looking south on Paramount Drive







Looking east from site towards Audobon Street South


















Canfield Court (subject lands behind)











10. St Paul Elementary School (viewed from Albion Estates Park)





Bill Green Elementary School (viewed from Albion Estates Park)2










































THANK YOU FOR ATTENDING

THE CITY OF HAMILTON PLANNING COMMITTEE