COMMITTEE OF ADJUSTMENT



City Hall, 5th floor, 71 Main Street West, Hamilton, ON L8P 4Y5
Telephone (905) 546-2424, ext. 4221

E-mail: cofa@hamilton.ca

NOTICE OF PUBLIC HEARING Minor Variance

You are receiving this notice because you are either:

- Assessed owner of a property located within 60 metres of the subject property
- Applicant/agent on file, or
- Person likely to be interested in this application

APPLICATION	HM/A-23:342	SUBJECT	1227 BARTON STREET E,
NO.:		PROPERTY:	HAMILTON
ZONE:	"C4 E647" (Mixed Use High	ZONING BY-	Zoning By-law City of Hamilton 05-
	Density)	LAW:	200, as Amended 17-240

APPLICANTS: Owner: CP BARTON GP INC.

Applicant: TRIOVEST REALTY ADVISORS (C/O YASMIN SERVAT)

Agent: ZELINKA PRIAMO LTD. (C/O JONATHAN RODGER)

The following variances are requested:

- 1. A minimum building height of 4.77 metres shall be permitted for the building proposed in "Block O", instead of the 6.0 metre minimum building height required.
- 2. A minimum building height of 5.54 metres shall be permitted for the building proposed in "Block T2", instead of the minimum 6.0 metre minimum building height required.

PURPOSE & EFFECT: To facilitate site plan application SPA-23-063.

Notes:

1. Requested variances have been written exactly as requested by the applicant.

This Notice must be posted by the owner of any land which contains seven or more residential units so that it is visible to all residents.

This application will be heard by the Committee as shown below:

DATE:	Tuesday, February 13, 2024
TIME:	3:10 p.m.
PLACE:	Via video link or call in (see attached sheet for details)
	City Hall Council Chambers (71 Main St. W., Hamilton)

HM/A-23:342

To be streamed (viewing only) at
www.hamilton.ca/committeeofadjustment

For more information on this matter, including access to drawings illustrating this request and other information submitted:

- Visit www.hamilton.ca/committeeofadjustment
- Visit Committee of Adjustment staff at 5th floor City Hall, 71 Main St. W., Hamilton
- Call 905-546-CITY (2489) or 905-546-2424 extension 4221

PUBLIC INPUT

Written: If you would like to submit written comments to the Committee of Adjustment you may do so via email or hardcopy. Please see attached page for complete instructions, written comments must be received no later than February 9, 2024

Orally: If you would like to speak to this item at the hearing you may do so via video link, calling in, or attending in person. Please see attached page for complete instructions, registration to participate virtually must be received no later than February 12, 2024

FURTHER NOTIFICATION

If you wish to be notified of future Public Hearings, if applicable, regarding HM/A-23:342, you must submit a written request to cofa@hamilton.ca or by mailing the Committee of Adjustment, City of Hamilton, 71 Main Street West, 5th Floor, Hamilton, Ontario, L8P 4Y5.

If you wish to be provided a Notice of Decision, you must attend the Public Hearing and file a written request with the Secretary-Treasurer by emailing cofa@hamilton.ca or by mailing the Committee of Adjustment, City of Hamilton, 71 Main Street West, 5th Floor, Hamilton, Ontario, L8P 4Y5.



DATED: January 25, 2024

Jamila Sheffield, Secretary-Treasurer Committee of Adjustment Information respecting this application is being collected under the authority of the Planning Act, R.S.O., 1990, c. P. 13. All comments and opinions submitted to the City of Hamilton on this matter, including the name, address, and contact information of persons submitting comments and/or opinions, will become part of the public record and will be made available to the Applicant and the general public, and may include posting electronic versions.



COMMITTEE OF ADJUSTMENT

City Hall, 5th floor, 71 Main Street West, Hamilton, ON L8P 4Y5
Telephone (905) 546-2424, ext. 4221

E-mail: cofa@hamilton.ca

PARTICIPATION PROCEDURES

Written Submissions

Members of the public who would like to participate in a Committee of Adjustment meeting are able to provide comments in writing advance of the meeting. Comments can be submitted by emailing cofa@hamilton.ca or by mailing the Committee of Adjustment, City of Hamilton, 71 Main Street West, 5th Floor, Hamilton, Ontario, L8P 4Y5. **Comments must be received by noon on the date listed on the Notice of Public Hearing.**

Comments are available the Friday prior to the Hearing and are available on our website: www.hamilton.ca/committeeofadjustment

Oral Submissions

Members of the public are also able to provide oral comments regarding Committee of Adjustment Hearing items by participating Virtually through Webex via computer or phone or by attending the Hearing In-person. Participation Virtually requires pre-registration in advance. Please contact staff for instructions if you wish to make a presentation containing visual materials.

1. Virtual Oral Submissions

Interested members of the public, agents, and owners **must register by noon on the day listed on the Notice of Public Hearing to** participate Virtually.

To register to participate Virtually by Webex either via computer or phone, please contact Committee of Adjustment staff by email cofa@hamilton.ca. The following information is required to register: Committee of Adjustment file number, hearing date, name and mailing address of each person wishing to speak, if participation will be by phone or video, and if applicable the phone number they will be using to call in.

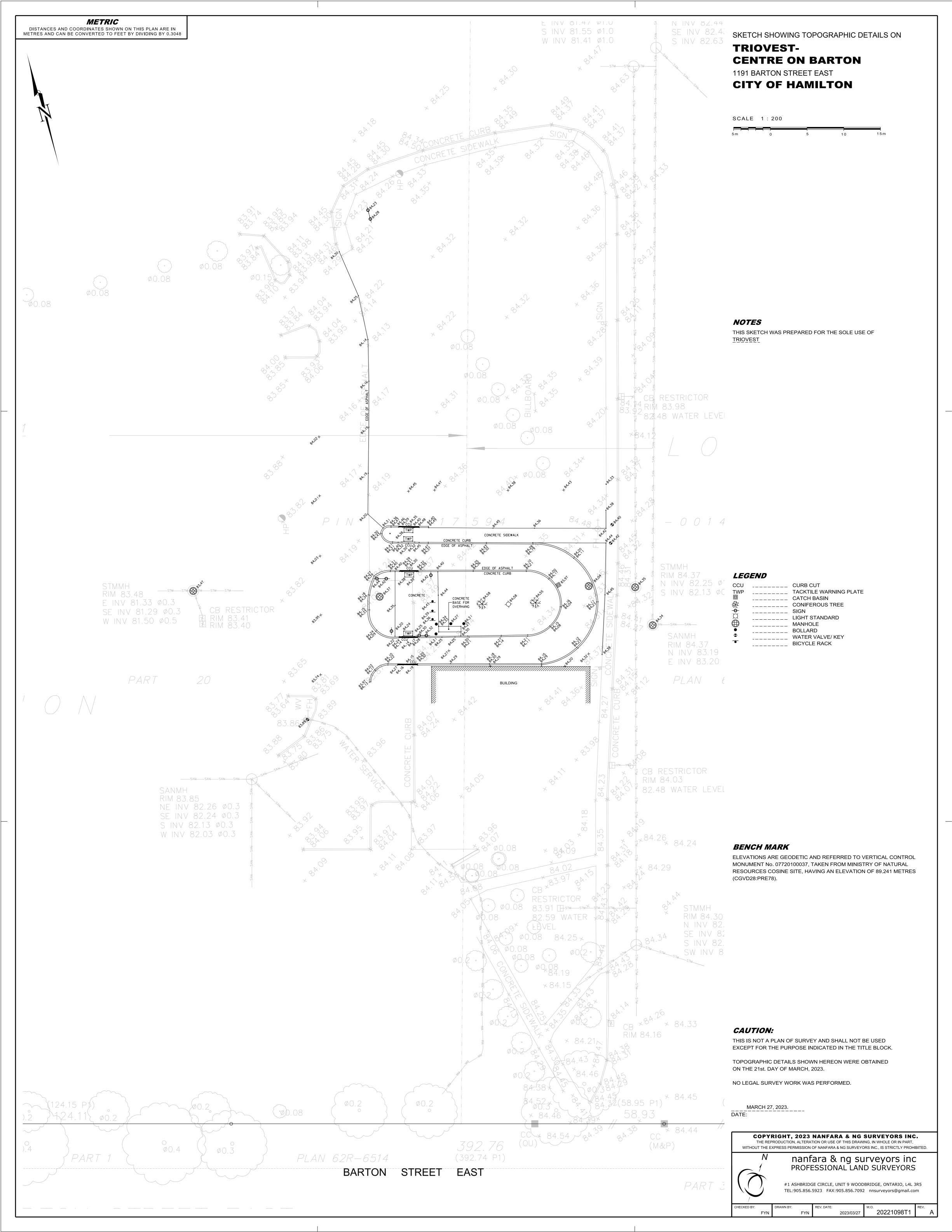
A separate registration for each person wishing to speak is required. Upon registering for a meeting, members of the public will be emailed a link for the Webex meeting one business day before the Hearing. Only those registered will be called upon to speak.


2. In person Oral Submissions

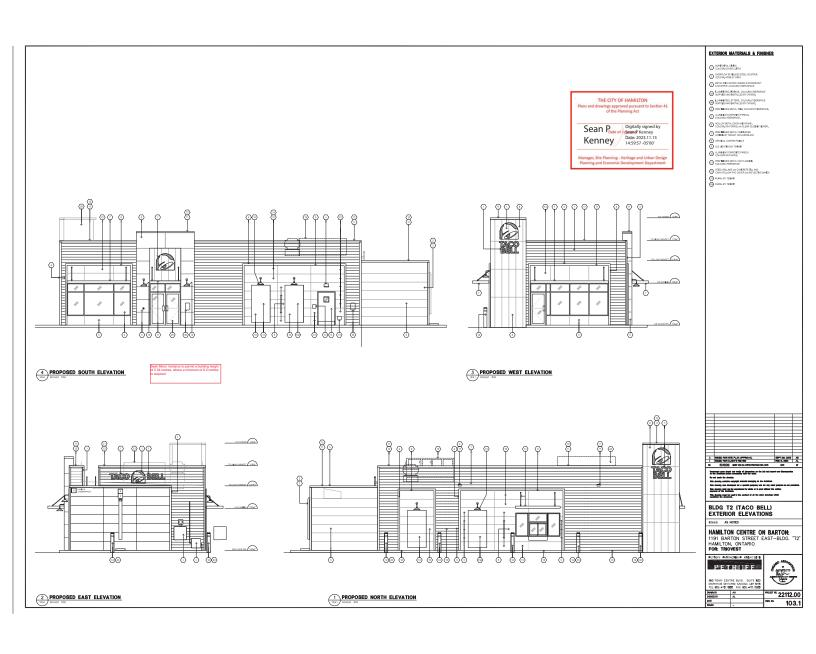
Interested members of the public, agents, and owners who wish to participate in person may attend Council Chambers on the date and time listed on the Notice of Public Hearing. Please note, you will be required to provide your name and address for the record. It is advised that you arrive **no less than 10 minutes** before the time of the Public Hearing as noted on the Notice of Public Hearing.

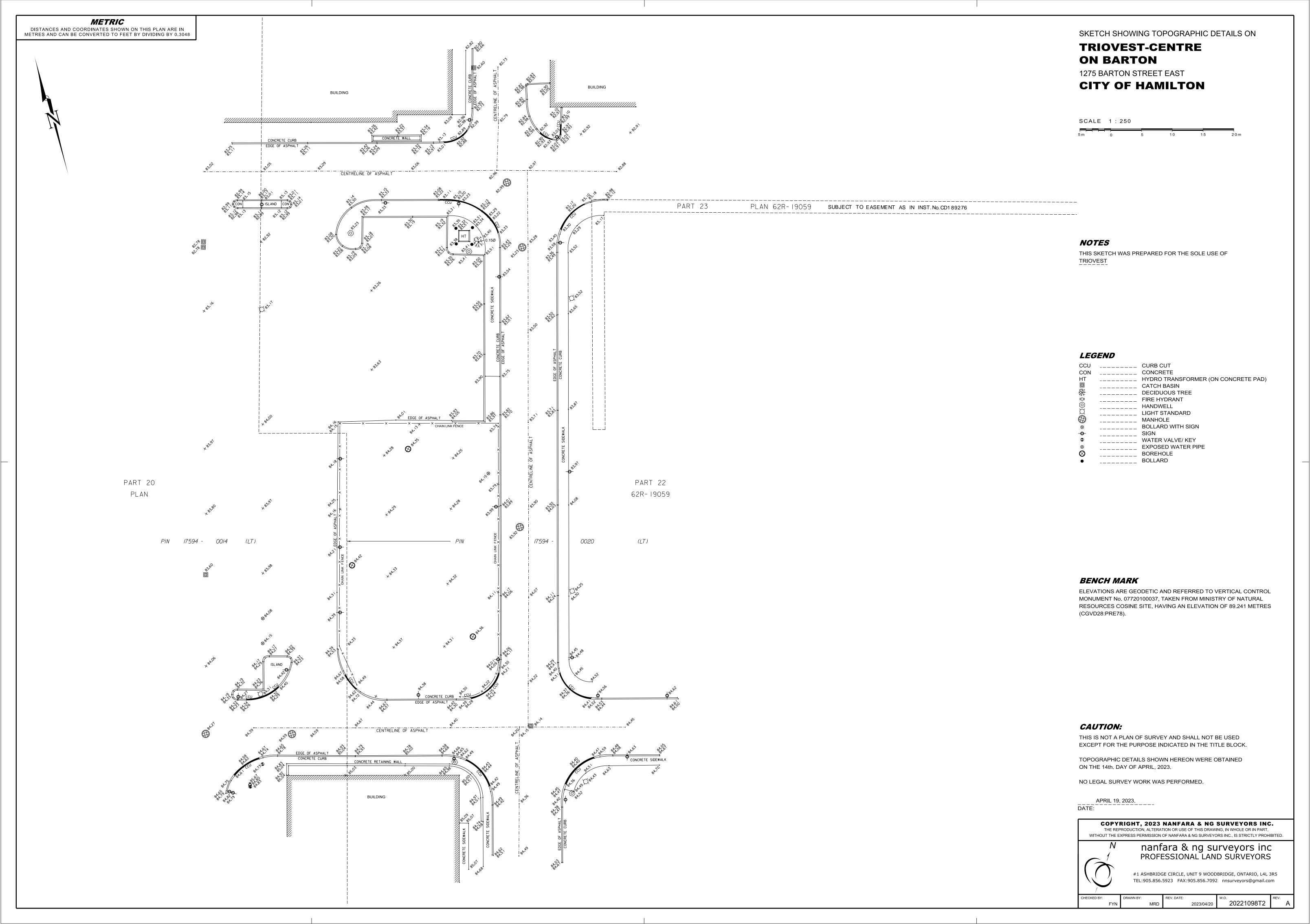
We hope this is of assistance and if you need clarification or have any questions, please email cofa@hamilton.ca or by phone at 905-546-2424 ext. 4221.

Please note: Webex (video) participation requires either a compatible computer or smartphone and an application (app/program) must be downloaded by the interested party in order to participate. It is the interested party's responsibility to ensure that their device is compatible and operating correctly prior to the Hearing.







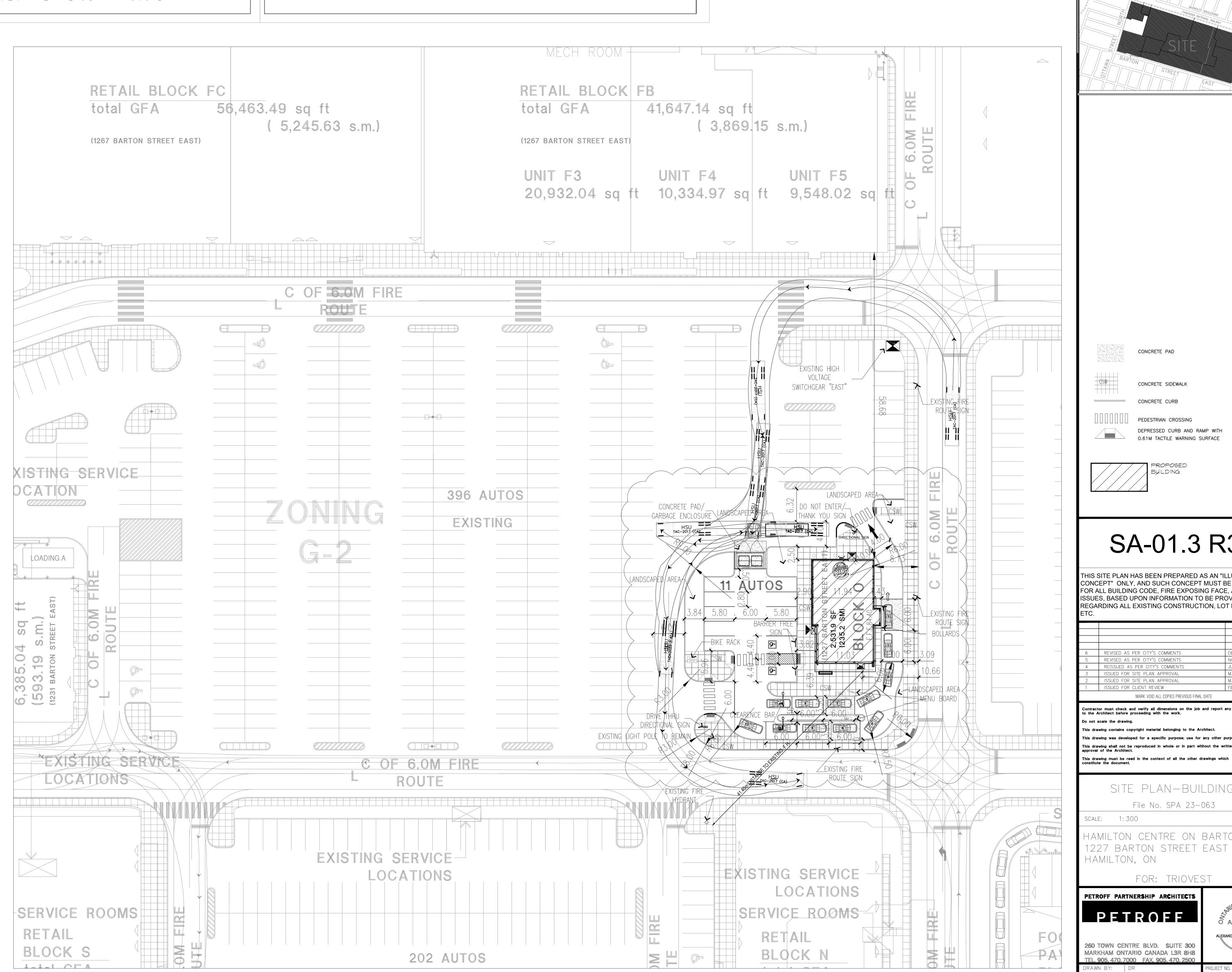


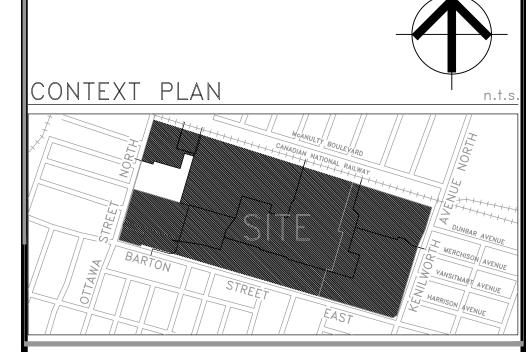
SITE STATISTICS	
TOTAL SITE AREA:	66.12 ACRES (2,880,422.43 SF) (267,600.00 SM)
TOTAL BUILDING AREA (GFA):	68,815.39 SM (740,720.81 SF)
BUILDING COVERAGE:	25.72 %
TOTAL PARKING REQUIRED :	3,440 CARS
STANDARD PARKING :	3,479 CARS
BARRIER FREE PARKING :	83 CARS
TOTAL PARKING PROVIDED:	3,532 CARS
PARKING RATIO :	4.77/1000 SF (5.13/100 SM)


PROPOSED BUILDING CLASSIFICATION	3.2.2.25. GROUP A UP TO 2 STOREYS
PROPOSED BUILDING O AREA (GFA):	2,531.9 SF (235.2 SM)
PROPOSED PARKING PROVIDED:	11 CARS

Caution: Notoutstanding current surface conditions, the property has been determoned to be an area of archaeological potential. Although an archaeological assessment is not required by the City of Hamilton. the proponent is cautioned that during development activities, should deeply buried archaeological materials be found on the property the Ontario Ministry of Citizenship and Multiculturalism (MCM) should be notified immediately (416-212-8886). In the event that human remains are encountered during construction, the proponent should immidiately contact both MCM and the Registrar or Deputy Registrar of the cemeteries Regulation Unit of the Ministry of Government and Consumer Services (416-212-7499) All work involved in the construction, relocation, repair of municipal services for the project shall be to the satisfaction of the Director of Planning, and Chief Planner, Planning and economic Development Department. Fire Route Signs and 3—Way Fire Hydrants shall be established to the satisfaction of the City Fire Department and at the expense of the owner. Main driveway dimensions at the property line boundaries are plus or minus 7.5 m unless otherwise stated. All driveways from property lines for the first 7.5 m shall be within 5% maximum grade, thereafter, all driveways shall be within 10% maximum grades. The approval of this plan does not exempt the owner's bonded contractor from the requirements to obtain the various permits/approvals normally required to complete a construction project, such as, but not limited to the following: Building permit Sewer and water permits Relocation of services Approach approval permits Encroachment Agreements (if required) Committee of Adjustment Sign Pertmits Abandoned accesses must be removed and the curb and boulevard restored with sod at the owner's expense to the satisfaction of the Traffic Engineering Section, Public Works Department. For visibility triangles at the vehicular access points, the following note to be "5 metre by 5 metre visibility triangles in which the maximum heigh of any objects or mature vegetation is not to exceed a height of 0.60 metres above the corresponding perpendicular centreline elevation of the adjacent street. Sinage is not approved through the Site Plan Process. All signs must comply with Hamilton Sign By Law No. 10-197 Lighting must be directed on site and must not spill over to adjacent properties 11. Do Not excavate within two metres Excavation within one metre of underground hydro plant is not permitted unless approval is granted by an Alectra Utilities representitive and is present to provide direct supervision. Cost associated with this task shall be at the Alectra Utilities must be contacted if the removal, isolation or relocation of existing plant is required, all associated with this work shall be at the CALL BEFORE YOU DIG, arrange for underground hydro cable locate (S) and gas piplines before beginning construction by contacting Ontario One Call at 1-900-400-2255. Clearances from Overhead and Underground existing electrical distribution system must be maintained in accordance to: - Ontario Building Code (1997)Section 3.1 (3.1.18.1) Electrical Safety Code Rule 75-312 Occupational Health and Safety Act (OH&SA) Construction Projects (Electrical Hazards) - CSA Standard C22.3 No. 1:20, Overhead System - CSA Standard C22.3 No. 7:20, Underground Systems UNDERTAKING RE: 1227-1271 Barton Street East, (blocks O and T2) File No. SPA 23-063 _____, the owner(s) of the land, hereby undertake and agree without reservation, to comply with all the content of this plan and drawing and not to vary [1]to perform the facilities, works or matters mentioned in Section 41(7)(a) of the Planning Act shown on this plan and drawing(s) in accordance with the conditions of approval as set out in the Letter of Approval dated November 15, 2023; to maintain to the satisfaction of the City and at my (our) sole risk and expense, all of the facilities, works or matters mentioned in Section 41(7)(b) of the said Act, shown in this plan and drawing, including removal of snow from access ramps and driveways, parking and loading In the event that the Owner does not comply with the plan dated September 6, 2023, the owner agrees that the City may enter the land and do the required works, and further the Owner authorizes the City to use the security filed to obtain compliance with this plan. That the Owner agrees to physically affix the municipal number(1195 and 1263 Barton Street East) to the building or a sign in accordance with the City's Sign By—law, near the entrance in a manner that is visible from the street. Enbridge Gas Inc, does have service lines running within the area which may or may not be affected by the proposed Site Plan. Should the proposed site plan impact these sevices, it may be which may or may not be affected by the proposed Site Plan. necessary to terminate the gas service and relocate the line according to the new property boundaries. Any Service relocation required would be at the cost of the Owner. Dated this_____day of _____20____ Witness (signature) Owner(s) (signature) Owner (print) Witness (print)

Address of Witness







CONCRETE PAD

CONCRETE SIDEWALK

PEDESTRIAN CROSSING

DEPRESSED CURB AND RAMP WITH 0.61M TACTILE WARNING SURFACE



SA-01.3 R3

THIS SITE PLAN HAS BEEN PREPARED AS AN "ILLUSTRATION OF CONCEPT" ONLY, AND SUCH CONCEPT MUST BE CONFIRMED FOR ALL BUILDING CODE, FIRE EXPOSING FACE, AND RELATED SSUES, BASED UPON INFORMATION TO BE PROVIDED REGARDING ALL EXISTING CONSTRUCTION, LOT LINE PROXIMIT

REISSUED AS PER CITY'S COMMENT ISSUED FOR SITE PLAN APPROVAL SSUED FOR SITE PLAN APPROVAL MARK VOID ALL COPIES PREVIOUS FINAL DATE

Contractor must check and verify all dimensions on the Job and report any discrepancies to the Architect before proceeding with the work. Do not scale the drawing. This drawing contains copyright material belonging to the Architect. This drawing was developed for a specific purpose; use for any other purpose is not permitted. This drawing shall not be reproduced in whole or in part without the written approval of the Architect.

SITE PLAN-BUILDING O

File No. SPA 23-063

HAMILTON CENTRE ON BARTON: 1227 BARTON STREET EAST HAMILTON, ON

FOR: TRIOVEST



MARCH 25, 2019

DECEMBER 12, 2023

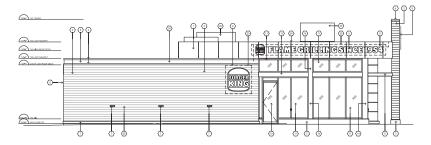
IECKED BY: AE

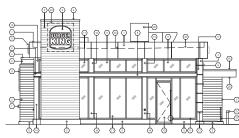
ALEXANDER BRADLEY EGBERTS LICENCE 8612 260 TOWN CENTRE BLVD. SUITE 300 MARKHAM ONTARIO CANADA L3R 8H8 TEL, 905, 470, 7000 FAX, 905, 470, 2500

> 22112 Plan 3 of 3

S ARCHITECTS Z



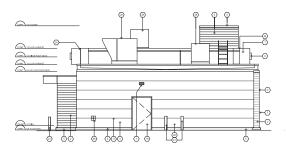


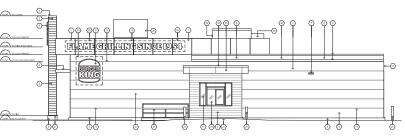


PROPOSED WEST ELEVATION

SCALE: 1500

3 PROPOSED SOUTH ELEVATION





PROPOSED NORTH ELEVATION

PROPOSED EAST ELEVATION

EXTERIOR MATERIALS & FINISHES

SOLD ALUMBLIN PRES, CLASSING COLOUR: SEVER

COLORS SEARCH PRIVALS

THE MAN COLORS SEARCH SEARCH

COLORS SEALCH DISTRIBUTION SEALCH

COLORS SEALCH DISTRIBUTION

PROPERTY OF PLANETS

COLORS SEALCH COLORS

C

OCCUPIE HATTERS CONTROL END CONTROL CO

COLUMN ALOTTER BANTY THAN HE RED

LLLIMHNESS GRANGES
SERVICES AND REPORT SERVICES
POSES AND ALOCTOMESS CREME TO VINCOS
MONEYS AND LANGUAGES CREME TO VINCOS
MONEYS AND LANGUAGES CREME TO VINCOS
CLEMA ANGERESS ALONG MAN FRANCES (IN CLEMA CA
CLEMA ANGERESS ALONG MAN FRANCES (IN CLEMA CA
GLEMA ANGERESS ALONG MAN FRANCES (IN CLEMA CA
GLEMA ANGERESS ALONG MAN FRANCES (IN CLEMA CA
GLEMA ANGERS ALONG MAN FRANCES (IN CLEMA CA
GLEMA ANGERS COLUMN FRANCES (IN CLEMA CA
GLEMA CA
GLEMA CA
CLEMA CA

MICHAELO MENTA MEN

ONE THE WHOOM CERT MIXED ALLERBAN ON GLIZE HOLLOW METE, DOOR AND FINANC COLORS TO MITTH ADMICTIF WALL WOOD GLICENSS BEINGS STANGE, PROVIDE SAY SOLD NO GLICENSS BEINGS STANGE, PROVIDE SAY SOLD NO GLICENSS BEINGS STANGE, PROVIDE SAY SOLD NO GLICENSS BEINGS STANGE STEEDER LIGHT FROMES



VIA EMAIL to cofa@hamilton.ca

December 21, 2023

Committee of Adjustment Hamilton City Hall 71 Main Street West, 5th Floor Hamilton, ON L8P 4Y5

Attention: City of Hamilton Committee of Adjustment, Secretary-Treasurer

Re: Minor Variance Application

CP Barton GP. Inc. & Triovest Realty Advisors

Related City File: SPA-23-063

1227-1271 Barton Street East, Hamilton

Our File: TVS/HAM/23-01

On behalf of CP Barton GP. Inc. and Triovest Realty Advisors, Zelinka Priamo Ltd. is pleased to submit an application for Minor Variance for the lands municipally known as 1227-1271 Barton Street East, and legally known as Parts 20 and 22 of Lots 3 and 4, Registered Plan 62R-19059 (the "subject lands"), related to the development of two (2) new restaurants (the "proposed development").

SITE AND SURROUNDINGS

The subject lands comprise an area of approximately 26.76 ha bound by Kenilworth Avenue North, Barton Street East, Ottawa Street North and a rail corridor.

The subject lands constitute a retail commercial centre known as "The Centre on Barton", including uses such as retail, restaurants, financial establishments and a motor vehicle gas bar. The lands generally consist of a large surface parking area with interconnecting shared laneways, landscaped areas and the various buildings containing the aforementioned uses.

The subject lands are designated *Mixed Use - High Density* on Schedule E-1 of the Urban Hamilton Official Plan (UHOP), with a *Community Node* overlay on Schedule E.

The subject lands are zoned as "Mixed Use High Density (C4) Zone" with Special Exception 647. Restaurants are permitted within this zone with a minimum building height of 6.0 m as per Exception 647.

PROPOSAL

CP Barton GP. Inc. and Triovest Realty Advisors are proposing two (2) new restaurant buildings on the subject lands, including a Taco Bell with a gross floor area (GFA) of approximately 204.80 sq. m and a Burger King with a GFA of approximately 235.20 sq. m. The proposed restaurants lie on Blocks 'T2' and 'O', respectively, of the subject lands.

As part of the proposal, there is a concurrent Site Plan Application applicable to the subject lands (File No. SPA-23-063), for which conditional approval was provided on November 15, 2023. The conditional approval includes that the Owner/Applicant apply for and receive

Final Approval of Minor Variance applications from the Committee of Adjustment, to the satisfaction of the Manager of Heritage and Urban Design.

REQUESTED VARIANCES

In order to allow for the proposed development on the subject lands, the following minor variances are requested:

- a. To permit a minimum building height of 4.77 metres for the building on Block O, whereas 6.0 metres is required; and
- b. To permit a minimum building height of 5.54 metres for the building on Block T2, whereas 6.0 metres is required.

THE FOUR (4) TESTS OF MINOR VARIANCE

Section 45(1) of the *Planning Act* provides that the Committee of Adjustment may authorize minor variances that meet the four (4) tests. As it relates to the proposed development, it is our opinion that the application meets the four (4) tests and should accordingly be approved. Further detail on the tests is provided below.

1. Is the application minor in nature?

It is our opinion that both of the requested variances are minor in nature. As detailed further below, the deficiencies in minimum building height arise from the definition of building height in the Zoning By-law, which excludes some building elements such as display signs, parapets, and mechanical penthouses.

Though both of the proposed restaurants have heights (measured to uppermost building element other than the excluded elements) of less than the minimum 6.0 m requirement, both buildings have architectural elements that extend upwards beyond the minimum 6.0 m height, and adequately serve the architectural purpose of wayfinding.

2. Is the development desirable for the appropriate development of the lands?

In our opinion, the proposed infill development of two (2) restaurants within the existing commercial centre is desirable and appropriate for the lands. The subject lands have the appropriate Official Plan designation to permit the use, which encourages the addition of a variety of commercial and retail uses. The Zoning By-law permits the restaurants, with the exception of the requested variances.

The subject lands are an appropriate location for the proposed restaurants and will synergistically contribute to the intent and function of the commercial lands.

3. Is the general intent and purpose of the Urban Hamilton Official Plan (UHOP) maintained?

In our opinion, the general intent and purpose of the Official Plan is maintained as the proposed development conforms to the applicable policies, including the policies for the *Mixed Use - High Density* designation and *Community Node* overlay.

The *Mixed Use - High Density* designation permits a full range of retail, service commercial, entertainment, office, and high density residential uses. The range of commercial uses is intended to serve a regional market and provide day-to-day goods and services to residents in the immediate area. Amongst the wide range of permitted uses, restaurants and drive-through facilities are permitted.

The Community Node overlay pertaining to the subject lands identifies that the Centre Mall area is to provide a range of uses allowing for housing, employment, services, and

Zelinka Priamo Ltd. Page 2

recreation in close proximity to each other including community scale retail stores and services. The built form shall largely be in medium and low rise forms.

The proposed restaurants with drive-through facilities are permitted and conform to the UHOP policies.

4. Is the general intent and purpose of the Zoning By-law maintained?

In our opinion, the general intent and purpose of the Zoning By-law is maintained through the requested variances for reduced minimum building height.

The "Mixed Use High Density (C4) Zone" (special exception 647) permits the proposed restaurant uses, however special exception 647 provides a minimum height of 6.0 m for commercial buildings that contain a restaurant. The definition of building height is set forth in Section 3: Definitions of the Zoning By-law, as the vertical distance from grade to the uppermost point of the building, but not including parapets, display signs, mechanical penthouses, or other similar structures.

In the case of the proposed Burger King restaurant (Block O), the overall height is approximately 6.8 m, although since the uppermost elements of the structure (mechanical, parapet, and display components), do not count towards the definition of building height, the measured height of the building is 4.77 m. Similarly, the proposed Taco Bell restaurant (Block T2) is approximately 7.0 m in total structure height, while the measured height of the building is 5.54 m as per the Zoning By-law's definition of height. Nevertheless, it is our opinion that the intent of the minimum height is preserved in both cases for reasons including:

- The heights of the buildings are sufficient for their intended use, and would not functionally benefit from a greater ceiling height. This is evidenced by the great variety of similar restaurant uses that exist throughout Hamilton and in other locations that have a similar built form. It is generally the best practice of restaurant uses such as these to optimize the building height for efficiency of internal and external workings, and not to have an excess of height where unnecessary; and
- The restaurants would not be of greater architectural benefit to the public realm through an increased building height. It is understood that part of the minimum building height is to improve the street presence, wayfinding, and appearance of the streetscape. In our opinion, the architectural elements that extend upwards beyond the 6.0 m height serve as an effective identifier for wayfinding purposes. Further, being that the buildings are located internal to the subject lands, a streetscape presence is not applicable, as it would be in the case of a comprehensive redevelopment with buildings fronting onto the street.

SUBMISSION PACKAGE

As required for Minor Variance application submissions, please find enclosed the following:

- Completed Minor Variance Supporting Information Form and Signature Sheets;
- Plans relating to the proposed Burger King (Block O):
 - Site Plan:
 - Architectural Elevations: and
 - Plan of Survey.
- Plans relating to the proposed Taco Bell (Block T2):
 - Site Plan;
 - Architectural Elevations; and

Zelinka Priamo Ltd. Page 3

Plan of Survey.

Please note that the Minor Variance application fee of \$3,735.00 will be processed to the City upon receipt of the application by the City.

We trust that the enclosed information is complete and satisfactory. Should you have any questions, or require further information, please do not hesitate to call.

Yours very truly,

ZELINKA PRIAMO LTD.

Jonathan Rodger, MScPI, RPP, MCIP Principal Planner

cc. Triovest Realty Advisors

Zelinka Priamo Ltd. Page 4



Committee of Adjustment

City Hall, 5th Floor, 71 Main St. W., Hamilton, ON L8P4Y5

Phone: (905) 546-2424 ext. 4221

Email: cofa@hamilton.ca

APPLICATION FOR A MINOR VARIANCE/PERMISSION

UNDER SECTION 45 OF THE PLANNING ACT

1. APPLICANT INFORMATION

	NAME	MAILING ADDRESS	
Registered			
Owners(s)			
Applicant(s)			
Agent or			
Solicitor			
1.2 All corresponden	ce should be sent to	☐ Purchaser	Owner
		☐ Applicant	✓ Agent/Solicitor
1.3 Sign should be s	ent to	☐ Purchaser	☐ Owner
· ·		☐ Applicant	AgentSolicitor
		_	
1.4 Request for digita	al copy of sign	✓ Yes* No.	
If YES, provide e	mail address where sig	gn is to be sent	
1.5 All corresponden	ce may be sent by ema	ail	□ No
con coponidon	22		
If Van avalid an	:		AND the Amelian of America

If Yes, a valid email must be included for the registered owner(s) AND the Applicant/Agent (if applicable). Only one email address submitted will result in the voiding of this service. This request does not guarantee all correspondence will sent by email.

2. LOCATION OF SUBJECT LAND

2.1 Complete the applicable sections:

Municipal Address	1227-1271 Barton Street East, Hamilton ON		
Assessment Roll Number	2518-040-315-00310-0000		
Former Municipality	Township of Barton		
Lot	3 and 4	Concession	1
Registered Plan Number	62R-19059	Lot(s)	
Reference Plan Number (s)	Part(s) Parts 20, 22		

2.2	Are there any easements or restrictive covenants affecting the subject land?
	☐ Yes ☑ No If YES, describe the easement or covenant and its effect:
	No easements affecting the areas where development is proposed.
3.	PURPOSE OF THE APPLICATION
	ditional sheets can be submitted if there is not sufficient room to answer the following stions. Additional sheets must be clearly labelled
All d etc.)	dimensions in the application form are to be provided in metric units (millimetres, metres, hectares,
3.1	Nature and extent of relief applied for:
	Requesting reduction in minimum building height requirements for the building on Block O (Burger King), from 6.0 metres to 4.77 metres, and for the building on Block T2 (Taco Bell), from 6.0 metres to 5.54 metres.
	☐ Second Dwelling Unit ☐ Reconstruction of Existing Dwelling
3.2	Why it is not possible to comply with the provisions of the By-law?
	The intent of the minimum heights are to maintain architectural interest and ensure operational flexibility in buildings. The proposed buildings are able to sufficiently operate with the proposed heights and have architectural elements exceeding 6 metres to provide visual interest. The Variance is technical and minor in nature.
3.3	Is this an application 45(2) of the Planning Act. ☐ Yes ☑ No
	If yes, please provide an explanation:
1	DESCRIPTION OF SUBJECT LAND AND SERVICING INFORMATION

Dimensions of Subject Lands: 4.1

Lot Frontage	Lot Depth	Lot Area	Width of Street
		26.76 ha	

	nce from side, rear an	• •	i tile subject lands.	
Existing:				
Type of Structure	Front Yard Setback	Rear Yard Setback	Side Yard Setbacks	Date of Construction
Proposed:	ı	ı	T	_
Type of Structure	Front Yard Setback	Rear Yard Setback	Side Yard Setbacks	Date of Construction
Restaurant (Block O)	+/- 150m	+/- 145m	E: +/- 190m, W:+/- 440m	
Restaurant (Block T2)	+/- 80m	+/- 210m	E: +/- 390m, W: +/- 230m	
4.3. Particulars of a sheets if nece Existing:	•	tures on or proposed	for the subject lands (a	attach additional
Type of Structure	Ground Floor Area	Gross Floor Area	Number of Storeys	Height
			j	
Proposed:				
Type of Structure	Ground Floor Area	Gross Floor Area	Number of Storeys	Height
Restaurant (Block O)	235.2 sq. m	235.2 sq. m	1	4.77m
Restaurant (Block T2)	204.8 sq. m	204.8 sq. m	1	5.54m
4.4 Type of western		wists Is say		
publicly ow	supply: (check approp ned and operated pip wned and operated ir	ped water system	☐ lake or other ☐ other means	•
4.5 Type of storm drainage: (check appropriate boxes) ☑ publicly owned and operated storm sewers ☐ swales			☐ ditches ☐ other means	(specify)

4.6	Type of sewage disposal proposed: (check appropriate box)
	 ✓ publicly owned and operated sanitary sewage ☐ system privately owned and operated individual ☐ septic system other means (specify)
4.7	Type of access: (check appropriate box) ☐ provincial highway ☐ municipal road, seasonally maintained ☐ municipal road, maintained all year ☐ municipal road, maintained all year
4.8	Proposed use(s) of the subject property (single detached dwelling duplex, retail, factory etc.) Addition of two (2) restaurants to the commercial retail centre.
4.9 7	Existing uses of abutting properties (single detached dwelling duplex, retail, factory etc.): North: Rail corridor, low-density residential beyond. East: Commercial uses along Kenilworth Avenue North, low-density residential beyond. South: Commercial uses along Barton Street East, low-density residential beyond. West: Commercial and medium-density residential. HISTORY OF THE SUBJECT LAND
7.1	Date of acquisition of subject lands: December 22, 2020
7.2	Previous use(s) of the subject property: (single detached dwelling duplex, retail, factory etc) Commercial
7.37.4	Existing use(s) of the subject property: (single detached dwelling duplex, retail, factory etc) Commercial (lands subject to minor variance are currently vacant). Length of time the existing uses of the subject property have continued: Comprehensive redevlopment of property took place between 2007-2010 - since then, subject areas have remained vacant.
7.5	What is the existing official plan designation of the subject land?
	Rural Hamilton Official Plan designation (if applicable): N/A
	Rural Settlement Area: N/A
	Urban Hamilton Official Plan designation (if applicable) Mixed Use - High Density
	Please provide an explanation of how the application conforms with the Official Plan. Please refer to cover letter for fulsome planning analysis.
7.6	What is the existing zoning of the subject land?
7.8	Has the owner previously applied for relief in respect of the subject property? (Zoning By-lawAmendment or Minor Variance) ☐ Yes ☐ No
	If yes, please provide the file number:

7.9	Planning Act?	⊒ Yes	cation for consent under Section 53 of the
	If yes, please provide the file numb	oer:	
7.10	If a site-specific Zoning By-law Am two-year anniversary of the by-law		en received for the subject property, has the pired?
]	☐ Yes	□ No
7.11	•	llowed must be in	ctor of Planning and Chief Planner that the ncluded. Failure to do so may result in an
8	ADDITIONAL INFORMATION		
8.1	Number of Dwelling Units Existing	: 0	
8.2	Number of Dwelling Units Propose	ed: 0	
8.3	Additional Information (please inclu	ude separate she	eet if needed):

11.1 All Applications Application Fee Site Sketch Complete Application form Signatures Sheet 11.4 Other Information Deemed Necessary Cover Letter/Planning Justification Report Authorization from Council or Director of Planning and Chief Planner to submit application for Minor Variance Minimum Distance Separation Formulae (data sheet available upon request) Hydrogeological Assessment Septic Assessment

Archeological Assessment

Noise Study

☐ Parking Study