Schedule "1"

DRAFT Urban Hamilton Official Plan Amendment No. X

The following text, together with:

Appendix "A"	Volume 1: Chapter A- Introduction
Appendix "B"	Volume 1: Chapter B- Communities
Appendix "C"	Volume 1: Chapter C – City Wide Systems and Designations
Appendix "D"	Volume 1: Chapter E – Urban Systems and Designations
Appendix "E"	Volume 1: Chapter F – Implementation
Appendix "F"	Volume 1: Chapter G – Glossary
Appendix "G"	Volume 1: Schedule E-1 – Urban Land Use Designations
Appendix "H"	Volume 2: Chapter B-4 – Flamborough Secondary Plans
Appendix "I"	Volume 2: Chapter B-6 – Hamilton Secondary Plans
Appendix "J"	Volume 2: Map B.5.1-1 Binbrook Village – Land Use Plan
Appendix "K" Volume 2: Map B.5.1-2 Binbrook Village – Open Space	
	Linkages
Appendix "L"	Volume 2: Appendix B – Downtown Hamilton – Cultural
	Heritage Resources
Appendix "M"	Volume 2: Map B.7.2-1 Old Town – Land Use Plan
Appendix "N"	Volume 2: Appendix A- Secondary Plan Index Map
Appendix "O"	Volume 3: Chapter C – Urban Site Specific Policies
Appendix "P"	Volume 3: Map 2a – Urban Site Specific Key Map (Lower City)

attached hereto, constitutes Official Plan Amendment No. "X" to the Urban Hamilton Official Plan.

1.0 Purpose and Effect:

The purpose and effect of this Amendment is to:

- Clarify policies by correcting administrative errors (i.e. formatting, numbering, typographical and grammar) and remove duplicate and/or redundant wording;
- Amend, remove or add policies to clarify implementation and align the Urban Hamilton Official Plan with Zoning By-law No. 05-200;
- Amend mapping to redesignate lands to align with property boundaries, secondary plan designations or zoning and existing conditions and to correct administrative errors (i.e. labelling errors);

 Amend policies to reinstate Minister of Municipal Affairs and Housing modifications on Urban Hamilton Official Plan Amendment No. OPA 167 which were accepted by the City.

2.0 Location:

The lands affected by this Amendment are located within the Urban Area of the City of Hamilton.

3.0 <u>Basis</u>:

The basis for permitting this Amendment is:

- The Amendment reflects existing land uses and approvals and will more accurately guide future development; and,
- The Amendment is consistent with the Provincial Policy Statement, 2020 and conforms to the Growth Plan for the Greater Golden Horseshoe, 2019, as amended.

4.0 Actual Changes:

4.1 Volume 1 – Parent Plan

Text

4.1.1 Chapter A – Introduction

a. That policy A.2.4.1 and A.2.4.2 of Volume 1: Chapter A – Introduction be amended, added or deleted, as outlined in Appendix "A", attached to this Amendment.

4.1.2 Chapter B – Communities

- a. That the following policies of Volume 1: Chapter B Communities be amended, added or deleted, as outlined in Appendix "B", attached to this Amendment:
 - B.2.2.2
 - B.3.1.1
 - B.3.1.2
- B.3.1.5 (New)
- B.3.2.4.4
- B.3.4.4.11
- B.3.6.5
- B.3.6.5.9
- B.3.6.16

4.1.3 Chapter C – City Wide Systems and Designations

- a. That the following policies of Volume 1: Chapter C City Wide Systems and Designations be amended, added, or deleted, as outlined in Appendix "C", attached to this Amendment:
 - C.1.0
 - C.2.5.10
 - C.3.2.2
- C.3.2.4 (New)
- C.4.2.18
- C.4.5.6
- C.4.5.6.1
- C.4.6
- C.5.3.11

4.1.4 Chapter E – Urban Systems and Designations

- a. That the following policies of Volume 1: Chapter E Urban Systems and Designations be amended, added, or deleted, as outlined in Appendix "D", attached to this Amendment:
 - E.2.5
 - E.3.3.3
- E.4.7.2
- E.5.2.7.1

4.1.5 Chapter F - Implementation

- a. That the following policies of Volume 1: Chapter F Implementation Designations be amended, added, or deleted, as outlined in Appendix "E", attached to this Amendment:
 - F.1.1.8 (new)
 - F.1.2.7
 - F.1.2.8
- F.1.2.9
- F.1.2.10
- F.1.14.3.9
- F.1.18.1
- F.3.6.2
 - F.3.6.3

4.1.6 Chapter G – Glossary

- a. That the following definitions of Volume 1: Chapter F Glossary be amended, added, or deleted, as outlined in Appendix "F", attached to this Amendment:
 - Residential Intensification
 - Additional Dwelling Unit
- Additional Dwelling Unit – Detached
- Significant Habitat of Threatened or Endangered Species
- Specialty crop areas

Schedules / Appendices

- 4.1.7 Schedule E-1 Urban Land Use Designations
- a. That Volume 1: Schedule E-1 Urban Land Use Designations be amended by as shown on Appendix "G", attached to this Amendment.

4.2 Volume 2 – Secondary Plans

Text

- 4.2.1 <u>Chapter B.4.0 Flamborough Secondary Plans Section B.4.3 Waterdown South Secondary Plan</u>
- a. That policy B.4.3.14.4 e) of Volume 2: Chapter B.4.0 Hamilton Secondary Plans, Section B.4.4 Waterdown South Secondary Plan be amended, as outlined in Appendix "H", attached to this Amendment.
- 4.2.2 <u>Chapter B.6.0 Hamilton Secondary Plans Section B.6.1 Downtown</u> Hamilton Secondary Plan
- a. That policy B.6.1.4.4 of Volume 2: Chapter B.6.0 Hamilton Secondary Plans, Section B.6.1 –Downtown Hamilton Secondary Plan be amended, added, or deleted, as outlined in Appendix "I", attached to this Amendment.

Maps

4.2.3 Maps

- a. That Volume 2: Map B.5.1-1 Binbrook Village Secondary Plan Land Use Plan be amended, as shown on Appendix "J", attached to this Amendment.
- b. That Volume 2: Map B.5.1-2 Binbrook Village Secondary Plan Open Space Linkages be amended, as shown on Appendix "K", attached to this Amendment.
- c. That Volume 2: Appendix B Downtown Hamilton Secondary Plan Cultural Heritage Resources be amended, as shown on Appendix "L", attached to this Amendment.
- d. That Volume 2: Map B.7.2-1– Old Town Secondary Plan Land Use Plan be amended, as shown on Appendix "M", attached to this Amendment.

e.	That Volume 2: Appendix A – Secondary Plan Index Map be amended, as	S
	shown on Appendix "N", attached to this Amendment.	

4.3 <u>Volume 3 – Special Policy Areas, Area Specific Policies, and Site Specific</u> Policies

7	-		
- 1	\mathbf{a}	v	•

- 4.3.1 Chapter C Urban Site Specific Policies
- a. That the following policies of Volume 3: Chapter C Urban Site Specific Policies be amended, added or deleted, as outlined in Appendix "P", attached to this Amendment:
 - UHC-12
 UHN-32 (new)
 UHN-37
 UHN-31 (new)
 UHN-35
 UHN-55

Maps and Appendices

4.3.2 <u>Map</u>

a. That Volume 3: Map 2a: Urban Site Specific Key Map (Lower City) be amended, as shown on Appendix "Q", attached to this Amendment.

5.0 <u>Implementation</u>:

An implementing Zoning By-Law Amendment will give effect to the intended uses on the subject lands.

This Official Plar	n Amendment is	Schedule "1"	to By-law No.	passed on the
$\underline{}^{\text{th}}$ day of $\underline{}$, 2024.			

The City of Hamilton

A. Horwath	M. Trennum
MAYOR	CITY CLERK

Appendix "A" – Volume 1: Chapter A – Introduction

Proposed Change	Proposed New / Revised Policy
Grey highlighted strikethrough text = text to be deleted	Bolded text = text to be added
A.2.4.1 Development within Urban Expansion Areas forms one component of the strategy for accommodating growth to 2051 that also includes intensification and redevelopment within the built-up area, and development within other greenfield areas. If an urban expansion area is created by a privately initiated application, aA coordinated approach to planning for the Urban Expansion Areas, shall be taken to ensure residential intensification targets for development within the built-up area are prioritized in accordance with this plan. (OPA 185)	A.2.4.1 If an urban expansion area is created by a privately initiated application, a coordinated approach to planning for new Urban Expansion Areas, approved through privately initiated applications, shall be taken to ensure residential intensification targets for development within the built-up area are prioritized in accordance with this plan. (OPA 185)
A.2.4.2 Since Urban Expansion Areas are greenfield areas, this presents a bold opportunity to plan for new communities that are more sustainable and inclusive than those built in the past. These communities may look and function very differently than past development in greenfield areas. Secondary plans and development proposals created for Urban Expansion Areas shall implement the goals, objectives and policies of this Plan, including but not limited to: (OPA 185)	A.2.4.2 Secondary plans and development proposals for Urban Expansion Areas shall implement the goals, objectives and policies of this Plan, including but not limited to: (OPA 185)

a) directing business activity to suitable

Structure and E-1 – Urban Land Use

locations as identified on Schedules E- Urban

Appendix "B" – Volume 1: Chapter B – Communities

a) directing business activity to suitable

Structure and E-1 – Urban Land Use

locations as identified on Schedules E- Urban

Proposed Change Proposed New / Revised Policy Grey highlighted strikethrough text = text to be deleted Bolded text = text to be added B.2.2.2 Notwithstanding Policy B.2.2.1, B.2.2.2 Notwithstanding Policy B.2.2.1, adjustments to the urban boundary may be adjustments to the urban boundary may be permitted through a municipal permitted through a municipal comprehensive review provided: comprehensive review provided: a) there is no net increase in land within the a) there is no net increase in land within the urban area: urban area: b) the adjustment would support the City's b) the adjustment would support the City's ability to meet intensification and ability to meet intensification and redevelopment targets provided in Section redevelopment targets provided in Section A.2.3 – Growth Management Provincial; A.2.3 – Growth Management Provincial; c) prime agricultural areas are avoided c) prime agricultural areas are avoided where possible. Alternative locations across where possible. Alternative locations across the City will be evaluated, prioritized and the City will be evaluated, prioritized and determined based on avoiding, minimizing determined based on avoiding, minimizing and mitigating impacts on the Agriculture and mitigating impacts on the Agriculture System and in accordance with the following; System and in accordance with the following; i) an adjustment into specialty crop areas is i) an adjustment into specialty crop areas is prohibited; prohibited; ii) reasonable alternatives that avoid prime ii) reasonable alternatives that avoid prime agricultural areas are evaluated, and; agricultural areas are evaluated, and; iii) where prime agricultural areas cannot be iii) where prime agricultural areas cannot be avoided, lower priority agricultural lands are avoided, lower priority agricultural lands are d) the lands are not located within the d) the lands are not located within the Greenbelt Area: Greenbelt Area: e) for lands within the Niagara Escarpment e) for lands within the Niagara Escarpment Plan area, the lands are designated Urban Plan area, the lands are designated Urban Area in the Niagara Escarpment Plan; and, Area in the Niagara Escarpment Plan; f) there is sufficient reserve infrastructure f) there is sufficient reserve infrastructure capacity to service lands; capacity to service lands; g) the location of any lands added to the g) the location of any lands added to the urban boundary will comply with the urban boundary will comply with the minimum distance separation formulae; minimum distance separation formulae; h) any adverse impacts on the agri-food h) any adverse impacts on the agri-food network, including agricultural operations, will network, including agricultural operations, will be avoided or if avoidance is not possible, be avoided or if avoidance is not possible, minimized and mitigated as determined minimized and mitigated as determined through an agricultural impact assessment; through an agricultural impact assessment; and, and, i) Key hydrologic areas and natural heritage i) Key hydrologic areas and natural heritage systems should be avoided where possible. systems should be avoided where possible. B.3.1.1 The City shall strengthen its economy B.3.1.1 The City shall strengthen its economy

Designations;

- b) preparing a new comprehensive Zoning By-law to implement the policies of the Official Plan; and,
- c) encouraging improved urban design and quality architecture, as well as improving the urban design elements of the public realm.
- d) supporting growth through planning for infrastructure by considering the full life cycle costs of these assets and developing options to pay for these costs over the long-term; and.
- e) consider establishing development criteria, outside of *Employment Areas*, to ensure that the redevelopment of any employment lands will retain space for a similar number of jobs to remain accommodated on site.
- B.3.1.2 The City shall:
- a) protect the supply of Employment Areas, as designated on Schedule E-1 Urban Land Use Designations, for employment uses by minimizing the establishment of non-employment lands uses, in accordance with the policies of this Plan;
- b) increase the supply of market-ready employment sites though various initiatives; (OPA 167)
- c) complete the Airport Employment Growth District Secondary Plan, associated Class Environmental Assessments, financial analysis and any other required studies; and,
- d) endeavour to provide for and plan for a range of lot sizes throughout the designated Employment Areas. (OPA 167); and,
- e) support existing office parks, including improving connectivity with transit and active transportation networks, in accordance with the Growth Plan for the Greater Golden Horseshoe and the policies of this Plan.

Insert new policy B.3.1.5 and renumber subsequent policies accordingly.

Retail

- B.3.1.5 The City will support the retail sector by promoting compact urban form and intensification of retail and service uses and areas and encouraging the integration of those uses with other land uses to support the achievement of complete communities.
- B.3.2.4.4 An secondary additional dwelling unit and an secondary additional dwelling unit detached shall be permitted on a single, semi-detached or townhouse lot in all

Designations;

- b) preparing a new comprehensive Zoning By-law to implement the policies of the Official Plan;
- c) encouraging improved urban design and quality architecture, as well as improving the urban design elements of the public realm.
 d) supporting growth through planning for infrastructure by considering the full life cycle costs of these assets and developing options to pay for these costs over the long-term; and,
- e) consider establishing development criteria, outside of *Employment Areas*, to ensure that the redevelopment of any employment lands will retain space for a similar number of jobs to remain accommodated on site.
- B.3.1.2 The City shall:
- a) protect the supply of Employment Areas, as designated on Schedule E-1 Urban Land Use Designations, for employment uses by minimizing the establishment of non-employment lands uses, in accordance with the policies of this Plan;
- b) increase the supply of market-ready employment sites though various initiatives; (OPA 167)
- c) complete the Airport Employment Growth District Secondary Plan, associated Class Environmental Assessments, financial analysis and any other required studies;
- d) endeavour to provide for and plan for a range of lot sizes throughout the designated Employment Areas. (OPA 167); and,
- e) support existing office parks, including improving connectivity with transit and active transportation networks, in accordance with the Growth Plan for the Greater Golden Horseshoe and the policies of this Plan.

Retail

- B.3.1.5 The City will support the retail sector by promoting compact urban form and intensification of retail and service uses and areas and encouraging the integration of those uses with other land uses to support the achievement of complete communities.
- B.3.2.4.4 An additional dwelling unit and an additional dwelling unit detached shall be permitted on a single, semi-detached or townhouse lot in all Institutional,

Institutional, Neighbourhoods, Commercial and Mixed Use designations, as shown on Schedule E-1 – Urban Land Use Designations, provided it complies with all applicable policies and Zoning By-law regulations. (OPA Neighbourhoods, Commercial and Mixed Use designations, as shown on Schedule E-1 -Urban Land Use Designations, provided it complies with all applicable policies and Zoning By-law regulations. (OPA 142)

B.3.4.4.11 Where a marked or unmarked cemetery or burial place is found, the nearest Indigenous communityies with a known interest in the area shall be notified.

B.3.4.4.11 Where a marked or unmarked cemetery or burial place is found, Indigenous communities with a known interest in the area shall be notified.

B.3.6.5 Hazard Lands

B.3.6.5 Hazard Lands

In the City of Hamilton, hazard lands are defined, mapped, and regulated by the Conservation Authorities in accordance with Escarpment Commission regulates lands that also have inherent hazards through the Niagara Escarpment Planning and

the Conservation Authorities Act. The Niagara Development Act. Generalized fire mapping provided by the Province helps to identify potentially hazardous forest types The Ministry of Northern Development, Mines, Natural Resources and Forestry maintains mapping of hazardous forest types for wildland fire. Due to the dynamic nature of hazard lands and forested areas, the condition for hazard lands, including hazardous forest types for wildland fire, is not static and mapping must be updated on an ongoing basis. (OPA 167) The general intent of this Plan is that development be directed to areas outside of hazard lands and that there should be no development on, or site alterations to hazard

In the City of Hamilton, hazard lands are defined, mapped, and regulated by the Conservation Authorities in accordance with the Conservation Authorities Act. The Niagara Escarpment Commission regulates lands that also have inherent hazards through the Niagara Escarpment Planning and Development Act. Generalized fire mapping provided by the Province helps to identify potentially hazardous forest types. Due to the dynamic nature of hazard lands and forested areas, the condition for hazard lands, including hazardous forest types for wildland fire, is not static and mapping must be updated on an ongoing basis. (OPA 167) The general intent of this Plan is that development be directed to areas outside of hazard lands and that there should be no development on, or site alterations to hazard lands.

B.3.6.5.9 Notwithstanding Policy B.3.6.5.6, B.3.6.5.7, and B.3.6.5.8, development and site alteration may be permitted on hazard lands: a) in those exceptional situations where a Special Policy Area, under Section a) of the Provincial Policy Statement has been approved by the Province. Such special policy areas permitting development and site alteration on hazard lands shall be included as Area Specific Policies in Volume 3. The designation of a floodplain Special Policy Area, and any change or modification to the site specific official plan policies, land use designations or boundaries applying to a floodplain Special Policy Area, must be approved by the Province prior to the City

B.3.6.5.9 Notwithstanding Policy B.3.6.5.6, B.3.6.5.7, and B.3.6.5.8, development and site alteration may be permitted on hazard lands: a) in those exceptional situations where a Special Policy Area, under Section a) of the Provincial Policy Statement has been approved by the Province. Such special policy areas permitting development and site alteration on hazard lands shall be included as Area Specific Policies in Volume 3. The designation of a floodplain Special Policy Area, and any change or modification to the official plan policies, land use designations or boundaries applying to a floodplain Special Policy Area, must be approved by the Province prior to the City approving such changes or modifications; (OPA 167)

Appendix "A" to Report PED24113 Page 10 of 35

- approving such changes or modifications; (OPA 167)
- b) where the development is limited to uses which by their nature must locate within the floodway such as flood or erosion control works;
- c) where development is a minor addition or a passive non-structural use which does not affect flood flows to the satisfaction of the applicable Conservation Authority;
- d) where the effects and risk to public safety are minor so as to be managed or mitigated in accordance with provincial standards as determined by the applicable Conservation Authority.
- B.3.6.5.16 Hazardous forest types for wildland fire are identified and mapped by the Ministry of Northern Development, Mines, Natural Resources and Forestry. The City shall maintain mapping of hazardous forest types for wildland fire to assist in the screening and assessment of development proposals. (OPA 167)

- b) where the development is limited to uses which by their nature must locate within the floodway such as flood or erosion control works:
- c) where development is a minor addition or a passive non-structural use which does not affect flood flows to the satisfaction of the applicable Conservation Authority;
- d) where the effects and risk to public safety are minor so as to be managed or mitigated in accordance with provincial standards as determined by the applicable Conservation Authority.

B.3.6.5.16 The City shall maintain mapping of hazardous forest types for wildland fire to assist in the screening and assessment of development proposals. (OPA 167)

Appendix "C" – Volume 1: Chapter C – City Wide Systems and Designations

Proposed Change	Proposed New / Revised Policy	
Grey highlighted strikethrough text = text to be deleted	Bolded text = text to be added	
C.1.0 Provincial Plans with Designations	C.1.0 Provincial Plans with Designations	
The Official Plan must be consistent with the	The Official Plan must be consistent with the	
Provincial Policy Statement and conform to	Provincial Policy Statement and conform to	
the Growth Plan, the Greenbelt Plan, and the	the Growth Plan, the Greenbelt Plan, and the	
Niagara Escarpment Plan. However, in some	Niagara Escarpment Plan. However, in some	
areas of provincial policy, the municipality	areas of provincial policy, the municipality	
can be more restrictive than the provincial	can be more restrictive than the provincial	
directions unless doing so would conflict with	directions unless doing so would conflict with	
any other provincial policy. Where land use	any other provincial policy. Where land use	
designations exist, this section details the	designations exist, this section details the	
interrelationship between the various	interrelationship between the various	
provincial documents and this Plan.	provincial documents and this Plan.	
C.2.5.10 Where vegetation protection zone	C.2.5.10 Where vegetation protection zone	
widths have not been specified by watershed	widths have not been specified by watershed	
and sub-watershed plans, secondary plans ,	and sub-watershed plans, secondary plans,	
Environmental assessments and other studies,	Environmental assessments and other studies,	
the following vegetation protection zone	the following vegetation protection zone	
widths shall be evaluated and addressed by	widths shall be evaluated and addressed by	
Environmental Impact Statements. Other	Environmental Impact Statements. Other	
agencies, such as Conservation Authorities,	agencies, such as Conservation Authorities,	
may have different vegetation protection	may have different vegetation protection	
zone requirements.	zone requirements.	
C.3.2.2 The following uses shall be permitted	C.3.2.2 The following uses shall be permitted	
in the Neighbourhoods, Commercial and	in the Neighbourhoods, Commercial and	
Mixed Use, and Institutional designations:	Mixed Use, and Institutional designations:	
d) A n secondary additional dwelling unit shall	d) An additional dwelling unit shall be	
be permitted on a single, semi-detached or	permitted on a single, semi-detached or	
townhouse lot, provided it complies with all	townhouse lot, provided it complies with all	
applicable policies and the Zoning By-law.	applicable policies and the Zoning By-law.	
(OPA 142)	(OPA 142)	
C.3.2.4 Insert new policy and renumber	C.3.2.4 Land use compatibility between	
subsequent policies accordingly.	sensitive land uses, major facilities, major retail	
C.3.2.4 Land use compatibility between	uses and major office uses in all land use	
sensitive land uses, major facilities, major	designations shall be in accordance with	
retail uses and major office uses in all land	policy E.5.2.7.1.	
use designations shall be in accordance with		
policy E.5.2.7.1.		
C.4.2.18 Additional transportation corridors	C.4.2.18 Additional transportation corridors	
may be added to the integrated	may be added to the integrated	
transportation network in Hamilton in the	transportation network in Hamilton in the	
future. Recognizing the need to plan	future. Recognizing the need to plan	
proactively for future infrastructure	proactively for future infrastructure	
requirements and sustainable transportation	requirements and sustainable transportation	

solutions, the City supports active participation with provincial, inter-provincial and federal transportation planning studies such as the Greater Golden Horseshoe Transportation Plan and the Ontario Quebec Continental Gateway and Trade Corridor Study.

solutions, the City supports active participation with provincial, inter-provincial and federal transportation planning studies such as the Greater Golden Horseshoe Transportation Plan.

C.4.5.6 The City shall reserve or obtain right-of-way dedications as described in Schedule C-2 – Future Right-of-Way Dedications. Where a right-of-way is not described in Schedule C-2 – Future Right-of-Way Dedications, the City shall reserve or obtain dedications for right-of-ways as described in Section C.4.5.2. The aforesaid dedications shall be reserved or obtained through subdivision approval, condominium approval, land severance consent, site plan approval or by gift, bequeathment, purchase or through expropriation where necessary and feasible.

C.4.5.6 The City shall reserve or obtain right-of-way dedications as described in Schedule C-2 – Future Right-of-Way Dedications. Where a right-of-way is not described in Schedule C-2 – Future Right-of-Way Dedications, the City shall reserve or obtain dedications for right-of-ways as described in Section C.4.5.2. The aforesaid dedications shall be reserved or obtained through subdivision approval, condominium approval, consent, site plan approval or by gift, bequeathment, purchase or through expropriation where necessary and feasible.

C.4.5.6.1 The City shall require, as a condition of site plan approval, subdivision approval, condominium approval and land severance consent, that sufficient lands are conveyed to provide for a right-of-way dedication in accordance with the designated widths as set out in Section C.4.5.2 or Schedule C-2 – Future Right-of-Way Dedications. (OPA 49) (OPA 142)

C.4.5.6.1 The City shall require, as a condition of site plan approval, subdivision approval, condominium approval and consent, that sufficient lands are conveyed to provide for a right-of-way dedication in accordance with the designated widths as set out in Section C.4.5.2 or Schedule C-2 – Future Right-of-Way Dedications. (OPA 49) (OPA 142)

C.4.6 Goods Movement Network An important component of Hamilton's transportation network is an efficient system of goods and services movement, which helps attract and retain industries and business, thus contributing to the City's economy. The major goods movement facilities and corridors in Hamilton consists of provincial highways, the road network, rail, the John C. Munro Hamilton International Airport and the Port of Hamilton. The local goods movement network links to the wider inter-regional, inter-provincial, and international goods movement network as detailed shown in the Growth Plan for the Greater Golden Horseshoe and further detailed in the GGH Transportation Plan's Strategic Goods Movement Network and associated policy directions. Hamilton has access to a wide range of major goods movement facilities and corridors. These facilities and corridors form a network which contributes to making the City an ideal

C.4.6 Goods Movement Network An important component of Hamilton's transportation network is an efficient system of goods and services movement, which helps attract and retain industries and business, thus contributing to the City's economy. The major goods movement facilities and corridors in Hamilton consists of provincial highways, the road network, rail, the John C. Munro Hamilton International Airport and the Port of Hamilton. The local goods movement network links to the wider inter-regional, inter-provincial, and international goods movement network as shown in the Growth Plan for the Greater Golden Horseshoe and further detailed in the GGH Transportation Plan's Strategic Goods Movement Network and associated policy directions. Hamilton has access to a wide range of major goods movement facilities and corridors. These facilities and corridors form a network which contributes to making the City an ideal location for a "goods

Appendix "A" to Report PED24113 Page 13 of 35

location for a "goods movement gateway".	movement gateway".
C.4.8.9 Any amendment to expand the urban	C.4.8.9 Any amendment to expand the urban
boundary into the Airport Influence Area	boundary into the Airport Influence Area
designated on Schedule F G – Airport	designated on Schedule F G – Airport
Influence Area of the Rural Hamilton Official	Influence Area of the Rural Hamilton Official
Plan, shall comply with all Airport Influence	Plan, shall comply with all Airport Influence
Area policies and the Rural Hamilton Official	Area policies and the Rural Hamilton Official
Plan.	Plan.
C.5.3.11 The City shall maintain and update a	C.5.3.11 The City shall maintain and update a
Water and Wastewater Master Plan, informed	Water and Wastewater Master Plan, informed
by watershed planning or equivalent, which is	by watershed planning or equivalent, which is
supported by the policies of this Plan,	supported by the policies of this Plan,
providing direction for:	providing direction for:

Appendix "D" - Volume 1: Chapter E - Urban Systems and Designations

Proposed Change	Proposed New / Revised Policy	
Grey highlighted strikethrough text = text to be deleted	Bolded text = text to be added	
E.2.5 Major Transit Station Areas (OPA 167) A Major Transit Station Area is the area	E.2.5 Major Transit Station Areas (OPA 167) A Major Transit Station Area is the area	
including and around any existing or planned higher order transit station or stop. Within the	including and around any existing or planned higher order transit station or stop. Within the	
City, Major Transit Station Areas will include the Hamilton Centre and West Harbour GO Stations, the future Centennial Confederation	City, Major Transit Station Areas will include the Hamilton Centre and West Harbour GO Stations, the future Confederation GO Station	
GO Station and future higher order transit station areas along the priority transit corridor. (OPA 167)	and future higher order transit station areas along the priority transit corridor. (OPA 167)	
E.3.3.3 Secondary Additional dwelling units shall not be included in the calculation of residential density. (OPA 142)	E.3.3.3 Additional dwelling units shall not be included in the calculation of residential density. (OPA 142)	
E.4.7.2 The following uses shall be permitted on lands designated District Commercial on Schedule E-1 – Urban Land Use Designations: a) commercial uses including retail stores, personal services, financial establishments, live work units, medical clinics, offices, restaurants, including gas bars, car washes, and service stations; b) medical clinics and offices provided they are located above the first storey; (OPA 64) e-b) residential uses provided they are located above the first storey of a mixed use building; and, dc) accessory uses.	E.4.7.2 The following uses shall be permitted on lands designated District Commercial on Schedule E-1 – Urban Land Use Designations: a) commercial uses including retail stores, personal services, financial establishments, live work units, medical clinics, offices, restaurants, including gas bars, car washes, and service stations; b) residential uses provided they are located above the first storey of a mixed use building; and, c) accessory uses.	
E.5.2.7.1 The following provisions apply to all land use designations, as specified:	E.5.2.7.1 The following provisions apply to all land use designations, as specified:	
b) Sensitive land uses within the Neighbourhoods, Institutional or Commercial and Mixed Use designations shall be protected from the potential adverse impacts of heavy industrial uses major facilities within the lands designated Employment Area, and	b) Sensitive land uses shall be protected from the potential adverse impacts of major facilities, and major facilities shall be protected from sensitive land uses as follows: (OPA 167) i) The City shall follow provincial guidelines	
industrial uses major facilities shall be protected from sensitive land uses as follows: (OPA 167) i) The City shall have regard for follow provincial guidelines concerning land use compatibility between industrial facilities and sensitive land uses. Major facilities, and	concerning land use compatibility between industrial facilities and sensitive land uses. Major facilities, sensitive land uses, major retail uses and major office uses shall be planned and developed to avoid, or if avoidance is not possible, minimize and mitigate any potential adverse effects from odour, noise	
sensitive land uses, major retail uses and major office uses shall be planned and developed to avoid, or if avoidance is not possible, minimize and mitigate any potential adverse officets from adour, pairs and other	and other contaminants, and minimize risk to public health and safety, to ensure the long-term viability of <i>major facilities</i> in accordance with provincial guidelines, standards and	

procedures. (OPA 167)

possible, minimize and mitigate any potential adverse effects from odour, noise and other

Appendix "A" to Report PED24113 Page 15 of 35

contaminants, and minimize risk to public health and safety, to ensure the long-term viability of **major facilities** in accordance with provincial guidelines, standards and procedures. (OPA 167)

- ii) Where avoidance of impacts is not possible in accordance with Policy
- E.5.2.7.1 b) i), the City shall protect the long-term viability of existing or planned industrial, manufacturing or other uses that are vulnerable to encroachment by ensuring that the planning and development of proposed adjacent sensitive land uses are only permitted if the development of proposed adjacent sensitive land uses, major retail uses and major office uses are only permitted if the development proponent submits a Land Use Compatibility Study to the satisfaction of the City detailing that following are demonstrated in accordance with provincial guidelines, standards and procedures: (OPA 167)
- 1. there is an identified need for the proposed use; (OPA 167)
- 2. alternative locations for the proposed use have been evaluated and there are no reasonable alternative locations; (OPA 167)
- 3. adverse effects to the proposed sensitive land use are minimized and mitigated; and, (OPA 167)
- 4. potential impacts to industrial, manufacturing or other uses are minimized and mitigated. (OPA 167)

- ii) Where avoidance of impacts is not possible in accordance with Policy
- E.5.2.7.1 b) i), the City shall protect the long-term viability of existing or planned industrial, manufacturing or other uses that are vulnerable to encroachment by ensuring that the planning and development of proposed adjacent sensitive land uses are only permitted if the development of proposed adjacent sensitive land uses, major retail uses and major office uses are only permitted if the development proponent submits a Land Use Compatibility Study to the satisfaction of the City detailing that following are demonstrated in accordance with provincial guidelines, standards and procedures: (OPA 167)
- 1. there is an identified need for the proposed use; (OPA 167)
- 2. alternative locations for the proposed use have been evaluated and there are no reasonable alternative locations; (OPA 167)
- 3. adverse effects to the proposed sensitive land use are minimized and mitigated; and, (OPA 167)
- 4. potential impacts to industrial, manufacturing or other uses are minimized and mitigated. (OPA 167)

Appendix "E" – Volume 1: Chapter F – Implementation

Proposed Change	Proposed New / Revised Policy	
Grey highlighted strikethrough text = text to be deleted	Bolded text = text to be added	
Insert new policy F.1.1.8	F.1.1.8 If there is direction from Planning	
F.1.1.8 If there is direction from Planning	Committee to make changes to an Official	
Committee to make changes to an Official	Plan Amendment before it goes to Council,	
Plan Amendment before it goes to Council, or	or if staff identify minor typographical, clerical	
if staff identify minor typographical, clerical or	or formatting changes required to an Official	
formatting changes required to an Official	Plan Amendment following Planning	
Plan Amendment following Planning	Committee but prior to Council approval of	
Committee but prior to Council approval of	the implementing By-law, Staff are authorized	
the implementing By-law, Staff are authorized	to make the required changes, provided the	
to make the required changes, provided the	changes do not affect the implementation of	
changes do not affect the implementation of	the amendment, unless that is the intent of	
the amendment, unless that is the intent of	any changes directed by Planning	
any changes directed by Planning	Committee.	
Committee.		
F.1.2.7 In addition to Policies F.1.2.1 to F.1.2.6	F.1.2.7 In addition to Policies F.1.2.1 to F.1.2.6	
and Section A.2.4 – Growth Management -	and Section A.2.4 – Growth Management -	
Hamilton, secondary planning shall be	Hamilton, secondary planning shall be	
completed for lands shown as U u rban E	completed for an urban expansion area	
expansion Aareas established by a privately	established by a privately initiated	
initiated application. — Neighbourhoods and	application. An application for plan of	
Urban Expansion Area – Employment Areas	subdivision, zoning by-law amendment or	
on all Schedules to this Plan. An application	consent shall not be approved for lands	
for plan of subdivision, zoning by-law	within an urban expansion area until a	
amendment or consent to sever-shall not be	secondary plan is in effect. (OPA 185)	
approved for lands within an U urban E		
expansion Aareas until a secondary plan is in		
effect. (OPA 185)		
Policy F.1.2.8 deleted in its entirety and		
subsequent policies renumbered.		
F.1.2.8 There are six Urban Expansion Areas,		
the boundaries of which are shown on		
Appendix G - Boundaries Map, including:		
(OPA 185)		
a) Elfrida Area;		
b) Garner Road Area;		
c) Twenty Road East Area;		
d) Twenty Road West Area (divided into two		
sub-areas: Area 1, and Area 2); and,		
e) White Church Road Area.		
F.1.2.89 The following requirements shall apply	F.1.2.8 The following requirements shall apply	
to the preparation of secondary plans for the	to the preparation of secondary plans for any	
any Uurban Eexpansion Aareas established	urban expansion area established by a	
by a privately initiated application: (OPA 185)	privately initiated application: (OPA 185)	
a) The City shall undertake detailed	a) Any secondary plan for an urban	
secondary planning for all Urban Expansion	expansion area shall cover the entirety of the	
Areas.	lands located within that urban expansion	
b) Notwithstanding Policy F.1.2.9 a), should a	area.	

Appendix "A" to Report PED24113 Page 17 of 35

- privately initiated secondary plan process commence prior to the City undertaking detailed secondary planning for lands within an Urban Expansion Area or Areas, Policies F.1.2.9 c) to p) shall apply to the privately initiated Secondary Plan.
- ae) Separate secondary plans shall be prepared for each of the Urban Expansion Area.s identified on Appendix G Boundaries Map. Any secondary plan for an Uurban Eexpansion Aarea shall cover the entirety of the lands located within that Uurban Eexpansion Aarea.
- d) Notwithstanding Policy F.1.2.9 c), the Elfrida Urban Expansion Area may be comprised of multiple secondary plans. In addition, a single secondary plan may cover both subareas within the Twenty Road West Urban Expansion Area.
- **be)** All secondary planning processes for **Uu**rban **Ee**xpansion **Aa**reas shall require the implementation of a public consultation strategy that recognizes the critical role of engagement with the public at all phases of the secondary planning process.
- cf) Indigenous nations shall be engaged with at all phases of the secondary planning process.
- dg) The secondary planning for each Uurban Eexpansion Aareas shall consider opportunities to coordinate the provision of infrastructure and community facilities with other Uurban Eexpansion Aareas and adjacent areas within the urban boundary.
- eh) Secondary planning for new neighbourhoods within the Uurban Eexpansion Aareas shall emphasize the importance of public ownership over roads, parks, community facilities and other infrastructure. Development relying on privately owned condominium roads and infrastructure shall be discouraged.
- fi) Secondary planning for Uurban Eexpansion Aareas shall address the Ten Directions to Guide Development identified in Section A.2.1 Our Future Hamilton.
- gi) The following studies, amongst others, may be required to support the preparation of secondary plans for **Uu**rban **Ee**xpansion **Aa**reas:
- i) Agricultural Impact Assessment.;
- ii) Planning Justification Report;

- b) All secondary planning processes for urban expansion areas shall require the implementation of a public consultation strategy that recognizes the critical role of engagement with the public at all phases of the secondary planning process.
- c) Indigenous nations shall be engaged with at all phases of the secondary planning process.
- d) The secondary planning for urban expansion areas shall consider opportunities to coordinate the provision of infrastructure and community facilities with other urban expansion areas and adjacent areas within the urban boundary.
- e) Secondary planning for new neighbourhoods within urban expansion areas shall emphasize the importance of public ownership over roads, parks, community facilities and other infrastructure. Development relying on privately owned condominium roads and infrastructure shall be discouraged.
- f) Secondary planning for urban expansion areas shall address the Ten Directions to Guide Development identified in Section A.2.1 Our Future Hamilton.
- g) The following studies, amongst others, may be required to support the preparation of secondary plans for urban expansion areas:
- i) Agricultural Impact Assessment;
- ii) Planning Justification Report;
- iii) Commercial Needs and Impact Assessment:
- iv) Recreation Needs Assessment;
- v) Energy and Environmental Assessment Report;
- vi) Financial Impact Analysis and Financial Strategy;
- vii) Housing Report;
- viii) Public Consultation Strategy;
- ix) Servicing Master Plan;
- x) Sub-watershed Plan;
- xi) Urban Design Guidelines; and,
- xii) Transportation Management Plan / Study.
- h) The City shall identify the studies required to be submitted as part of a complete application for an Official Plan Amendment through the Formal-Consultation process.
- i) A Servicing Strategy shall be completed concurrently with the preparation of any secondary plan for an urban expansion area.

Appendix "A" to Report PED24113 Page 18 of 35

- iii) Commercial Needs and Impact Assessment;
- iv) Recreation Needs Assessment;
- v) Energy and Environmental Assessment Report;
- vi) Financial Impact Analysis and Financial Strategy;
- vii) Housing Report;
- viii) Public Consultation Strategy;
- ix) Servicing Master Plan;
- x) Sub-watershed Plan;
- xi) Urban Design Guidelines; and,
- xii) Transportation Management Plan / Study.
- hk) Where a secondary plan process is privately initiated, tThe City shall identify the studies required to be submitted as part of a complete application for an Official Plan Amendment through the Formal-Consultation process.
- ii) A Servicing Strategy shall be completed concurrently with the preparation of any secondary plan for an Uurban Eexpansion Aarea. Where possible, the Servicing Strategy should plan servicing to the local street level. im) To ensure effective coordination of
- development and infrastructure, phasing of development will be required in all Uurban Eexpansion Aareas, in accordance with the City's Staging of Development Report as approved by Council.
- kn) Council has adopted Secondary Planning Guidelines for Uurban Eexpansion Aareas which outline the required process for preparing any City initiated or privately initiated secondary plan for the Uurban Eexpansion Aareas. Secondary plan phasing, components, public engagement, and final reporting for Uurban Eexpansion Aareas shall be completed in accordance with the Guidelines. The City may revise the Secondary Plan Guidelines for Uurban Eexpansion Aareas from time to time.
- le) For privately initiated secondary plans, the City shall require the applicant to submit a final report demonstrating compliance with the Secondary Plan Guidelines for Uurban Eexpansion Aareas as part of a complete application for an Official Plan Amendment. mp) In addition to Policy F.1.2.3, the terms of reference for any City initiated or privately initiated secondary plan for an Uurban Eexpansion Aareas shall establish the

- Where possible, the Servicing Strategy should plan servicing to the local street level.
 j) To ensure effective coordination of development and infrastructure, phasing of development will be required in all urban expansion—areas, in accordance with the City's Staging of Development Report as approved by Council.
- k) Council has adopted Secondary Planning Guidelines for urban expansion areas which outline the required process for preparing any secondary plan for urban expansion areas. Secondary plan phasing, components, public engagement, and final reporting for urban expansion areas shall be completed in accordance with the Guidelines. The City may revise the Secondary Plan Guidelines for urban expansion areas from time to time. I) the City shall require the applicant to submit a final report demonstrating compliance with the Secondary Plan Guidelines for urban expansion areas as part of a complete application for an Official Plan Amendment. m) In addition to Policy F.1.2.3, the terms of reference for any secondary plan for an urban expansion areas shall establish the expected role of any existing landowner group that represents multiple landowners within an urban expansion area, and outline the management, structure and operational details of the landowner group and if applicable, procedures for sharing costs.

planning and timing of new development;

expected role of any existing landowner group that represents multiple landowners within an **Uu**rban **Ee**xpansion **Aa**rea, and outline the management, structure and operational details of the landowner group and if applicable, procedures for sharing costs. F.1.2.910 In addition to Policy F.1.2.7 and F.1.2.9 In addition to Policy F.1.2.7 and Section Section A.2.4 - Growth Management -A.2.4 - Growth Management - Hamilton, Hamilton, development within an Uurban development within an-urban expansion area Eexpansion Aarea with a completed with a completed secondary plan shall not secondary plan shall not proceed until a proceed until a landowners group consisting landowners group consisting of landowners of landowners within the urban expansion within the **Uu**rban **Ee**xpansion **Aa**rea has area has been established. The members of been established. The members of the the landowners group shall enter into a cost landowners aroup shall enter into a cost sharing agreement amonast themselves and sharing agreement amongst themselves and coordinate the phasing and staging of coordinate the phasing and staging of development within the secondary plan development within the secondary plan area. The City shall not be party to the cost area. The City shall not be party to the cost sharing agreement. The cost sharing sharing agreement. The cost sharing agreement shall equitably allocate agreement shall equitably allocate development costs associated with development costs associated with community and infrastructure facilities within community and infrastructure facilities within the secondary plan area, including but not the secondary plan area, including but not limited to parks, public spaces, roads, streetscape improvements, storm water limited to parks, public spaces, roads, streetscape improvements, storm water management facilities, utilities and schools. Individual applications for draft plan of management facilities, utilities and schools. Individual applications for draft plan of subdivision, zoning by-law amendment, and site plan approval within an Urban Expansion subdivision, zoning by-law amendment, and site plan approval within an Urban Expansion Area shall require confirmation that the Area shall require confirmation that the applicant has become a party to the cost applicant has become a party to the cost sharing agreement prior to the application sharing agreement prior to the application being deemed complete. (OPA 185) being deemed complete. (OPA 185) F.1.14.3.9 Consents for land sSeverances shall F.1.14.3.9 Consents for land severances shall not be granted for dwellings created as not be granted for dwellings created as Secondary Additional Dwelling Units -Additional Dwelling Units – Detached. (OPA Detached. (OPA 155) 155) F.1.18.1 In considering any F.1.18.1 In considering any development/redevelopment proposal, plan development/redevelopment proposal, plan of subdivision or consent to sever, Council of subdivision or consent to sever, Council shall determine whether to require the shall determine whether to require the dedication of parkland or require cash-in-lieu dedication of parkland or require cash-in-lieu of such dedication. of such dedication. F.3.6.2 The City shall use the annual, three-F.3.6.2 The City shall use the three-year year Staging of Development Report to Staging of Development Report to manage manage subdivision growth. The report shall: subdivision growth. The report shall: a) provide a document and process which a) provide a document and process which integrates the City's financial planning of integrates the City's financial planning of growth-related capital costs with land use growth-related capital costs with land use

planning and timing of **new** development for

new growth areas;

- b) ensure that growth takes place in an orderly and appropriate sequence in locations desirable to meet market demands, other growth strategies, servicing programs, and the priorities in this Plan;
- c) outline the City's intention toward the scheduling and processing of plans of subdivision for residential, employment and commercial development, and infrastructure; d) identify subdivisions which require owners to be responsible for paying for the installation of growth related. City capital
- installation of growth related, City capital works in exchange for, or as a credit towards, the payment of required development subdivided, in accordance with the Development Charges Act and the Development Charges By-law;
- e) identify subdivisions which include engineering services to be arranged through Front-ending Agreements under the Development Charges Act;
- f) provide necessary financial information for the Ten Year Capital Budget process by estimating potential development charge revenues and development charge expenditures related to new growth areas; g) when used in conjunction with the City's Vacant Lot Inventory Report, provide the necessary monitoring mechanism to determine the existing supply of serviced land to meet housing demands and to ensure the provision of a two-year supply of serviced residential land;
- h) provide the necessary monitoring mechanism to determine the existing supply of employment land to meet employment needs to ensure the provision of a serviced employment lands;
- ig) the Staging of Development Plan shall be established with consideration of criteria for determining the appropriate staging and priority for development. The criteria include:
- i) status of plans of subdivision;
- ii) provincial legislation regarding land supply, density targets, and intensification;
- iii) status of adjacent lands;
- iv) financing;
- v) serviceability; and,
- vi) market forces.
- F.3.6.3 The City's Staging of Development Report shall be prepared and approved

b) ensure that growth takes place in an orderly and appropriate sequence in locations desirable to meet market demands, other growth strategies, servicing programs, and the priorities in this Plan;

c) outline the City's intention toward the

- scheduling and processing of plans of subdivision for residential, employment and commercial development, and infrastructure; d) identify subdivisions which require owners to be responsible for paying for the installation of growth related, City capital works in exchange for, or as a credit towards, the payment of required development subdivided, in accordance with the Development Charges Act and the Development Charges By-law;
- e) identify subdivisions which include engineering services to be arranged through Front-ending Agreements under the Development Charges Act;
- f) provide necessary financial information for the Ten Year Capital Budget process by estimating potential development charge revenues and development charge expenditures related to new growth areas; g) the Staging of Development Plan shall be established with consideration of criteria for determining the appropriate staging and
- i) status of plans of subdivision;
- ii) provincial legislation regarding land supply, density targets, and intensification;

priority for development. The criteria include:

- iii) status of adjacent lands;
- iv) financing;
- v) serviceability; and,
- vi) market forces.

F.3.6.3 The City's Staging of Development Report shall be updated on a three-year

Appendix "A" to Report PED24113 Page 21 of 35

annually updated on a three-year cycle. The
City's Staging of Development Report and
the City's Capital Works Program shall
generally be prepared in concert with each
other

cycle. The City's Staging of Development Report and the City's Capital Works Program shall generally be prepared in concert with each other. Appendix "F" – Volume 1: Chapter G – Glossary

Proposed Change	Proposed New / Revised Policy
Grey highlighted strikethrough text = text to be deleted	Bolded text = text to be added
Residential Intensification: Intensification of a	Residential Intensification: Intensification of a
property, site or area which results in a net	property, site or area which results in a net
increase in residential units or	increase in residential units or
accommodation and includes:	accommodation and includes:
a) redevelopment, including the	a) redevelopment, including the
redevelopment of brownfield sites;	redevelopment of brownfield sites;
b) the development of vacant or	b) the development of vacant or
underutilized lots within previously developed	underutilized lots within previously developed
	areas:
areas; c) infill development;	c) infill development;
· ·	· · · · · · · · · · · · · · · · · · ·
d) the conversion or expansion of existing industrial, commercial and institutional	d) the conversion or expansion of existing industrial, commercial and institutional
buildings for residential use; and,	buildings for residential use; and,
e) the conversion or expansion of existing	e) the conversion or expansion of existing residential buildings to create new residential
residential buildings to create new residential units or accommodation, including	units or accommodation, including additional
secondary additional dwelling units,	dwelling units, additional dwelling units –
secondary additional dwelling units –	detached and rooming houses (PPS, 2020, as
detached and rooming houses (PPS, 2020, as	amended). (OPA 167)
amended). (OPA 167)	amended). (Of A 167)
Additional Secondary Dwelling Unit: means a	Additional Dwelling Unit: means a separate
separate and self-contained dwelling unit	and self-contained dwelling unit that is
that is accessory to and located within the	accessory to and located within the principal
principal dwelling. (OPA 142) (OPA 155)	dwelling. (OPA 142) (OPA 155)
Additional Secondary Dwelling Unit –	Additional Dwelling Unit – Detached: means
Detached: means a separate and self-	a separate and self-contained detached
contained detached dwelling unit that is	dwelling unit that is accessory to and located
accessory to and located on the same lot as	on the same lot as the principal dwelling.
the principal dwelling. (OPA 155)	(OPA 155)
Significant Habitat of Threatened or	Significant Habitat of Threatened or
Endangered Species: means that habitat, as	Endangered Species: means that habitat, as
approved by the Ministry of Northern	approved by the Ministry of the Environment,
Development, Mines, Natural Resources and	Conservation and Parks that is necessary for
Forestry, the Environment, Conservation and	the maintenance survival and/or recovery of
Parks that is necessary for the maintenance	naturally occurring or reintroduced
survival and/or recovery of naturally	populations of species at risk and where those
occurring or reintroduced populations of	areas of occurrence are occupied or
species at risk and where those areas of	habitually occupied by the species during all
occurrence are occupied or habitually	or any part(s) of its life cycle. To identify which
occupied by the species during all or any	species are threatened or endangered, the
part(s) of its life cycle. To identify which	City will refer to the Species at Risk in Ontario
species are threatened or endangered, the	list O. Reg. 230/08: SPECIES AT RISK IN
City will refer to the Species at Risk in Ontario	ONTARIO LIST that is prepared and updated
list O. Reg. 230/08: SPECIES AT RISK IN	by the Ministry of the Environment,
ONTARIO LIST that is prepared and updated	Conservation and Parks. The City may
by the Ministry of Northern Development,	collaborate with the Province during the early
Mines, Natural Resources and Forestry the	stages of the planning process, to ensure that
ine	I stuges of the planning process, to ensure mai

Appendix "A" to Report PED24113 Page 23 of 35

Environment, Conservation and Parks. The City may collaborate with the Province during the early stages of the planning process, to ensure that the significant habitat of threatened or endangered species on lands affected by or contiguous to any proposed development or site alteration is properly evaluated and identified.

the significant habitat of threatened or endangered species on lands affected by or contiguous to any proposed development or site alteration is properly evaluated and identified.

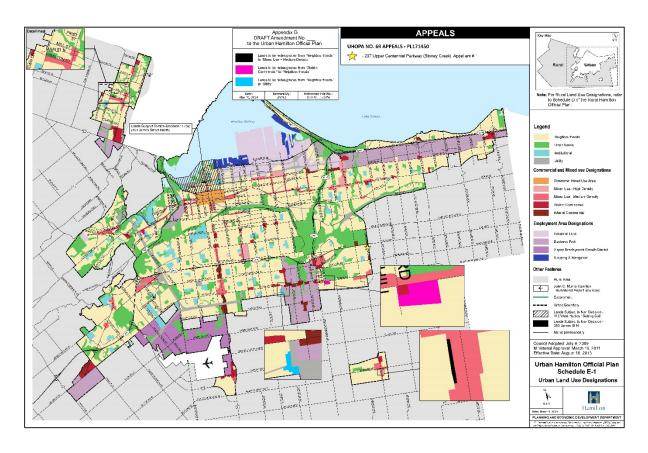
Specialty crop areas: Areas designated using guidelines developed by the Province, as amended from time to time. In these areas, specialty crops are predominantly grown such as tender fruits (peaches, cherries, plums), grapes, other fruit crops, vegetable crops, greenhouse crops, and crops from agriculturally developed organic soil usually resulting from:

- a) soils that have suitability to produce specialty crops, or lands that are subject to special climatic conditions, or a combination of both;
- b) farmers skilled in the production of specialty crops; and
- c) a long-term investment of capital in areas such as crops, drainage, infrastructure and related facilities and services to produce, store or process specialty crops (PPS, 2020).

Specialty crop areas: Areas designated using guidelines developed by the Province, as amended from time to time. In these areas, specialty crops are predominantly grown such as tender fruits (peaches, cherries, plums), grapes, other fruit crops, vegetable crops, greenhouse crops, and crops from agriculturally developed organic soil usually resulting from:

- a) soils that have suitability to produce specialty crops, or lands that are subject to special climatic conditions, or a combination of both:
- b) farmers skilled in the production of specialty crops; and
- c) a long-term investment of capital in areas such as crops, drainage, infrastructure and related facilities and services to produce, store or process specialty crops (PPS, 2020).

Appendix "A" to Report PED24113 Page 24 of 35



Appendix "H" – Volume 2: Chapter B-4 – Flamborough Secondary Plans

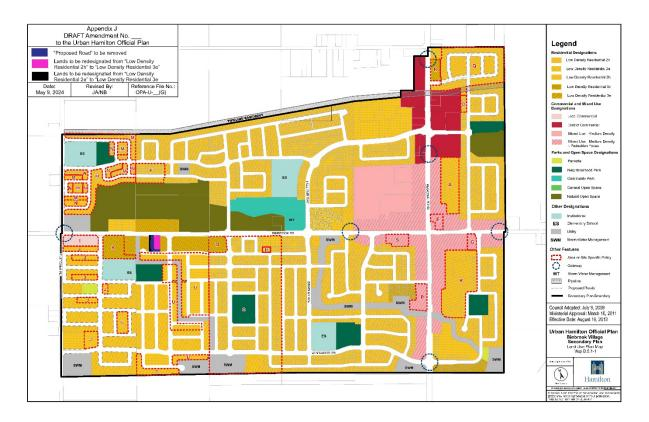
Proposed Change	Proposed New / Revised Policy
Grey highlighted strikethrough text = text to be deleted	Bolded text = text to be added
B.4.3.14.4 Staging of Development	B.4.3.14.4 Staging of Development
In addition to Section F.3.6 - Staging of	In addition to Section F.3.6 - Staging of
Development of Volume 1, and the City's	Development of Volume 1, and the City's
Staging of Development Program, the	Staging of Development Program, the
following policies shall guide the staging of	following policies shall guide the staging of
development within the Waterdown South	development within the Waterdown South
Secondary Plan area:	Secondary Plan area:
e) Until Burke Street is connected to Mountain	e) Until Burke Street is connected to Mountain
Brow or Skinner Road is extended easterly to	Brow or Skinner Road is extended easterly to
Dundas Street, a maximum of 250 residential	Dundas Street, a maximum of 250 residential
units located north of the intersection of Burke	units located north of the intersection of Burke
Street and Skinner Road Skinner Road may be	Street and Skinner Road may be constructed
constructed within the Waterdown South	within the Waterdown South Secondary Plan
Secondary Plan area, Additional	area, Additional development beyond 250
development beyond 250 units may be	units may be permitted subject to Policy
permitted subject to Policy B 4 3 14 2 c)	B 4 3 14 2 c)

Appendix "A" to Report PED24113 Page 26 of 35

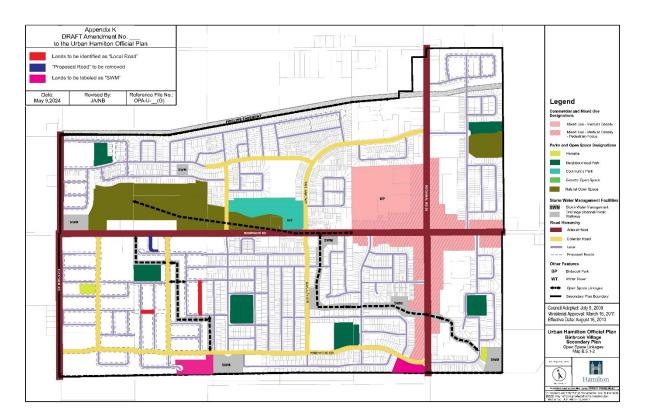
Appendix "I" – Volume 2: Chapter B-6 – Hamilton Secondary Plans

Proposed Change	Proposed New / Revised Policy
Grey highlighted strikethrough text = text to be deleted	Bolded text = text to be added
B.6.1.4.4 Transfers of development rights may	B.6.1.4.4 Transfers of development rights may
be accommodated within the Downtown	be accommodated within the Downtown
Hamilton Secondary Plan area, subject to	Hamilton Secondary Plan area, subject to
land use regulations through the Zoning By-	land use regulations through the Zoning By-
law. In no case shall the Transfer of	law. In no case shall the Transfer of
development rights allow building heights	development rights allow building heights
exceeding the maximum building height	exceeding the maximum building height
permissions in accordance with Policies	permissions in accordance with Policies
6.1.4.5 a) and c) , 6.1.4.12 and established in	6.1.4.5, 6.1.4.12 and established in the
the implementing Zoning By-law. Transfers of	implementing Zoning By-law. Transfers of
development rights may be undertaken to	development rights may be undertaken to
achieve the following policy objectives:	achieve the following policy objectives:

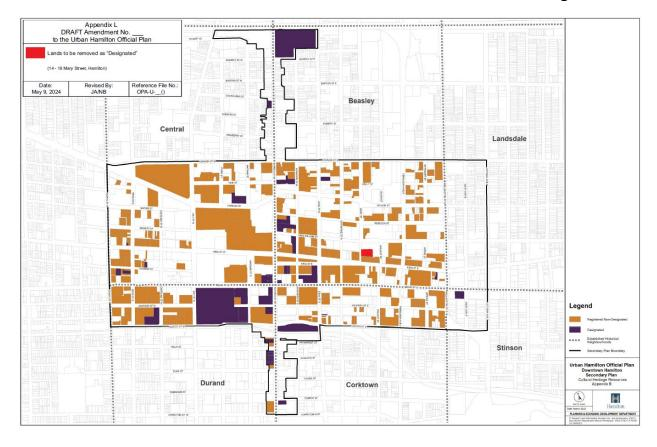
Appendix "A" to Report PED24113 Page 27 of 35



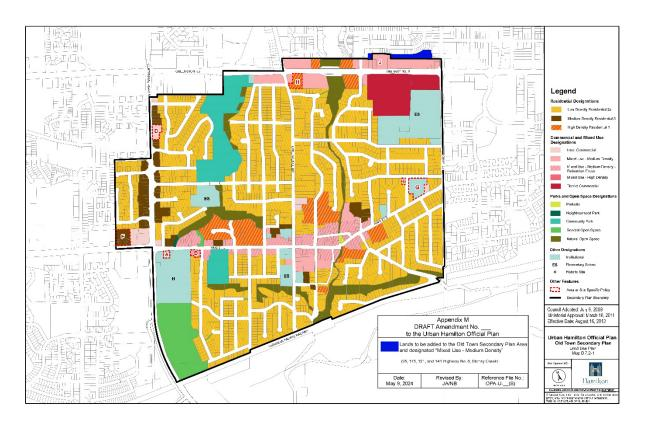
Appendix "A" to Report PED24113 Page 28 of 35



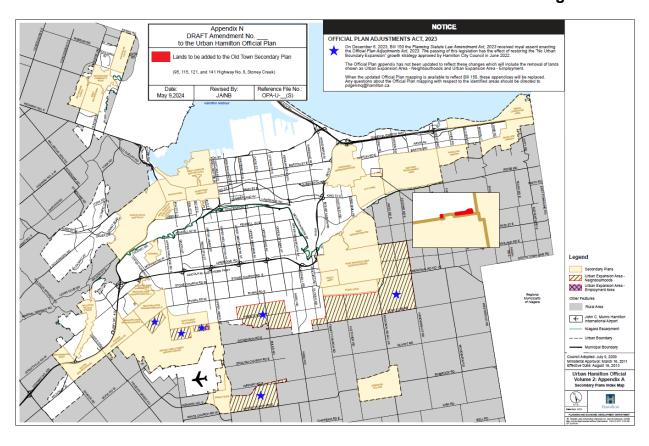
Appendix "A" to Report PED24113 Page 29 of 35



Appendix "A" to Report PED24113 Page 30 of 35



Appendix "A" to Report PED24113 Page 31 of 35



Appendix "O" – Volume 3: Chapter C – Urban Site Specific Policies

Proposed Change

l .

Proposed New / Revised Policy Bolded text = text to be added

Grey highlighted strikethrough text = text to be deleted

UHC-12 Lands located at 1725 Stone Church Road East, 130 & 140 Mud Street East, former City of Hamilton (OPA 167)

- 1.0 In addition to Section E.4.0 Commercial and Mixed Use Designations, the following policies apply:
- a) Notwithstanding policies E.4.7.2 and E.4.7.9, sensitive land uses such as, but not limited to live work units, daycare uses, and residential uses shall not be permitted; and,
- b) As part of a complete Application for development, an Architectural and Urban Design Guidelines document shall be prepared and submitted to the satisfaction of the City, describing the overall community structure of the subject lands and providing built form and landscaping guidelines to ensure that the physical design of the site is consistent with the overall intended character and design vision for the neighbouring Heritage Greene lands to the east. Specifically, the guidelines should address private and public realm components, including streetscape design, connectivity and enhancement of the pedestrian network, and the physical design of any proposed open space and built form. The submitted Architectural and Urban Design Guidelines shall also address policy **B**←.3.3 - Urban Design Policies, and the City's Site Plan Guidelines.

UHN-2831 Lands located at 85 Division Street and 77-79 Merchison Avenue, former City of Hamilton (OPA 167)

1.0 In addition to Section E.3.0 –
Neighbourhoods Designation of Volume 1, at the development stage, any future redevelopment of the parcels with sensitive land uses will require demonstration of compatibility with adjacent uses, including but not limited to a Detailed Noise Control Study, Land Use Compatibility Study, implementation of noise mitigation measures as deemed appropriate by the City, Record of Site Condition (if required) and compliance with all provincial compatibility guidelines. The Applicant will also be required

UHC-12 Lands located at 1725 Stone Church Road East, 130 & 140 Mud Street East, former City of Hamilton (OPA 167)

- 1.0 In addition to Section E.4.0 Commercial and Mixed Use Designations, the following policies apply:
- a) Notwithstanding policies E.4.7.2 and E.4.7.9, sensitive land uses such as, but not limited to live work units, daycare uses, and residential uses shall not be permitted; and,
- b) As part of a complete Application for development, an Architectural and Urban Design Guidelines document shall be prepared and submitted to the satisfaction of the City, describing the overall community structure of the subject lands and providing built form and landscaping guidelines to ensure that the physical design of the site is consistent with the overall intended character and design vision for the neighbouring Heritage Greene lands to the east. Specifically, the guidelines should address private and public realm components, including streetscape design, connectivity and enhancement of the pedestrian network, and the physical design of any proposed open space and built form. The submitted Architectural and Urban Design Guidelines shall also address policy B.3.3 - Urban Design Policies, and the City's Site Plan Guidelines.

UHN-31 Lands located at 85 Division Street and 77-79 Merchison Avenue, former City of Hamilton (OPA 167)

1.0 In addition to Section E.3.0 – Neighbourhoods Designation of Volume 1, at the development stage, any future redevelopment of the parcels with sensitive land uses will require demonstration of compatibility with adjacent uses, including but not limited to a Detailed Noise Control Study, Land Use Compatibility Study, implementation of noise mitigation measures as deemed appropriate by the City, Record of Site Condition (if required) and compliance with all provincial compatibility guidelines. The Applicant will also be required

to investigate a Class 4 Noise Area classification under the NPC-300 guidelines of the Province.

UHN-2932 Lands located at 286 Sanford Avenue North and 42 Westinghouse Avenue, former City of Hamilton (OPA 167)

1.0 Notwithstanding Policy E.3.2.3 of Volume 1, residential uses and other sensitive land uses are prohibited until a Noise Impact Study, Land Use Compatibility Study, and any other required studies are submitted to the satisfaction of the City.

2.0 Notwithstanding Policy E.3.8.8 a) of Volume 1, the existing office building at 286 Sanford Ave. North is permitted to have office floor area in excess of 500 square metres.

UHN-3033 Lands located at 390 Victoria Avenue North, former City of Hamilton (OPA 167)

1.0 Notwithstanding Policy E.3.2.3 of Volume 1, the development of the lands for sensitive land uses shall be prohibited.

UHN-37 186 Hunter Street East, Hamilton 1.0 Notwithstanding Section B.3.2.5, no condominium conversions shall be permitted for any units where the rent is set at 30% of the household income for the 60th percentiles of incomes in the area (as determined by StatsCan), which represents 25% of the proposed unit count, for a minimum of 20 years to implement a Settlement Decision at the Ontario Land Tribunal (OLT-22-004063).

HUNTER ST E

FRGUS ON AV ST

GROVE ST

Site Specific Area R-X+UHN-37:
186 Hunter Street East, Hamilton

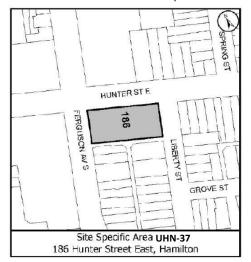
UFN-5 Lands located on a portion of 329 and 345 Parkside Drive, Flamborough (OPA 167)

to investigate a Class 4 Noise Area classification under the NPC-300 guidelines of the Province.

UHN-32 Lands located at 286 Sanford Avenue North and 42 Westinghouse Avenue, former City of Hamilton (OPA 167) 1.0 Notwithstanding Policy E.3.2.3 of Volume 1, residential uses and other sensitive land uses are prohibited until a Noise Impact Study, Land Use Compatibility Study, and any other required studies are submitted to the satisfaction of the City. 2.0 Notwithstanding Policy E.3.8.8 a) of Volume 1, the existing office building at 286 Sanford Ave. North is permitted to have office floor area in excess of 500 square metres.

UHN 33 Lands located at 390 Victoria Avenue North, former City of Hamilton (OPA 167) 1.0 Notwithstanding Policy E.3.2.3 of Volume 1, the development of the lands for sensitive land uses shall be prohibited.

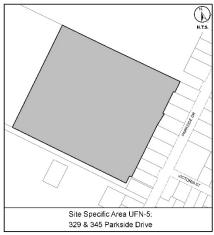
UHN-37 186 Hunter Street East, Hamilton 1.0 Notwithstanding Section B.3.2.5, no condominium conversions shall be permitted for any units where the rent is set at 30% of the household income for the 60th percentiles of incomes in the area (as determined by StatsCan), which represents 25% of the proposed unit count, for a minimum of 20 years to implement a Settlement Decision at the Ontario Land Tribunal (OLT-22-004063).



UFN-5 Lands located on a portion of 329 and 345 Parkside Drive, Flamborough (OPA 167)

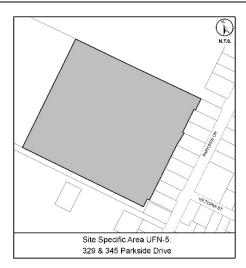
Appendix "A" to Report PED24113 Page 34 of 35

Insert Inset Map:



. . .

4.0 Through future development of the subject lands, if potential adverse impacts on any nearby agricultural operations are identified and cannot be avoided, they will be minimized and mitigated to the extent feasible.



. . .

4.0 Through future development of the subject lands, if potential adverse impacts on any nearby agricultural operations are identified and cannot be avoided, they will be minimized and mitigated to the extent feasible.

Appendix "A" to Report PED24113 Page 35 of 35

