

#### WELCOME TO THE CITY OF HAMILTON

## PLANNING COMMITTEE

August 13, 2024

### PED24133 - (ZAC-24-017)

Application for a Zoning By-law Amendment for Lands Located at 32 Sandbeach Drive, Stoney Creek.

Presented by: Dhruv Mehta





**SUBJECT PROPERTY** 



32 Sandbeach Drive, Stoney Creek



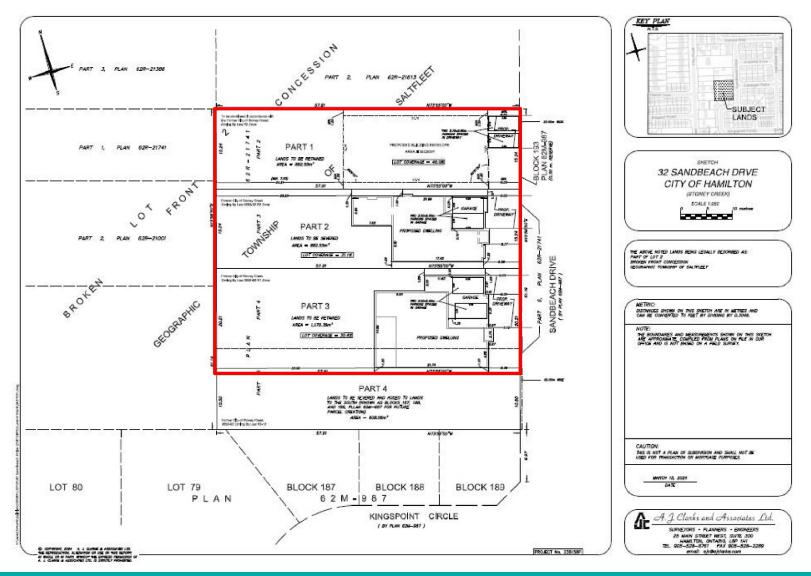


#### GRACEHILL DR 576 575 12 572 24 ND 573 R1 R2-45 28 27 571 RR SANDBEACH DR-CARDIGAN PL 569 562 12 16 FALCON RD 560 R1-12 76 72 565 R1-13 R3-12-H R4-18 R1-12 R3-12 563 KINGSPOINT CL 88 90 75 556 45 71 KINGSTON RD RR ND RM2-6 41 R3-12 3 5 7 9 552 559 H Site Location **Location Map** Hamilton PLANNING AND ECONOMIC DEVELOPMENT DEPARTMENT File Name/Number: Date: ZAC-24-017 May 27, 2024 Scale: Planner/Technician: Appendix "A" DM/AL N.T.S Subject Property 32 Sandbeach Drive, Stoney Creek Change in Zoning from the Existing Neighbourhood Development "ND" Zone to the Single Residential "R1" Zone, Single Residential "R2" Zone, and Single Residential "R3-12" Zone, Modified, to facilitate provisional consent approval SC/B-22:114 (1) Key Map - Ward 10

### PED24133 Appendix A

#### PED24133

#### Appendix C



### PED24133 Appendix C





9'-0" Second Floor Ceiling Height 10'-0" Main Floor Ceiling Height 9'-0" Basement Floor Ceiling Height



#### PED24133 Appendix C





#### PED24133

#### Appendix C







Subject Lands with a west view of the detached dwellings








North view of Subject Lands and neighbouring detached dwellings





North view of Subject Lands and neighbouring detached dwellings





**South view of vacant Subject Lands** 






**PED24133** Photo 5

A view of vacant lots on the south and detached dwellings







A view of the neighbouring detached dwellings in the south





A view of vacant lots on the south and detached dwellings





View of the east and detached dwellings





# THANK YOU FOR ATTENDING

THE CITY OF HAMILTON PLANNING COMMITTEE