

WELCOME TO THE CITY OF HAMILTON

PLANNING COMMITTEE

November 5, 2024

PED24206 — (ZAC-24-022 & UHOPA-24-007 & 25T-202402)

Applications for an Official Plan Amendment, Zoning By-law Amendment, and Draft Plan of Subdivision for Lands Located at 286 Lewis Road, Stoney Creek.

Presented by: Mark Michniak





SUBJECT PROPERTY



286 Lewis Road, Hamilton





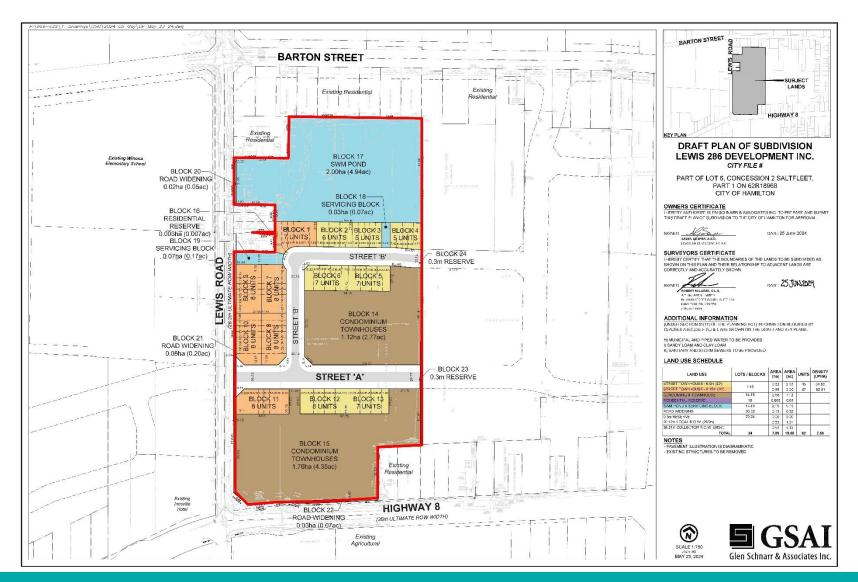
1188 1178 1178 M3 BARTONST R4-37 IS 301 R4-36 279 AS 275 - P5 R4-35 -RR-2 - P1 R1-3 -1189 1187 1185 1185 AS RR-R1-2-1206 1200 1139 HC1143 A1 Site Location **Location Map** Hamilton PLANNING AND ECONOMIC DEVELOPMENT DEPARTMENT File Name/Number: Date: ZAC-24-022 & UHOPA-24-007 & 25T-202402 August 1, 2024 Scale: Planner/Technician: Appendix "A" N.T.S MM/AL Subject Property 286 Lewis Road Key Map - Ward 10 (1)

PED24206 Appendix A



PED24206

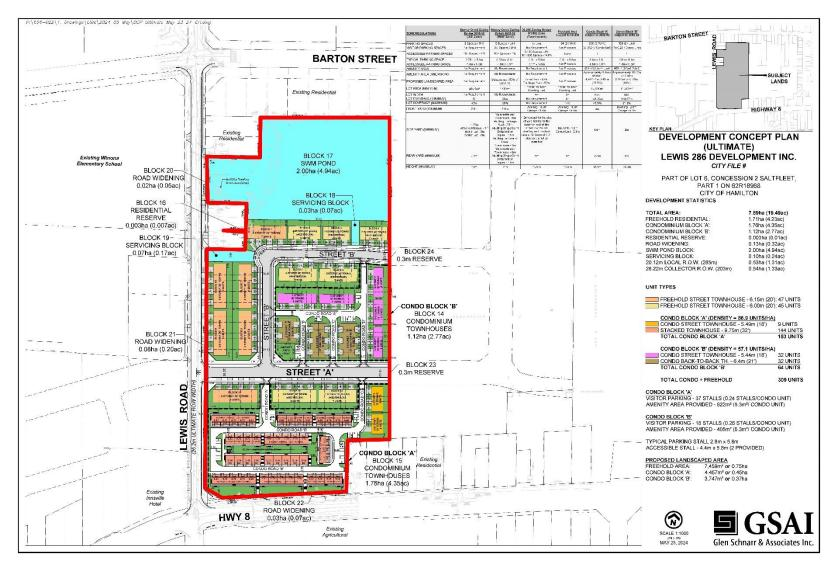
Appendix B





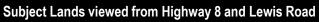
PED24206

Appendix C













Subject Lands viewed from Lewis Road





Winona Elementary School located to the west







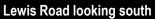




Lewis Road looking north







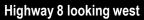




Highway 8 looking east











Adjacent lands located to the north





THANK YOU FOR ATTENDING

THE CITY OF HAMILTON PLANNING COMMITTEE