City of Hamilton - Heritage Permit Application Note Sheet

Address: Public Right-of-Way Behind 9 Victoria Street, Dundas (Cross-Melville HCD,

Part V)

Permit Number: HP2024-042

Owner: City of Hamilton

Applicant/Agent: Ian Hoaran, Forestry Investigator, City of Hamilton

Description of proposed alterations:

Removal of one dead maple tree in the rear alley (City-owned).

Reasons for proposed alterations:

- The tree to be removed is rotting and was identified as a safety hazard by City of Hamilton Forestry staff.
- The tree is located in the unassumed public right-of-way behind 9 Victoria Street within the boundaries of the Cross-Melville Heritage Conservation District and is visible from Victoria Street.

Documentation submitted with application:

- Heritage Permit application form
- Photos
- Homeowner inquiry

Draft Conditions for Consideration:

☐ That any minor changes to the proposed tree removal following approval shall be submitted, to the satisfaction and approval of the Director of Planning and Chief Planner, prior to the commencement of any alterations.

Relevant Cross-Melville HCD Policies (By-law No. 3899-90)

3.5 Objectives: Landscape and Urban Design

- To maintain and conserve tree plantings within the area;
- To enhance public spaces such as roads and sidewalks with sympathetic surface treatment and landscaping; and
- To minimize any adverse effects to public undertakings within the district on significant landscape features such as trees and grassed areas.

Photographs

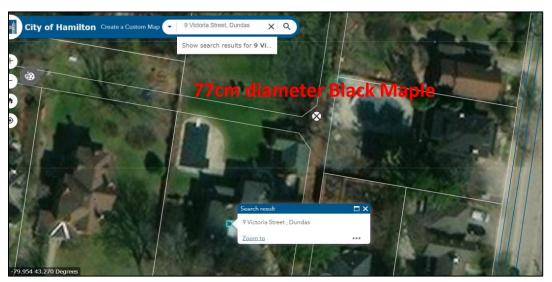


Figure 1: Location of Black Maple to be removed




Figure 2: View of tree from public right of way



Figure 3: View of black maple tree from 9 Victoria Street (backyard)




Figure 4: Another view of the black maple tree from 9 Victoria Street



Figure 5: Close up of black maple tree