## **Photographs**

All images taken by City of Hamilton staff on February 9, 2024, unless otherwise noted.




Figure 1: South Elevation of subject property (Realtor.com, Retrieved February 8, 2024 from <a href="https://www.realtor.ca/real-estate/26054415/2251-rymal-road-e-hamilton">https://www.realtor.ca/real-estate/26054415/2251-rymal-road-e-hamilton</a>)



Figure 2: East elevation.



Figure 3: West elevation.



Figure 4: Detail view of south elevation.




Figure 5: Detail view of window and buttresses on south elevation.



Figure 6: Detail view of rose window on south elevation.



Figure 7: Detail view of carved brackets on south elevation.



Figure 8: Detail view of archway over entrance on south elevation.



Figure 9: Southeast corner of subject property.




Figure 10: Detail view of east elevation.



Figure 11: Detail view of east elevation.



Figure 12: Aerial view showing physical context of subject property. (Realtor.com, Retrieved February 8, 2024 from <a href="https://www.realtor.ca/real-estate/26054415/2251-rymal-road-e-hamilton">https://www.realtor.ca/real-estate/26054415/2251-rymal-road-e-hamilton</a>)



Figure 13: Looking northwest from Rymal Road East (City of Hamilton, 2013)



Figure 14: Front facade (City of Hamilton, 2013)



Figure 15: Side (west) facade (City of Hamilton, 2013)



Figure 16: Former Elfrida Church (Hamilton Public Library, Special Collections, c. 1952)