## **Photographs**

All photographs taken by City of Hamilton staff on January 20, 2025, unless otherwise noted.



Figure 1: Front (north) elevation of subject property. Google Earth, January 2025.



Figure 2: Detail view of front (north) elevation.




Figure 3: Detail view of main entrance on front (north) elevation.



Figure 4: Detail view of doorway.



Figure 5: Detail view of windows.




Figure 6: Detail view of secondary entrance on front (north) elevation.




Figure 7: Detail view of pilaster.




Figure 8: Detail view of Ionic capital.



Figure 9: Detail view of pediment and acroterion. City of Hamilton staff, September 2011.



Figure 10: Detail view of date stones.



Figure 11: Detail view of side (east) elevation. Google Earth, January 2025.




Figure 12: First-Pilgrim United Church, 1913. The Hamilton Spectator, April 12, 1913.