COMMITTEE OF ADJUSTMENT



City Hall, 5th floor, 71 Main Street West, Hamilton, ON L8P 4Y5
Telephone (905) 546-2424, ext. 4221

E-mail: cofa@hamilton.ca

NOTICE OF PUBLIC HEARING Minor Variance

You are receiving this notice because you are either:

- Assessed owner of a property located within 60 metres of the subject property
- Applicant/agent on file, or
- Person likely to be interested in this application

APPLICATION	A-25:026	SUBJECT	505 Glover Road, Stoney Creek
NO.:		PROPERTY:	·
ZONE:	R2 (Low Density Residential –	ZONING BY-	Hamilton Zoning By-law 05-200,
	Large Lot)	LAW:	as Amended by By-law 24-051

APPLICANTS: Owner: Milos Manojlovic

Agent: Stephen Mauro

The following variances are requested:

- 1.A minimum Rear Yard Setback of 0.42 metres shall be provided instead of the minimum required Rear Yard setback of 1.2 metres.
- 2. A minimum Side Yard Setback of 0.15 metres shall be provided instead of the minimum required Side Yard setback of 1.2 metres.

PURPOSE & EFFECT: To facilitate the construction of a 47.6 m² accessory building at the rear of the property.

This Notice must be posted by the owner of any land which contains seven or more residential units so that it is visible to all residents.

This application will be heard by the Committee as shown below:

DATE:	Thursday, March 27, 2025
TIME:	1:30 p.m.
PLACE:	Via video link or call in (see attached sheet for details)
	City Hall Council Chambers (71 Main St. W., Hamilton)
	To be streamed (viewing only) at
	www.hamilton.ca/committeeofadjustment

For more information on this matter, including access to drawings illustrating this request and other information submitted:

A-25:026

- Visit www.hamilton.ca/committeeofadjustment
- Visit Committee of Adjustment staff at 5th floor City Hall, 71 Main St. W., Hamilton

PUBLIC INPUT

Written: If you would like to submit written comments to the Committee of Adjustment you may do so via email or hardcopy. Please see attached page for complete instructions, written comments must be received no later than noon March 25, 2025

Orally: If you would like to speak to this item at the hearing you may do so via video link, calling in, or attending in person. Please see attached page for complete instructions, registration to participate virtually must be received no later than noon March 26, 2025

FURTHER NOTIFICATION

If you wish to be notified of future Public Hearings, if applicable, regarding A-25:026, you must submit a written request to cofa@hamilton.ca or by mailing the Committee of Adjustment, City of Hamilton, 71 Main Street West, 5th Floor, Hamilton, Ontario, L8P 4Y5.

If you wish to be provided a Notice of Decision, you must attend the Public Hearing and file a written request with the Secretary-Treasurer by emailing cofa@hamilton.ca or by mailing the Committee of Adjustment, City of Hamilton, 71 Main Street West, 5th Floor, Hamilton, Ontario, L8P 4Y5.



DATED: March 10, 2025

Jamila Sheffield, Secretary-Treasurer Committee of Adjustment Information respecting this application is being collected under the authority of the Planning Act, R.S.O., 1990, c. P. 13. All comments and opinions submitted to the City of Hamilton on this matter, including the name, address, and contact information of persons submitting comments and/or opinions, will become part of the public record and will be made available to the Applicant and the general public, and may include posting electronic versions.



COMMITTEE OF ADJUSTMENT

City Hall, 5th floor, 71 Main Street West, Hamilton, ON L8P 4Y5
Telephone (905) 546-2424, ext. 4221

E-mail: cofa@hamilton.ca

PARTICIPATION PROCEDURES

Written Submissions

Members of the public who would like to participate in a Committee of Adjustment meeting are able to provide comments in writing advance of the meeting. Comments can be submitted by emailing cofa@hamilton.ca or by mailing the Committee of Adjustment, City of Hamilton, 71 Main Street West, 5th Floor, Hamilton, Ontario, L8P 4Y5. Comments must be received by noon on the date listed on the Notice of Public Hearing.

Comments are available the Tuesday prior to the Hearing and are available on our website: www.hamilton.ca/committeeofadjustment

Oral Submissions

Members of the public are also able to provide oral comments regarding Committee of Adjustment Hearing items by participating Virtually through Webex via computer or phone or by attending the Hearing In-person. Participation Virtually requires pre-registration in advance. Please contact staff for instructions if you wish to make a presentation containing visual materials.

1. Virtual Oral Submissions

Interested members of the public, agents, and owners **must register by noon on the day listed on the Notice of Public Hearing to** participate Virtually.

To register to participate Virtually by Webex either via computer or phone, please contact Committee of Adjustment staff by email cofa@hamilton.ca. The following information is required to register: Committee of Adjustment file number, hearing date, name and mailing address of each person wishing to speak, if participation will be by phone or video, and if applicable the phone number they will be using to call in.

A separate registration for each person wishing to speak is required. Upon registering for a meeting, members of the public will be emailed a link for the Webex meeting one business day before the Hearing. Only those registered will be called upon to speak.

2. In person Oral Submissions

Interested members of the public, agents, and owners who wish to participate in person may attend Council Chambers on the date and time listed on the Notice of Public Hearing. Please note, you will be required to provide your name and address for the record. It is advised that you arrive **no less than 10 minutes** before the time of the Public Hearing as noted on the Notice of Public Hearing.

We hope this is of assistance and if you need clarification or have any questions, please email cofa@hamilton.ca.

Please note: Webex (video) participation requires either a compatible computer or smartphone and an application (app/program) must be downloaded by the interested party in order to participate. It is the interested party's responsibility to ensure that their device is compatible and operating correctly prior to the Hearing.

RATIONALE

- THE ADDITION OF A CABANA AND COVERED PATIO WILL NOT IMPEDE ON NEIGHOUBRING PROPERTIES GIVEN THAT THE PROPERTY IS A CORNER LOT THIS PROJECT SERVES AS AN ENHANCEMENT TO THE EXISTING PROPERTY, ENSURING THE NEW STRUCTURES COMPLEMENT THE CURRENT HOME WITHOUT OVERWHELMING THE SITE OR NEIGHBORHOOD.
- THE PROPOSED ADDITION WILL NOT IMPACT EXISTING PARKING REQUIREMENTS. THE GARAGE AND DRIVEWAY REMAIN UNCHANGED, MAINTAINING FULL COMPLIANCE WITH CURRENT ZONING REGULATIONS FOR PARKING.

STREETSCAPE COMPATIBILITY

- AS DEMONSTRATED IN THE ACCOMPANYING DIAGRAMS, THE PROPOSED CABANA WILL HAVE A MINIMAL IMPACT ON THE STREETSCAPE OF WATERSHORE DRIVE, MAINTAINING THE VISUAL RHYTHM AND CHARACTER OF THE NEIGHBORHOOD. GIVEN THAT THE CORNER LOT IS ALREADY FENCED.
- THE CABANA IS DESIGNED WITH A LOW HEIGHT AND MODEST FORM, RISING LESS THAN 1 METER ABOVE THE EXISTING FENCE, ENSURING IT BLENDS SEAMLESSLY WITH THE SURROUNDING PROPERTIES AND DOES NOT DOMINATE THE VISUAL LANDSCAPE.
- MATURE TREES ALONG WATERSHORE DRIVE AND BETWEEN THE PROPERTY AND THE NEIGHBORING LOT TO THE WEST ACT AS NATURAL BUFFERS, PROVIDING PRIVACY AND MINIMIZING ANY VISUAL IMPACT FROM BOTH THE STREET AND ADJACENT PROPERTIES.
- THE ADDITION WILL PRESERVE THE NEIGHBORHOOD AESTHETIC, AS THE TREES AND LANDSCAPING OFFER SUFFICIENT COVERAGE, MAKING THE CABANA DISCREET AND HARMONIOUS WITH THE EXISTING ENVIRONMENT.









Chamberlain Architect Services Limited

5096 South Service Road Suite 103 Burlington, Ontario L7L 5H4 CANADA

Tel: 905.631.7777 Fax: 905.631.7717


www.chamberlainipd.com

www.cnamberiainipd.com

NO. ISSUED



DATE



PROJECT NAME

ACCESSORY BUILDING

PROJECT ADDRESS
505 GLOVER RD,
STONEY CREEK,
HAMILTON, ON
SHEET NAME

RATIONALE

PROJECT NO.:

XX DRAWN BY

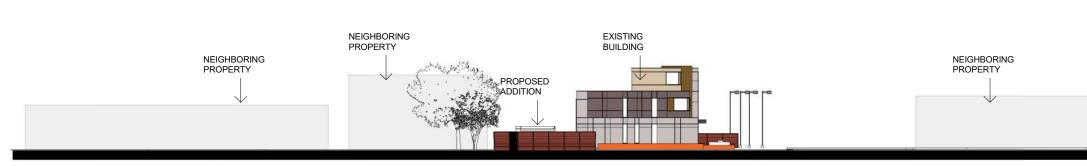
Author PLOT DATE 09/09/11

As indicated

73 IIIUIC

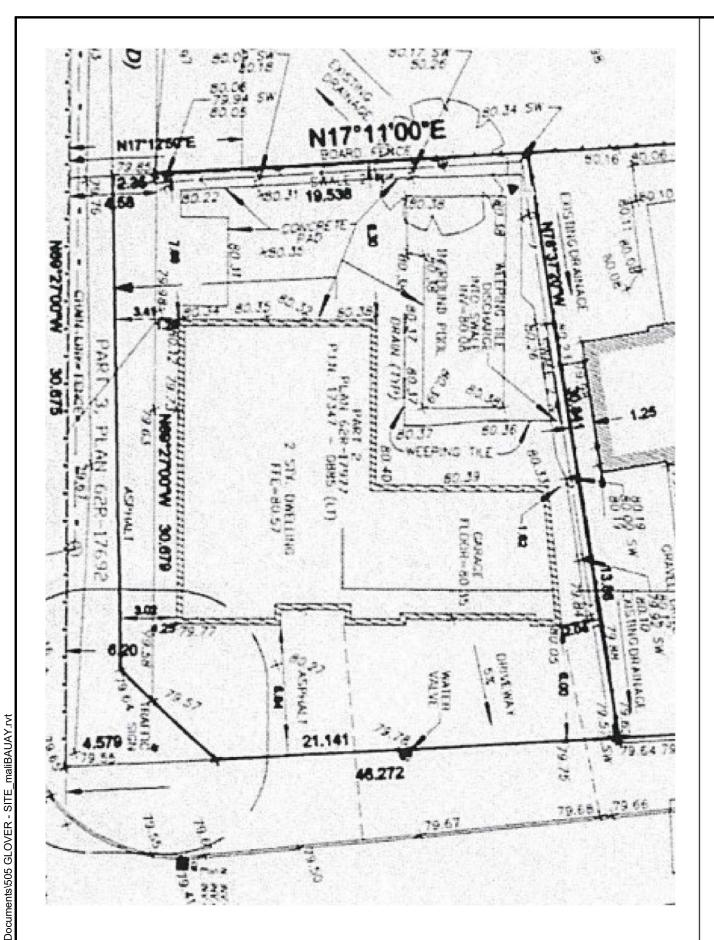
P1.0





STREETSCAPE ELEVATION

1:500



SITE PLAN LEGEND

PROPERTY LINE
PROPERTY LINE
LANDSCAPE SETBACK LINE
PASSEMENT LINE

PROPOSED BUILDING

EXISTING BUILDING

GENERAL PROVISIONS

Zone LOW DENSITY RESIDENTIAL - R2 City of Hamilton Zoning By-law No. 05-200

ZONING DATA	REQUIRED	EXISTING	PROPOSED
MIN FRONT YARD	4 m	10.01 m	10.01 m
MIN REAR YARD	7.5 m	7.72 m	0.42 m
MIN INTERIOR SIDE YARD	2 m	1.71 m	1.71 m
MIN EXTERIOR SIDE YARD	2 m	1.18 m	0.17 m
MIN LOT AREA	630 sqm	790.15 sqm	790.15 sqm
MIN LOT WIDTH	18 m	24.23 m	24.23 m
MAX LOT COVERAGE	35%	26.51%	32.53%
BUILDING HEIGHT MAX	10.5 m	10.6	10.6 m
MIN LANDSCAPE AREA	40%	73.49%	67.47%



Chamberlain Architect Services Limited


5096 South Service Road Suite 103 Burlington, Ontario L7L 5H4 CANADA

Tel: 905.631.7777 Fax: 905.631.7717

www.chamberlainipd.com

NO. ISSUED DATE





PROJECT NAME

ACCESSORY BUILDING

505 GLOVER RD, STONEY CREEK, HAMILTON, ON SHEET NAME

SITE PLAN - EXISTING

PROJECT NO.:

XX

DRAWN BY

Author

Author PLOT DATE 09/09/11

SCALE

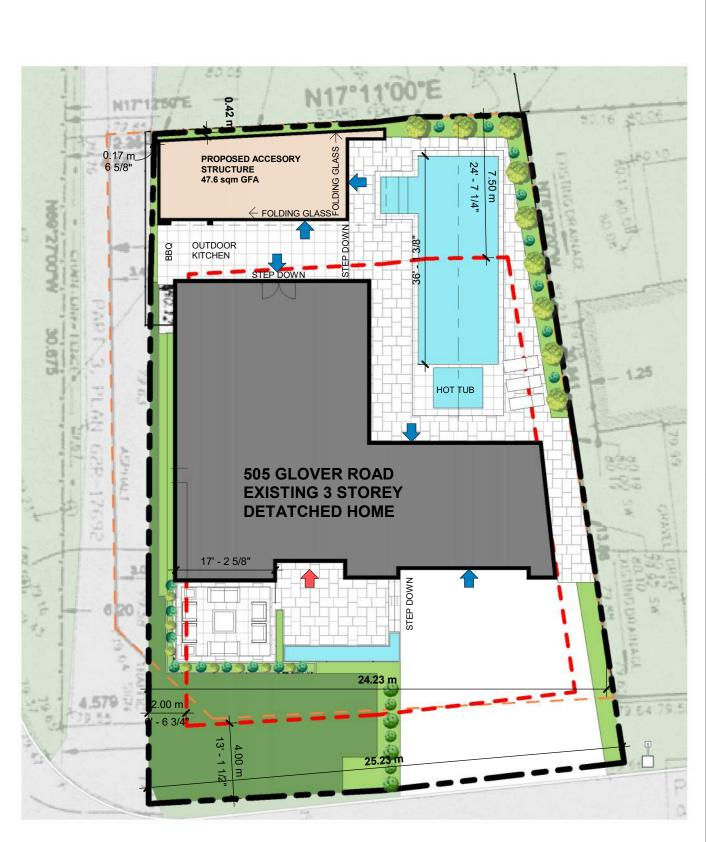
As indicated

DRAWING:

P1.1

SITE PLAN - EXISTING

1:200



SITE PLAN LEGEND

ENTRANCE / EXIT

PRI BUI

PROPERTY LINE

BUILDING SETBACK LINELANDSCAPE SETBACK LINEEASEMENT LINE

PROPOSED BUILDING

EXISTING BUILDING

GENERAL PROVISIONS

Zone LOW DENSITY RESIDENTIAL - R2 City of Hamilton Zoning By-law No. 05-200

ZONING DATA	REQUIRED	EXISTING	PROPOSED
MIN FRONT YARD	4 m	10.01 m	10.01 m
MIN REAR YARD	7.5 m	7.72 m	0.42 m
MIN INTERIOR SIDE YARD	2 m	1.71 m	1.71 m
MIN EXTERIOR SIDE YARD	2 m	1.18 m	0.17 m
MIN LOT AREA	630 sqm	790.15 sqm	790.15 sqm
MIN LOT WIDTH	18 m	24.23 m	24.23 m
MAX LOT COVERAGE	35%	26.51%	32.53%
BUILDING HEIGHT MAX	10.5 m	10.6	10.6 m
MIN LANDSCAPE AREA	40%	73.49%	67.47%

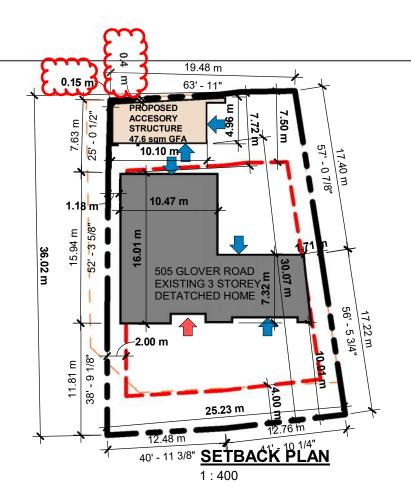
SITE STATISTICS			
DESCRIPTION	AREA (SM)	AREA (SF)	%

LANDSCAPE+DRIVEWAY

LANDSCAPE+DRIVEWAY	533.08 m ²	5,738 ft ²	65.8%
	533.08 m ²	5,738 ft ²	65.8%

LOT COVERAGE

EXISTING	229.52 m²	2,470 ft ²	28.33%
PROPOSED	47.60 m ²	512 ft²	5.88%
	277.12 m²	2,983 ft ²	34.2%
OVERALL SITE	810.20 m ²	8,721 ft ²	100%





Chamberlain Architect Services Limited


5096 South Service Road Suite 103 Burlington, Ontario L7L 5H4

Tel: 905.631.7777 Fax: 905.631.7717

www.chamberlainipd.com

NO.	ISSUED	DATE
	MINOR VARIANCE	2025.02.03





PROJECT NAME

ACCESSORY BUILDING

505 GLOVER RD, STONEY CREEK, HAMILTON, ON

SHEET NAME

SITE PLAN - PROPOSED

PROJECT NO.:

XX

DRAWN BY

Author

PLOT DATE 09/09/11

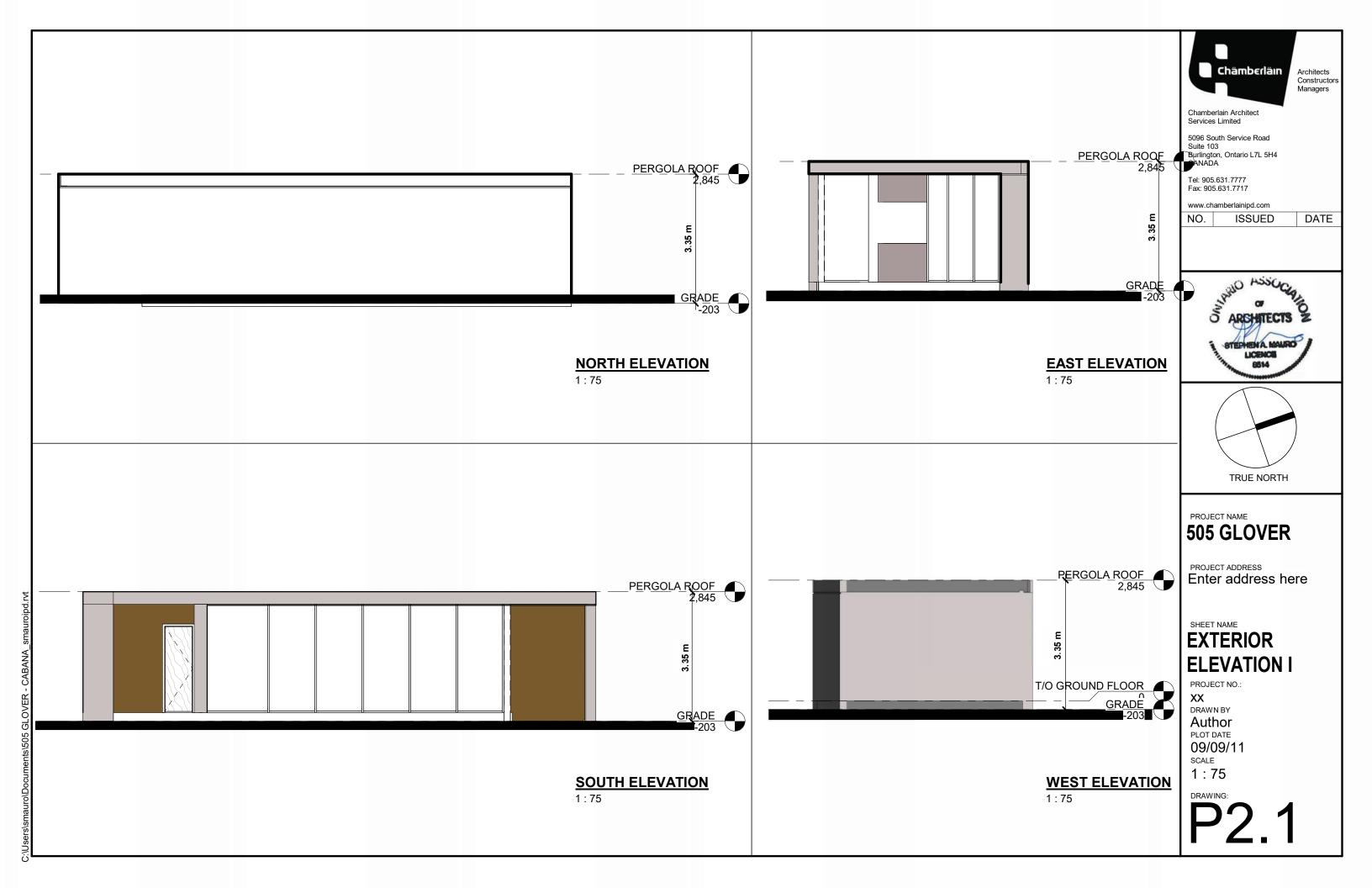
SCALE

As indicated

DRAWIN

P1.2

SITE PLAN 1:200







Chamberlain Architect Services Limited

5096 South Service Road Suite 103 Burlington, Ontario L7L 5H4 CANADA


Tel: 905.631.7777 Fax: 905.631.7717

www.chamberlainipd.com

ISSUED

DATE





PROJECT NAME

ACCESSORY BUILDINGPROJECT ADDRESS

505 GLOVER RD, STONEY CREEK, HAMILTON, ON SHEET NAME

PROPOSED 3D

PROJECT NO.:

XX DRAWN BY Author PLOT DATE 10/04/11 SCALE

EXISTING 3D Copy 1 P3 2



Committee of Adjustment City Hall, 5th Floor, 71 Main St. W., Hamilton, ON L8P4Y5

Phone: (905) 546-2424 ext. 4221

Email: cofa@hamilton.ca

APPLICATION FOR A MINOR VARIANCE/PERMISSION UNDER SECTION 45 OF THE PLANNING ACT

1. APPLICANT INFORMATION

	NAME	MAIIIN	G ADDRESS	
Registered Owners(s)	Milos Manojlovic	MAILIN	O ADDITEO	
Applicant(s)	Milos Manojlovic			
Agent or Solicitor	Stephen Mauro			
1.2 Primary contact		☐ Applica	nt	☑ Owner □ Agent/Solicitor
1.3 Sign should be	sent to	☐ Applica	nt	✓ Owner✓ AgentSolicitor
1.4 Request for dig	tal copy of sign	☑ Yes*	□No	
If YES, provide	email address where sig	gn is to be se	nt	
1.5 All corresponde	nce may be sent by ema	ail	✓ Yes*	□ No
(if applicable).	mail must be included fo Only one email address ses not guarantee all cor	submitted wi	II result in the v	<u> </u>
1.6 Payment type		☐ In perso		☑ Credit over phone*
		☐ Cheque		vide number above

2. LOCATION OF SUBJECT LAND

2.1 Complete the applicable sections:

Municipal Address	505 GLOVER ROAD S			
Assessment Roll Number	251800302038800			
Former Municipality	STONEY CREE	K		
Lot		Concession		
Registered Plan Number	62R-17977	Lot(s)		
Reference Plan Number (s)		Part(s)		

2.2	Are there any easements or restrictive covenants affecting the subject land?
	☐ Yes ☑ No If YES, describe the easement or covenant and its effect:
3.	PURPOSE OF THE APPLICATION
	litional sheets can be submitted if there is not sufficient room to answer the following stions. Additional sheets must be clearly labelled
All c	limensions in the application form are to be provided in metric units (millimetres, metres, hectares
3.1	Nature and extent of relief applied for:
	REDUCE REAR YARD AND SIDE YARD SETBACK TO ALLOW FOR CONSTRUCTION OF POOL CABANA/ACCESSORY STRUCTURE
	☐ Second Dwelling Unit ☐ Reconstruction of Existing Dwelling

3.2 Why it is not possible to comply with the provisions of the By-law?

THERE IS NOT ADEQUATE ROOM TO CONSTRUCT WITHIN THE SETBACK

3.3 Is this an application 45(2) of the Planning Act.

✓ No

☐ Reconstruction of Existing Dwelling

If yes, please provide an explanation:

DESCRIPTION OF SUBJECT LAND AND SERVICING INFORMATION

4.1 Dimensions of Subject Lands:

Lot Frontage	Lot Depth	Lot Area	Width of Street	
25.23 m	36.02 m	790.15 m2	10 m	

4.2 Location of all (Specify distant	buildings and structurice from side, rear and	res on or proposed fo d front lot lines)	r the subject lands:	
Existing:				
Type of Structure	Front Yard Setback	Rear Yard Setback	Side Yard Setbacks	Date of Construction
SINGLE DETACHED DWELLING	10.01	7.72	1.52	01/01/2010
Proposed:				
Type of Structure	Front Yard Setback	Rear Yard Setback	Side Yard Setbacks	Date of Construction
PATIO CABANA	30.07	0.4m	0.15m	05/05/2025
sheets if neces Existing: Type of Structure	ssary): Ground Floor Area	Gross Floor Area	Number of Storeys	Height
SINGLE DETACHED DWELLING	209.47	404.8	3	10.6
	L			
Proposed:				
Type of Structure	Ground Floor Area	Gross Floor Area	Number of Storeys	Height
PATIO CABANA	47.6sm	47.6sm	1	3.35m
✓ publicly ow✓ privately ov4.5 Type of storm	supply: (check appropersed and operated pile vned and operated in drainage: (check appersed and operated steel	ped water system ndividual well propriate boxes)	☐ lake or other ☐ other means ☐ ditches ☐ other means	(specify)

4.6	Type of sewage disposal proposed: (check appropriate box)
	 ✓ publicly owned and operated sanitary sewage ☐ system privately owned and operated individual ☐ septic system other means (specify)
4.7	Type of access: (check appropriate box) ☐ provincial highway ☐ municipal road, seasonally maintained ☐ municipal road, maintained all year
4.8	Proposed use(s) of the subject property (single detached dwelling duplex, retail, factory etc.): SINGLE DETATCHED DWELLING
4.9	Existing uses of abutting properties (single detached dwelling duplex, retail, factory etc.): SINGLE DETACHED DWELLING
7	HISTORY OF THE SUBJECT LAND
7.1	Date of acquisition of subject lands:
7.2	Previous use(s) of the subject property: (single detached dwelling duplex, retail, factory etc) SINGLE DETATCHED DWELLING
7.3	Existing use(s) of the subject property: (single detached dwelling duplex, retail, factory etc) SINGLE DETATCHED DWELLING
7.4	Length of time the existing uses of the subject property have continued:
7.5	What is the existing official plan designation of the subject land?
	Rural Hamilton Official Plan designation (if applicable): n/a
	Rural Settlement Area: n/a
	Urban Hamilton Official Plan designation (if applicable) NEIGHBOURHOODS
	Please provide an explanation of how the application conforms with the Official Plan. THE USE REMAINS, ONLY REDUCTION IN SETBACK IS REQUIRED
7.6	What is the existing zoning of the subject land? R2 - LOW DENSITY
7.8	Has the owner previously applied for relief in respect of the subject property? (Zoning By-lawAmendment or Minor Variance) ☐ Yes ✓ No
	If yes, please provide the file number: R2 - LOW DENSITY

Planning Act?	☐ Yes	☑ No	
If yes, please provide t	, <u>, , , , , , , , , , , , , , , , , , </u>	<u>F</u> 140	
ii yes, picase provide t	ne ne namber.		
			V
ADDITIONAL INFOR	MATION		
ADDITIONAL INFORMAL Number of Dwelling Ur			

11.1 All Applications ✓ Application Fee ✓ Site Sketch ✓ Complete Application form ✓ Signatures Sheet 11.4 Other Information Deemed Necessary Cover Letter/Planning Justification Report Authorization from Council or Director of Planning and Chief Planner to submit application for Minor Variance ☐ Minimum Distance Separation Formulae (data sheet available upon request) ☐ Hydrogeological Assessment Septic Assessment Archeological Assessment ☐ Noise Study ☐ Parking Study

11 COMPLETE APPLICATION REQUIREMENTS