#### **COMMITTEE OF ADJUSTMENT**



City Hall, 5th floor, 71 Main Street West, Hamilton, ON L8P 4Y5
Telephone (905) 546-2424, ext. 4221

E-mail: cofa@hamilton.ca

# NOTICE OF PUBLIC HEARING Minor Variance

### You are receiving this notice because you are either:

- Assessed owner of a property located within 60 metres of the subject property
- Applicant/agent on file, or
- Person likely to be interested in this application

APPLICATION	A-24:258	SUBJECT	476 Book Road East, Ancaster
NO.:		PROPERTY:	
ZONE:	M11 (Airport Prestige	<b>ZONING BY-</b>	Hamilton Zoning By-law 05-200
	Business)	LAW:	

**APPLICANTS:** Owner: Jill Penny & John Penny

Agent: X-Design Inc. c/o Sheri Crawford

The following variances are requested:

- 1. An expansion of the legally established non-conforming single detached dwelling use shall be permitted in the form of a new Additional Dwelling Unit Detached.
- 2. The construction of an Additional Dwelling Unit Detached shall not be considered development or site alteration for the purposes of the ["H37"] holding provision.
- 3. An Additional Dwelling Unit Detached shall be permitted to have a Gross Floor Area of 134.8m<sup>2</sup> instead of the maximum required Gross Floor Area of 75.0m<sup>2</sup>.
- 4. An Additional Dwelling Unit Detached shall be permitted to have a maximum building height of 6.9 m instead of the maximum permitted height of 6.0m

**PURPOSE & EFFECT:** To permit the construction of an Additional Dwelling Unit Detached within the rear yard of an existing Single Detached Dwelling.

#### Notes:

- i. Please note variances 1 and 2 have been provided as it relates to the M11 zone not permitting a Single Detached Dwelling and any expansion to the existing legally established building. The construction of the Additional Dwelling Unit - Detached is considered to be an expansion of the legally established non-conforming use. Furthermore, variance 2 has been provided to address Holding provision 37 which applies to this property.
- ii. Be advised, the proposed Parking Spaces are indicated to be 2.7 metres x 6.0 metres. Please note, as per Section 5.2.1, minimum Parking Space dimensions shall be 2.8 metres x 5.8

#### A-24:258

metres. Should alteration of the proposed Parking area not be possible, additional variances may be required.

Please note, as per Section 5.7.1 a) i), no Parking Spaces shall be required for an Additional Dwelling Unit – Detached. Furthermore, all Parking Spaces provided beyond those that are required under the By-law shall be provided on a permeable surface, such as Gravel or other similar surfaces. As per the drawings provided, the proposed Two (2) Parking Spaces, which are considered to be provided beyond the minimum requirement, would be permitted to be located on the proposed Gravel driveway and is consistent with Section 5.3.4 i).

iii. All development in the City of Hamilton shall comply with the Hamilton Airport Zoning (Height) Regulations established by Transport Canada, which are registered at the local Land Titles Office and which may be amended from time to time. No projections shall be permitted beyond this maximum height.

This Notice must be posted by the owner of any land which contains seven or more residential units so that it is visible to all residents.

This application will be heard by the Committee as shown below:

DATE:	Thursday, March 27, 2025
TIME:	2:40 p.m.
PLACE:	Via video link or call in (see attached sheet for details)
	City Hall Council Chambers (71 Main St. W., Hamilton)
	To be streamed (viewing only) at
	www.hamilton.ca/committeeofadjustment

For more information on this matter, including access to drawings illustrating this request and other information submitted:

- Visit www.hamilton.ca/committeeofadjustment
- Visit Committee of Adjustment staff at 5th floor City Hall, 71 Main St. W., Hamilton

#### **PUBLIC INPUT**

**Written:** If you would like to submit written comments to the Committee of Adjustment you may do so via email or hardcopy. Please see attached page for complete instructions, written comments must be received no later than noon March 25, 2025

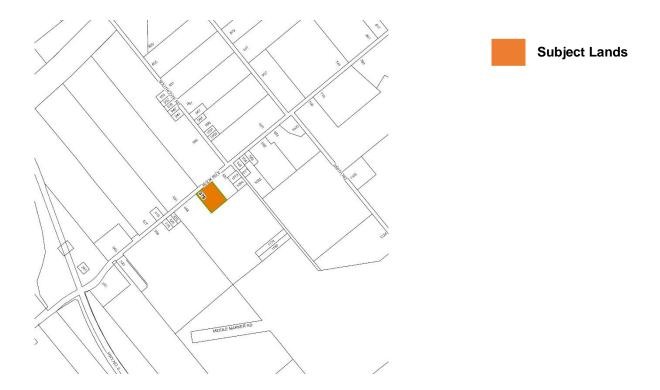
**Orally:** If you would like to speak to this item at the hearing you may do so via video link, calling in, or attending in person. Please see attached page for complete instructions, registration to participate virtually must be received no later than noon March 26, 2025

#### **FURTHER NOTIFICATION**

If you wish to be notified of future Public Hearings, if applicable, regarding A-24:258, you must submit a written request to <a href="mailton.ca">cofa@hamilton.ca</a> or by mailing the Committee of Adjustment, City of Hamilton, 71 Main Street West, 5th Floor, Hamilton, Ontario, L8P 4Y5.

#### A-24:258

If you wish to be provided a Notice of Decision, you must attend the Public Hearing and file a written request with the Secretary-Treasurer by emailing <a href="mailton.ca">cofa@hamilton.ca</a> or by mailing the Committee of Adjustment, City of Hamilton, 71 Main Street West, 5th Floor, Hamilton, Ontario, L8P 4Y5.



DATED: March 10, 2025

Jamila Sheffield, Secretary-Treasurer Committee of Adjustment Information respecting this application is being collected under the authority of the Planning Act, R.S.O., 1990, c. P. 13. All comments and opinions submitted to the City of Hamilton on this matter, including the name, address, and contact information of persons submitting comments and/or opinions, will become part of the public record and will be made available to the Applicant and the general public, and may include posting electronic versions.



#### **COMMITTEE OF ADJUSTMENT**

City Hall, 5th floor, 71 Main Street West, Hamilton, ON L8P 4Y5
Telephone (905) 546-2424, ext. 4221

E-mail: cofa@hamilton.ca

### PARTICIPATION PROCEDURES

#### Written Submissions

Members of the public who would like to participate in a Committee of Adjustment meeting are able to provide comments in writing advance of the meeting. Comments can be submitted by emailing <a href="mailton.ca">cofa@hamilton.ca</a> or by mailing the Committee of Adjustment, City of Hamilton, 71 Main Street West, 5th Floor, Hamilton, Ontario, L8P 4Y5. Comments must be received by noon on the date listed on the Notice of Public Hearing.

Comments are available the Tuesday prior to the Hearing and are available on our website: <a href="https://www.hamilton.ca/committeeofadjustment">www.hamilton.ca/committeeofadjustment</a>

#### **Oral Submissions**

Members of the public are also able to provide oral comments regarding Committee of Adjustment Hearing items by participating Virtually through Webex via computer or phone or by attending the Hearing In-person. Participation Virtually requires pre-registration in advance. Please contact staff for instructions if you wish to make a presentation containing visual materials.

#### 1. Virtual Oral Submissions

Interested members of the public, agents, and owners **must register by noon on the day listed on the Notice of Public Hearing to** participate Virtually.

To register to participate Virtually by Webex either via computer or phone, please contact Committee of Adjustment staff by email <a href="mailton.ca">cofa@hamilton.ca</a>. The following information is required to register: Committee of Adjustment file number, hearing date, name and mailing address of each person wishing to speak, if participation will be by phone or video, and if applicable the phone number they will be using to call in.

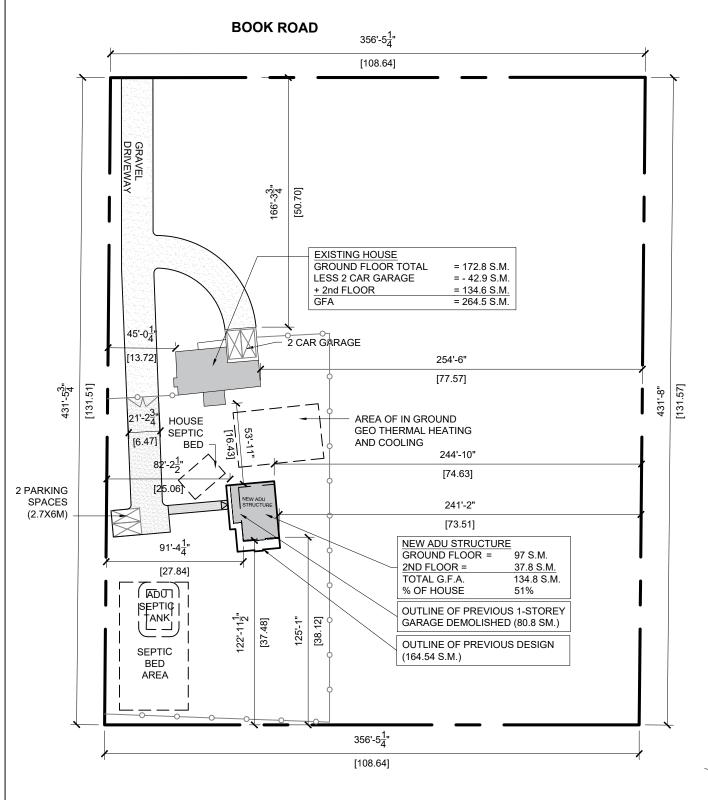
A separate registration for each person wishing to speak is required. Upon registering for a meeting, members of the public will be emailed a link for the Webex meeting one business day before the Hearing. Only those registered will be called upon to speak.

#### 2. In person Oral Submissions

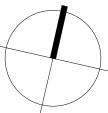
Interested members of the public, agents, and owners who wish to participate in person may attend Council Chambers on the date and time listed on the Notice of Public Hearing. Please note, you will be required to provide your name and address for the record. It is advised that you arrive **no less than 10 minutes** before the time of the Public Hearing as noted on the Notice of Public Hearing.

We hope this is of assistance and if you need clarification or have any questions, please email cofa@hamilton.ca.

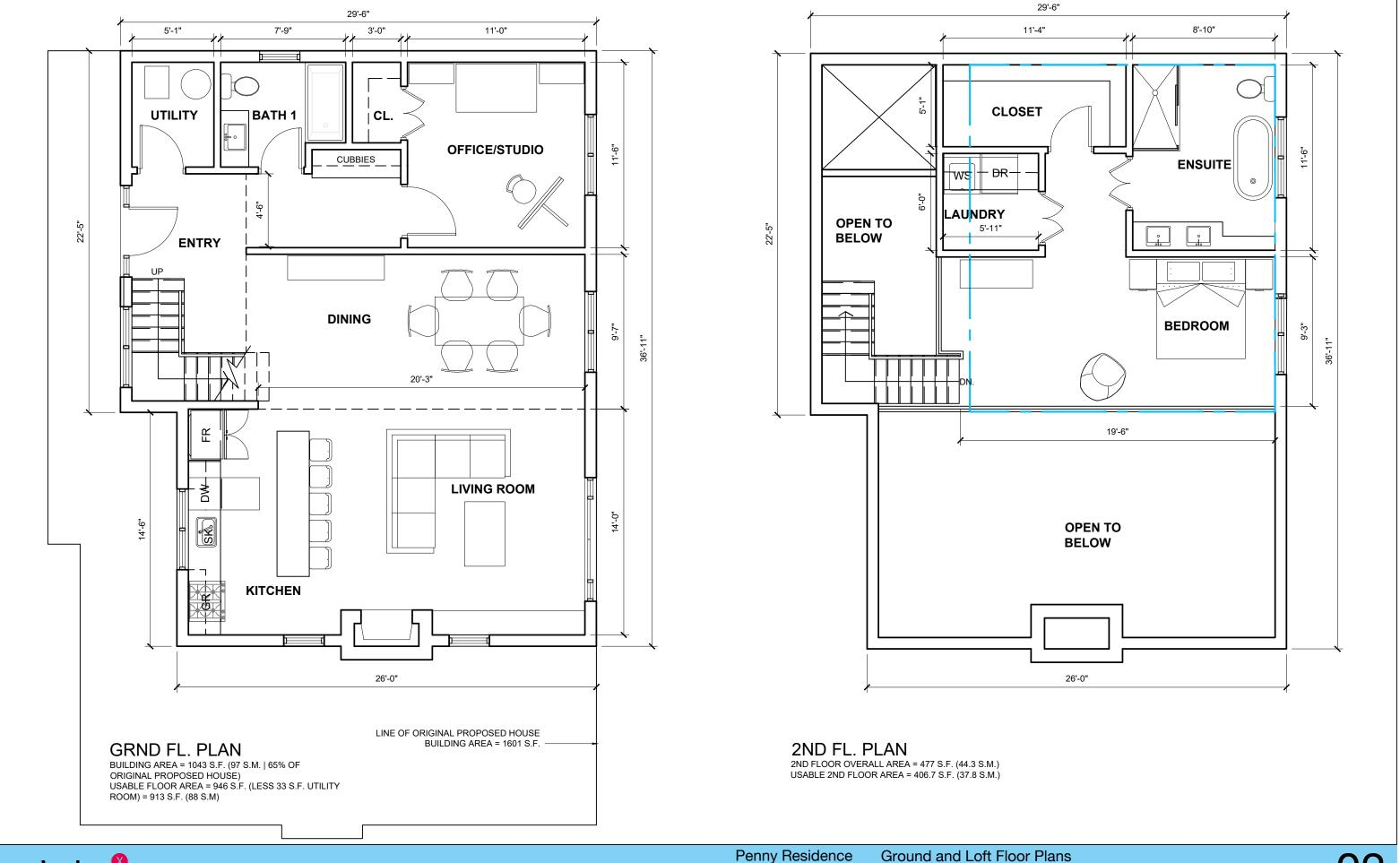
Please note: Webex (video) participation requires either a compatible computer or smartphone and an application (app/program) must be downloaded by the interested party in order to participate. It is the interested party's responsibility to ensure that their device is compatible and operating correctly prior to the Hearing.

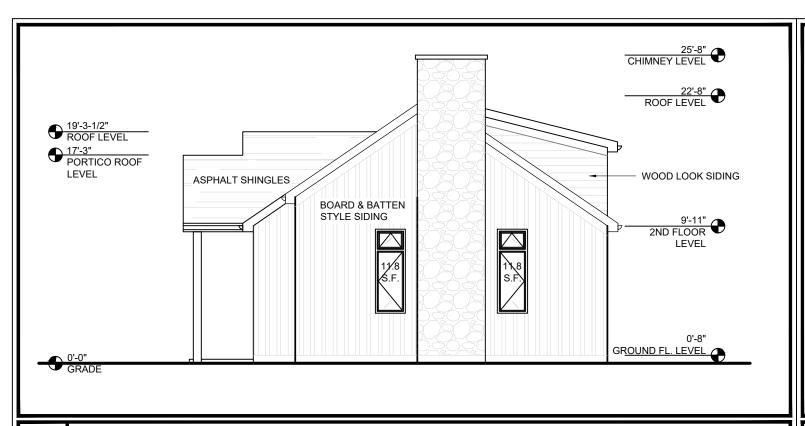


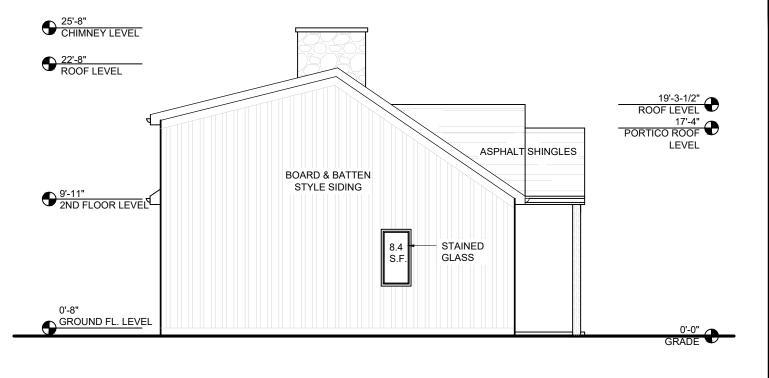
SITE INFORMATION					
DESCRIPTION	BY-LAW	SITE	CofA REQ'D		
ZONING	M11 - AIRPORT PRESTIGE BUSINESS				
LOT AREA	4000 S.M.	4999.8 S.M.	NO		
LOT WIDTH	60 M	108.64 M.	NO		
LOT DEPTH		131.5 M.	NO		
GFA HOUSE		264.5 S.M.	NO		
ADDITIONAL DWELLING UNIT:	05-200, SECTION 4.33.2				
ADU GFA	75 S.M.	134.8 S.M.	YES		
ADU HEIGHT	6 M.	6.9 M	YES		
ADU SIDE YARD	1.2 M.	25.06, 27.84, 74.93 & 73.51M	NO		
ADU DISTANCE FROM DWELLING	4 M. MINIMUM	16.43 M	NO		
ACCESSORY BUILDING REAR YARD	1.2 M.	37.48 & 38.12 M.	NO		
LANDSCAPED AREA	15%	78%	NO		









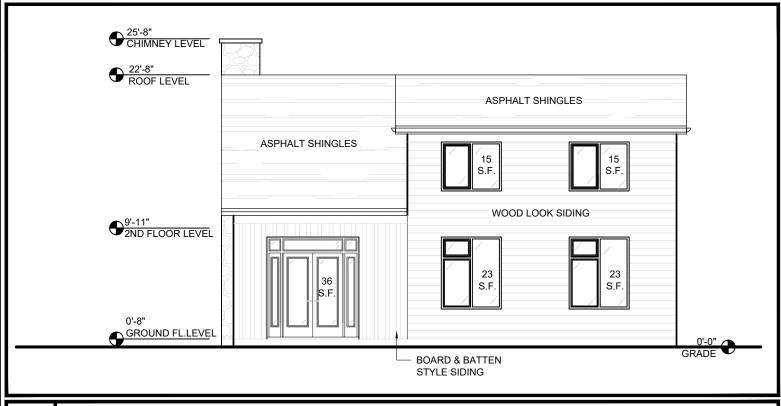


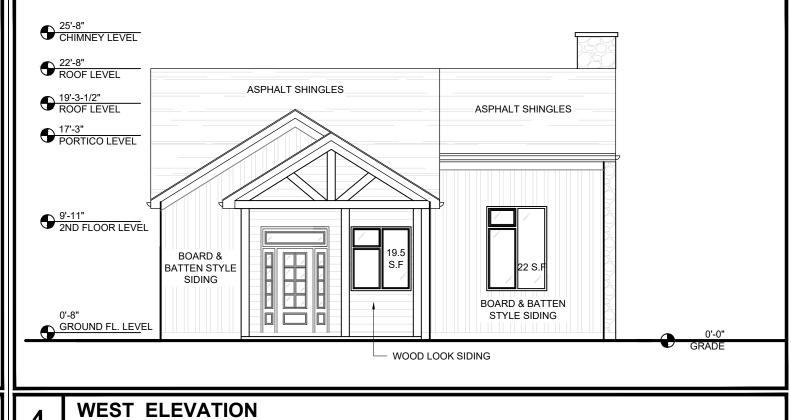
# **SOUTH ELEVATION**

SCALE: 1/8"=1'-0"

NORTH ELEVATION
SCALE: 1/8"=1'-0"

2





**EAST ELEVATION** 

SCALE: 1/8"=1'-0"

Penny Residence Additional Dwelling Unit

SCALE: 1/8"=1'-0"

Exterior Building Elevations
476 Book Rd.E. Ancaster
January 30, 2025



February 13, 2025

#### Committee Of Adjustment City of Hamilton

Ontario

Re: Amendment to Minor Variance Application – Tabled Application - File A:24-258

Our application was tabled at the hearing on January 21<sup>st</sup>, we met with City planners and reviewed our revisions, which are now satisfactory, and we have been advised that they will support our application.

The following are the variances that were originally requested.

- 1. An expansion of the legally established non-conforming single detached dwelling use shall be permitted in the form of a new Additional dwelling units detached.
- 2. The construction of an Additional Dwelling Unit Detached shall not be considered development or site alteration for the purposes of the ["H37"] holding provision.
- 3. An Additional Dwelling Unit Detached shall be permitted to have a Gross Floor Area of 164.6m² instead of the maximum required Gross Floor Area shall not exceed 75m².
- 4. An Additional Dwelling Unit Detached shall be permitted to have a maximum height of 6.9 m instead of the maximum required height of 6.0m.

After working with the assigned City planners, we are amending our application, affecting the 3<sup>rd</sup> variance only. The other variances are still applicable. Variance 3 shall now read:

1. An Additional Dwelling Unit – Detached shall be permitted to have a Gross Floor Area of 134.8m² instead of the maximum required Gross Floor Area shall not exceed 75m².

Attached are the drawings related to the application including revised site plan, floor plans and building elevations.

Sincerely.

Sheri Crawford, Principal

Rev 0 - 190718 X01



Committee of Adjustment

City Hall, 5<sup>th</sup> Floor, 71 Main St. W., Hamilton, ON L8P4Y5

Phone: (905) 546-2424 ext. 4221

Email: cofa@hamilton.ca

# APPLICATION FOR A MINOR VARIANCE/PERMISSION

UNDER SECTION 45 OF THE PLANNING ACT

## 1. APPLICANT INFORMATION

	NAME	MAILING	ADE	RESS		
Registered Owners(s)	Jill Penny & John Penny					
Applicant(s)	X-Design Inc.					
Agent or Solicitor	Sheri Crawford					
.2 Primary contact		☑ Applicant			☐ Owne	er t/Solicitor
.3 Sign should be se		☐ Applicant	:		☑ Owne	er tSolicitor
.4 Request for digita	al copy of sign	✓ Yes*	□ N	•		
If YES, provide e	mail address where sign	is to be sen	t _			
.5 All correspondence	ce may be sent by email		✓ Ye	es*	□ No	
(if applicable). Or	ail must be included for nly one email address su s not guarantee all corre	ibmitted will	result	in the vo	iding of	oplicant/Agent this service.
.6 Payment type		☑ In person ☐ Cheque			☐ Cred	lit over phone*
			*M	ust provi	de numb	er above

#### 2. LOCATION OF SUBJECT LAND

#### 2.1 Complete the applicable sections:

Municipal Address	476 Book Rd. E., Ancaster, ON				
Assessment Roll Number					
Former Municipality	Glanbrook				
Lot		Concession	5		
Registered Plan Number	62R-7955	Lot(s)			
Reference Plan Number (s)		Part(s)	1		

2.2	Are there any easements or restrictive covenants affecting the subject I	and?
	☐ Yes ☑ No	
	If YES, describe the easement or covenant and its effect:	

#### 3. PURPOSE OF THE APPLICATION

Additional sheets can be submitted if there is not sufficient room to answer the following questions. Additional sheets must be clearly labelled

All dimensions in the application form are to be provided in metric units (millimetres, metres, hectares, etc.)

3.1 Nature and extent of relief applied for:

To allow for an increased height of 0.9m (6.9m vs. 6m) and an increased area of 164.54 s.m. versus 75 s.m. on an Additional Dwelling unit in the rear yard of an established residential property.

✓ Second Dwelling Unit	☐ Reconstruction of Existing Dwelling
------------------------	---------------------------------------

3.2 Why it is not possible to comply with the provisions of the By-law?

The owner would like to create a multi-generational property and build this home for their grandchild and spouse and near future great-grandchildren. The current allowable 75 s.m. does not incorporate the needs of the growing family. The existing property is large and can easily accommodate a larger additional home.

3.3 Is this an application 45(2) of the Planning Act.

☑ Yes ☐ No

If yes, please provide an explanation:

The existing single detached dwelling is recognized as a lawfully existing use on the property.

# 4. DESCRIPTION OF SUBJECT LAND AND SERVICING INFORMATION

#### 4.1 Dimensions of Subject Lands:

Lot Frontage	Lot Depth	Lot Area	Width of Street	
108.64m	131.573m	4999.8 s.m.	The state of the s	

Type of Structure	Front Yard Setback	Rear Yard Setback	Side Yard Setbacks	Date of Construction
Single Family Dwelling	50.695m	67.01m	13.723 & 77.58m	04/01/1965
Orango d	L			
Proposed:	Front Yard		Sido Vard	Date of
Type of Structure	Setback	Rear Yard Setback	Side Yard Setbacks	Construction
Additional Dwelling Unit	82.23 m	36.09 m	73.65, 74.93, 26.82 & 24.43m	04/01/2025
Existing: Type of Structure	Ground Floor Area	Gross Floor Area	Number of Storeys	Height
Existing:	T			
Single Family Dwelling	189.5 s.m.			
Olingic Family Dwelling	103.3 \$.111.	359 s.m.	2	6.1 m +/-
Proposed:				
Type of Structure	Ground Floor Area	Gross Floor Area	Number of Storeys	Height
	128.8 s.m.	164.54 s.m.		6.9 m.
Additional Dwelling Unit		104.04 3.111.	2	0.9 III.
Additional Dwelling Unit		104.04 3.111.	2	6.9 m.
Additional Dwelling Unit		104.04 3.111.	2	6.9 m.
Additional Dwelling Unit		104.04 3.111.	2	6.9 m.
	supply: (check approp		2	6.9 m.
.4 Type of water	supply: (check approp	priate box)		
.4 Type of water s	supply: (check approp ned and operated pip vned and operated in	priate box) ped water system	☐ lake or other ☐ other means	water body
.4 Type of water s	ned and operated pip	priate box) ped water system	☐ lake or other	water body
.4 Type of water s ☐ publicly ow ☑ privately ov .5 Type of storm	ned and operated pip vned and operated in drainage: (check app	priate box) ped water system dividual well propriate boxes)	☐ lake or other	water body
.4 Type of water s  ☐ publicly ow ☑ privately ov  .5 Type of storm ☐ publicly ow	ned and operated pip vned and operated in	priate box) ped water system dividual well propriate boxes)	☐ lake or other☐ other means☐	water body (specify)
Type of water s □ publicly ow ☑ privately ov  Type of storm	ned and operated pip vned and operated in drainage: (check app	priate box) ped water system dividual well propriate boxes)	☐ lake or other☐ other means	water body (specify)
I.4 Type of water s  ☐ publicly ow ☐ privately ov  I.5 Type of storm ☐ publicly ow	ned and operated pip vned and operated in drainage: (check app	priate box) ped water system dividual well propriate boxes)	☐ lake or other☐ other means☐	water body (specify)

4.6	Type of sewage disposal proposed: (check appropriate box)
	<ul> <li>□ publicly owned and operated sanitary sewage</li> <li>☑ system privately owned and operated individual</li> <li>□ septic system other means (specify)</li> </ul>
4.7	Type of access: (check appropriate box)  ☐ provincial highway ☐ municipal road, seasonally maintained ☐ municipal road, maintained all year  ☐ municipal road, maintained all year
4.8	Proposed use(s) of the subject property (single detached dwelling duplex, retail, factory etc.):
	Existing single family home to remain with additional dwelling unit in rear yard.
4.9	Existing uses of abutting properties (single detached dwelling duplex, retail, factory etc.):
	Single detached dwellings
7	HISTORY OF THE SUBJECT LAND
7.1	Date of acquisition of subject lands: 1965
7.2	Previous use(s) of the subject property: (single detached dwelling duplex, retail, factory etc)
	No previous uses other than residential and agricultural
7.3	Existing use(s) of the subject property: (single detached dwelling duplex, retail, factory etc)
	Single Detached Dwelling
7.4	Length of time the existing uses of the subject property have continued:  100 + years
7.5	What is the existing official plan designation of the subject land?
	Rural Hamilton Official Plan designation (if applicable):
	Rural Settlement Area:
	Urban Hamilton Official Plan designation (if applicable) Airport Employment Growth
	Please provide an explanation of how the application conforms with the Official Plan.  With overall objectives such as plantings and natural features surrounding the building as well as utilizing existing driveways and the area in which an accessory building once existed, this home with rear ADU maintains the agricultural and natural land within the property. The ADU Architecture contains natural cladding and compliments the existing home.
7.6	What is the existing zoning of the subject land? M11 Airport Prestige Business
7.8	Has the owner previously applied for relief in respect of the subject property?  (Zoning By-lawAmendment or Minor Variance)  ✓ Yes □ No
	If yes, please provide the file number: $\Delta N/\Delta : 23:95$

7.9	Is the subject property the subject of a c	current applica	ation for consent under	Section 53 of the
	Planning Act? □ Ye	s 🗸	] No	
	If yes, please provide the file number:			
8	ADDITIONAL INFORMATION			
8.1	Number of Dwelling Units Existing: 1			
8.2	Number of Dwelling Units Proposed: 1			
8.3	Additional Information (please include se	eparate sheet	if needed):	

# 11.1 All Applications ✓ Application Fee ✓ Site Sketch ✓ Complete Application form ✓ Signatures Sheet 11.4 Other Information Deemed Necessary Cover Letter/Planning Justification Report Authorization from Council or Director of Planning and Chief Planner to submit application for Minor Variance Minimum Distance Separation Formulae (data sheet available upon request) ☐ Hydrogeological Assessment Septic Assessment Archeological Assessment Noise Study Parking Study

COMPLETE APPLICATION REQUIREMENTS