# **COMMITTEE OF ADJUSTMENT**



City Hall, 5<sup>th</sup> floor, 71 Main Street West, Hamilton, ON L8P 4Y5 Telephone (905) 546-2424, ext. 4221 E-mail: <u>cofa@hamilton.ca</u>

# NOTICE OF PUBLIC HEARING Minor Variance

#### You are receiving this notice because you are either:

- Assessed owner of a property located within 60 metres of the subject property
- Applicant/agent on file, or
- Person likely to be interested in this application

APPLICATION NO.:	A-25:025	SUBJECT PROPERTY:	856 Concession 5 West, Flamborough
ZONE:	A2 (Rural) Zone and P7 (Conservation/Hazard Land Rural) Zone	ZONING BY- LAW:	Hamilton Zoning By-law 05-200, as Amended

APPLICANTS: Owner: Sarah Butler & Steve Lamain

The following variances are requested:

- 1 An Accessory Building shall be permitted to be constructed whereas no new buildings or structures shall be permitted in a P7 Zone.
- 2 A maximum building height of 7.1 metres shall be permitted for an Accessory Building instead of the maximum permitted building height of 4.5 metres for all Accessory Buildings.
- 3 A maximum of 303.0 square metres combined lot coverage of all Accessory Buildings shall be permitted not exceed 45.0 square metres or 7.5% of the lot area, whichever is the lesser.

**PURPOSE & EFFECT:** To construct an Accessory Building (Pole Barn) within the rear yard of an existing single detached dwelling

#### Notes:

- i. Please be advised that a portion of this property is within an area regulated by Hamilton Conservation Authority. Please contact (905) 525-2181 or <u>nature@conservationhamilton.ca</u> prior to any development.
- ii. The lands are located within or adjacent to an Environmentally Sensitive Area (ESA: Hayesland) and are subject to Site Plan Control. For further information, please contact Development Planning at (905) 546-2424 extension 1355 or email <u>pd.generalinguiry@hamilton.ca</u>.

This Notice must be posted by the owner of any land which contains seven or more residential units so that it is visible to all residents.

This application will be heard by the Committee as shown below:

DATE:	Thursday, March 27, 2025
TIME:	2:45 p.m.
PLACE:	Via video link or call in (see attached sheet for details)
	City Hall Council Chambers (71 Main St. W., Hamilton)
	To be streamed (viewing only) at
	www.hamilton.ca/committeeofadjustment

For more information on this matter, including access to drawings illustrating this request and other information submitted:

- Visit www.hamilton.ca/committeeofadjustment
- Visit Committee of Adjustment staff at 5<sup>th</sup> floor City Hall, 71 Main St. W., Hamilton

#### PUBLIC INPUT

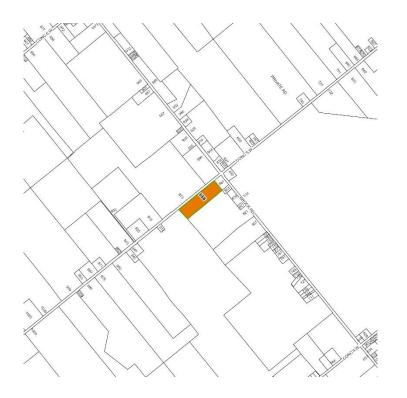
**Written:** If you would like to submit written comments to the Committee of Adjustment you may do so via email or hardcopy. Please see attached page for complete instructions, written comments must be received no later than noon March 25, 2025

**Orally:** If you would like to speak to this item at the hearing you may do so via video link, calling in, or attending in person. Please see attached page for complete instructions, registration to participate virtually must be received no later than noon March 26, 2025

#### FURTHER NOTIFICATION

If you wish to be notified of future Public Hearings, if applicable, regarding A-25:025, you must submit a written request to <u>cofa@hamilton.ca</u> or by mailing the Committee of Adjustment, City of Hamilton, 71 Main Street West, 5th Floor, Hamilton, Ontario, L8P 4Y5.

If you wish to be provided a Notice of Decision, you must attend the Public Hearing and file a written request with the Secretary-Treasurer by emailing <u>cofa@hamilton.ca</u> or by mailing the Committee of Adjustment, City of Hamilton, 71 Main Street West, 5th Floor, Hamilton, Ontario, L8P 4Y5.



Subject Lands

DATED: March 10, 2025

Jamila Sheffield, Secretary-Treasurer Committee of Adjustment Information respecting this application is being collected under the authority of the Planning Act, R.S.O., 1990, c. P. 13. All comments and opinions submitted to the City of Hamilton on this matter, including the name, address, and contact information of persons submitting comments and/or opinions, will become part of the public record and will be made available to the Applicant and the general public, and may include posting electronic versions.

# COMMITTEE OF ADJUSTMENT



City Hall, 5<sup>th</sup> floor, 71 Main Street West, Hamilton, ON L8P 4Y5 Telephone (905) 546-2424, ext. 4221 E-mail: <u>cofa@hamilton.ca</u>

# PARTICIPATION PROCEDURES

# Written Submissions

Members of the public who would like to participate in a Committee of Adjustment meeting are able to provide comments in writing advance of the meeting. Comments can be submitted by emailing <u>cofa@hamilton.ca</u> or by mailing the Committee of Adjustment, City of Hamilton, 71 Main Street West, 5th Floor, Hamilton, Ontario, L8P 4Y5. **Comments must be received by noon on the date listed on the Notice of Public Hearing.** 

Comments are available the Tuesday prior to the Hearing and are available on our website: <a href="http://www.hamilton.ca/committeeofadjustment">www.hamilton.ca/committeeofadjustment</a>

# **Oral Submissions**

Members of the public are also able to provide oral comments regarding Committee of Adjustment Hearing items by participating Virtually through Webex via computer or phone or by attending the Hearing In-person. Participation Virtually requires pre-registration in advance. Please contact staff for instructions if you wish to make a presentation containing visual materials.

# 1. Virtual Oral Submissions

Interested members of the public, agents, and owners **must register by noon on the day listed on the Notice of Public Hearing to** participate Virtually.

To register to participate Virtually by Webex either via computer or phone, please contact Committee of Adjustment staff by email <u>cofa@hamilton.ca</u>. The following information is required to register: Committee of Adjustment file number, hearing date, name and mailing address of each person wishing to speak, if participation will be by phone or video, and if applicable the phone number they will be using to call in.

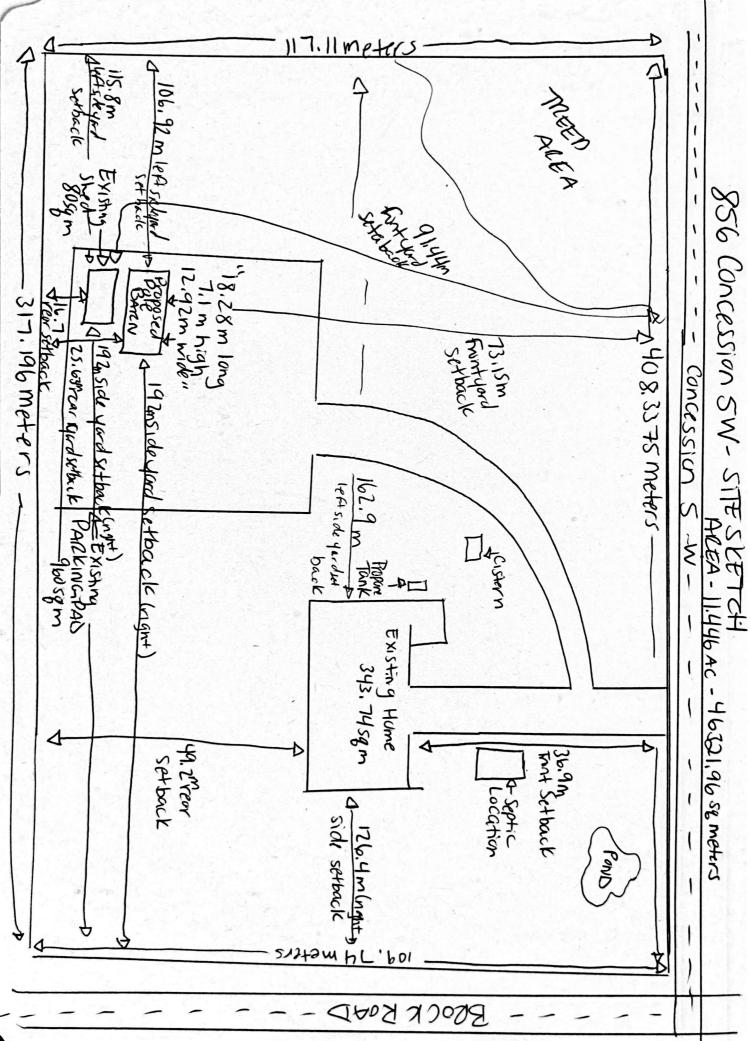
A separate registration for each person wishing to speak is required. Upon registering for a meeting, members of the public will be emailed a link for the Webex meeting one business day before the Hearing. Only those registered will be called upon to speak.

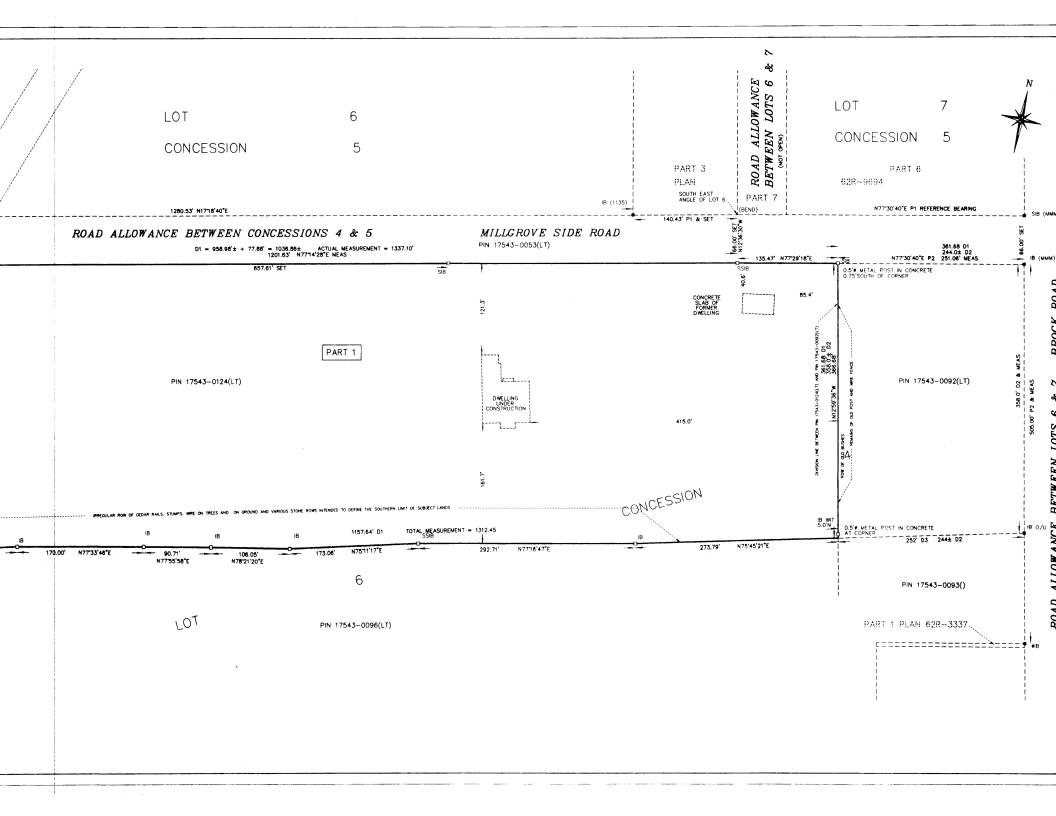
# 2. In person Oral Submissions

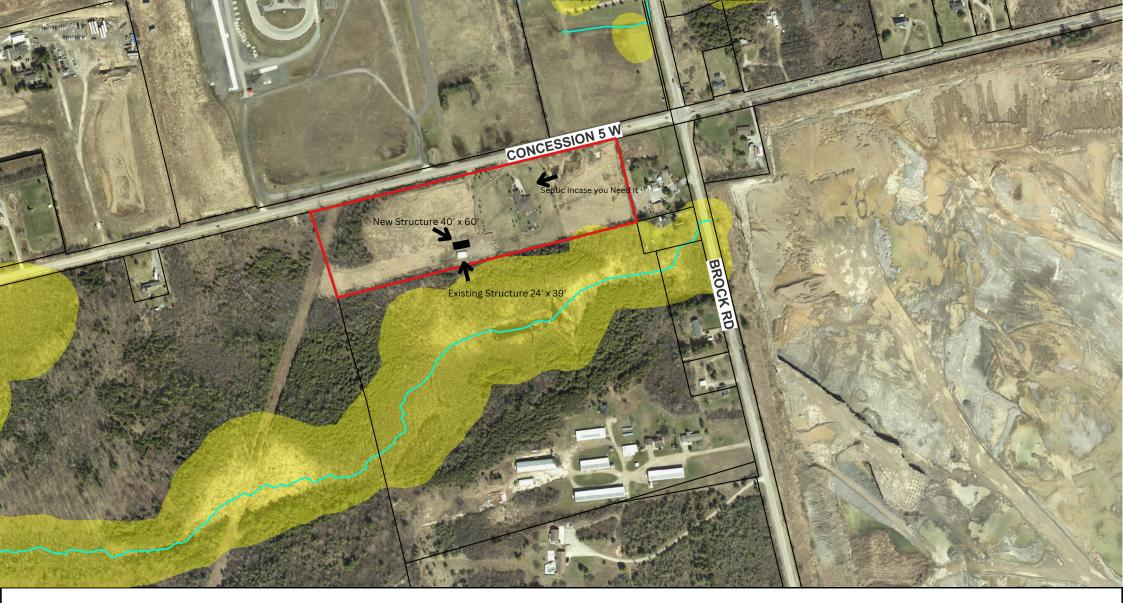
Interested members of the public, agents, and owners who wish to participate in person may attend Council Chambers on the date and time listed on the Notice of Public Hearing. Please note, you will be required to provide your name and address for the record. It is advised that you arrive **no less than 10 minutes** before the time of the Public Hearing as noted on the Notice of Public Hearing.

We hope this is of assistance and if you need clarification or have any questions, please email <u>cofa@hamilton.ca</u>.

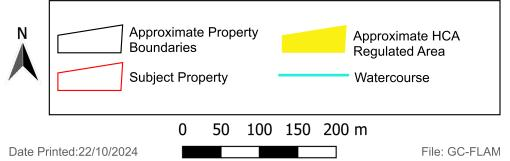
Please note: Webex (video) participation requires either a compatible computer or smartphone and an application (app/program) must be downloaded by the interested party in order to participate. It is the interested party's responsibility to ensure that their device is compatible and operating correctly prior to the Hearing.







856 Concession 5 W, Hamilton (Flamborough)





Base Mapping supplied by the City of Hamilton and the Ministry of Natural Resources and Forestry. © 2018 Queen's Printer for Ontario, City of Hamilton and Teranet Land Information Services Inc. and its licensors. THIS IS NOT A PLAN OF SURVEY.

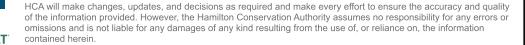
Hamilton

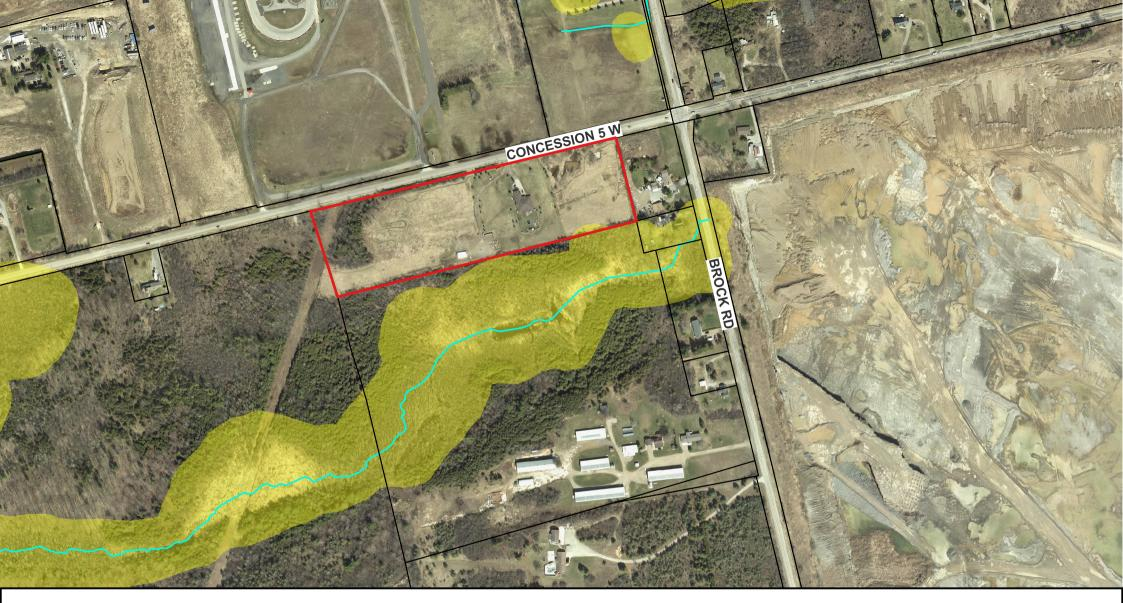


THIS MAPPING IS A SCREENING TOOL ONLY.

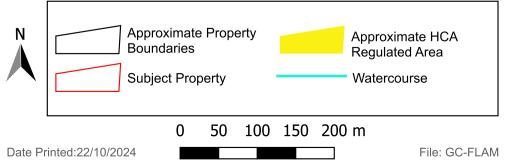
The regulated area must be confirmed through consultation with HCA staff.

This map may not be reproduced without permission.





856 Concession 5 W, Hamilton (Flamborough)





Base Mapping supplied by the City of Hamilton and the Ministry of Natural Resources and Forestry. © 2018 Queen's Printer for Ontario, City of Hamilton and Teranet Land Information Services Inc. and its licensors. THIS IS NOT A PLAN OF SURVEY. THIS MAPPING IS A SCREENING TOOL ONLY.

The regulated area must be confirmed through consultation with HCA staff.

This map may not be reproduced without permission.



HCA will make changes, updates, and decisions as required and make every effort to ensure the accuracy and quality of the information provided. However, the Hamilton Conservation Authority assumes no responsibility for any errors or omissions and is not liable for any damages of any kind resulting from the use of, or reliance on, the information contained herein.



Committee of Adjustment City Hall, 5<sup>th</sup> Floor, 71 Main St. W., Hamilton, ON L8P4Y5

Phone: (905) 546-2424 ext. 4221 Email: <u>cofa@hamilton.ca</u>

# **APPLICATION FOR A MINOR VARIANCE/PERMISSION**

UNDER SECTION 45 OF THE PLANNING ACT

# 1. APPLICANT INFORMATION

	NAME	MAILING	G ADDRESS	
Registered Owners(s)	Sarah Butler &Steve Lamai	in		
Applicant(s)	Sarah Butler Stephen Lamain			
Agent or Solicitor	N/A			
.2 Primary contact		Applican	t	<ul> <li>☑ Owner</li> <li>☑ Agent/Solicitor</li> </ul>
.3 Sign should be so	ent to	☐ Applican	t	☑ Owner ☐ AgentSolicitor
.4 Request for digita	al copy of sign	✓ Yes*	□ No	
lf YES, provide e	mail address where sig	n is to be ser	t sarah.butle	r@live.ca
.5 All corresponden	ce may be sent by emai	il	☑ Yes*	□ No
(if applicable). Or	nail must be included for nly one email address s s not guarantee all corr	ubmitted will	result in the v	0
.6 Payment type		☐ In persor ☐ Cheque	905 320 29	<ul> <li>✓ Credit over phone*</li> <li>960</li> <li>ride number above</li> </ul>

# 2. LOCATION OF SUBJECT LAND

Municipal Address	856 Concession 5W, Waterdown Ontario L8B0L5		
Assessment Roll Number	251830241002400		
Former Municipality	Flamborough		
Lot	6	Concession	4
Registered Plan Number	62R15294	Lot(s)	
Reference Plan Number (s)		Part(s)	

2.2 Are there any easements or restrictive covenants affecting the subject land?

🗹 Yes 🗌 No

If YES, describe the easement or covenant and its effect:

Believe Sun Pipe in very top of north west corner of property.

#### 3. PURPOSE OF THE APPLICATION

# Additional sheets can be submitted if there is not sufficient room to answer the following questions. Additional sheets must be clearly labelled

All dimensions in the application form are to be provided in metric units (millimetres, metres, hectares, etc.)

#### 3.1 Nature and extent of relief applied for:

Relief requested to permit a builiding height of 7.1 meters, exceeding zoning by law by 1.1 meters for external pole barn/storage builidng.

Second Dwelling Unit	Reconstruction of Existing Dwelling
----------------------	-------------------------------------

□ Yes

#### 3.2 Why it is not possible to comply with the provisions of the By-law?

Additional height required to have a full attic space for extra storage due home having no basement or storage space. Will not obstruct views, reduce light or negativly impact neighboring properties.

3.3 Is this an application 45(2) of the Planning Act.

🗹 No

If yes, please provide an explanation:

#### 4. DESCRIPTION OF SUBJECT LAND AND SERVICING INFORMATION

#### 4.1 Dimensions of Subject Lands:

Lot Frontage	Lot Depth	Lot Area	Width of Street
408.3375 Metres	117.11 Metres	46321.955562 sqm	20.1168 Metres

APPLICATION FOR A MINOR VARIANCE/PERMISSION (January 1, 2024)

Doc ID: c315fb98cb756d51c4390fae358f74de4acd9b9c

Page 2 of 8

# 4.2 Location of all buildings and structures on or proposed for the subject lands: (Specify distance from side, rear and front lot lines)

Existing:

Type of Structure	Front Yard Setback	Rear Yard Setback	Side Yard Setbacks	Date of Construction
Existing Home	36.9 Metres	49.2 Metres	126.4 Metres	05012000
Existing Shed	91.44 Metres	10.7 Metres	192 Metres	06302000
Existing Home	36.9M	49.2M	126.4M (R) 162.9M (L)	05012000
Existing Shed	91.44M	16.7M	192M (R) 115.8M (L)	06302000

Proposed:

Type of Structure	Front Yard Setback	Rear Yard Setback	Side Yard Setbacks	Date of Construction
Dolo Dorr		05.00		00010005
	75.15 Metres	23.03	102 MOURS	02012025
Pole Barn	73.15M	25.63M	192M (R) 106.92M (L)	03012025

4.3. Particulars of all buildings and structures on or proposed for the subject lands (attach additional sheets if necessary):

Existing:

Type of Structure	Ground Floor Area	Gross Floor Area	Number of Storeys	Height
Existing Home	343.74 sqm	343.74 sqm	1	9.1M
Existing Shed	80sqm	80sqm	1	4.6M

Proposed:

Type of Structure	Ground Floor Area	Gross Floor Area	Number of Storeys	Height
Pole Barn	222.96sqm	222.96sqm	2	7.1

- 4.4 Type of water supply: (check appropriate box)
   ☐ publicly owned and operated piped water system
   ☐ privately owned and operated individual well
- 4.5 Type of storm drainage: (check appropriate boxes)
  ☐ publicly owned and operated storm sewers
  ☐ swales

	lake or other water body
~	other means (specify)

Cistern

✓ ditches

☐ other means (specify)

Docusign Envelope ID: 2069C843-C1A2-4DB3-998E-4E20A47D7C25

- 4.6 Type of sewage disposal proposed: (check appropriate box)
  - publicly owned and operated sanitary sewage
  - system privately owned and operated individual
  - septic system other means (specify)

Septic

- 4.7 Type of access: (check appropriate box)
  - provincial highway
  - municipal road, seasonally maintained
  - municipal road, maintained all year

right of way	
other public road	

- 4.8 Proposed use(s) of the subject property (single detached dwelling duplex, retail, factory etc.): Residentail single detached dwelling with a Pole Barn for Additional Storeage, plant butterfly-friendly grasses and flowers to restore the natural areas, and we will be establishing beehives to support local biodiversity.
- 4.9 Existing uses of abutting properties (single detached dwelling duplex, retail, factory etc.):

Quarry, Single Detached Dwelling, Race Track, Dog Training Facility

#### 7 HISTORY OF THE SUBJECT LAND

7.1 Date of acquisition of subject lands:

Stephen and I purchased the home on December 3rd, 2024

- 7.2 Previous use(s) of the subject property: (single detached dwelling duplex, retail, factory etc) Residential single detached dwelling
- 7.3 Existing use(s) of the subject property: (single detached dwelling duplex, retail, factory etc) Residential Single detached dwelling
- 7.4 Length of time the existing uses of the subject property have continued:

24 Years To the best of my knowledge

7.5 What is the existing official plan designation of the subject land?

Rural Hamilton Official Plan designation (if applicable): Rural

Rural Settlement Area:

Rural

Urban Hamilton Official Plan designation (if applicable)

Please provide an explanation of how the application conforms with the Official Plan.

It will confirm with an aesthetic fit complementing the rural landscape. As well with agriculture support to store items for our beehives. Low environmental impact, pole barn is a very clean simple structure.

- 7.6 What is the existing zoning of the subject land? A2 & P7
- 7.8 Has the owner previously applied for relief in respect of the subject property? (Zoning By-lawAmendment or Minor Variance) □Yes
  - No No

If yes, please provide the file number: A2 & P7

APPLICATION FOR A MINOR VARIANCE/PERMISSION (January 1, 2024)

Page 4 of 8

7.9 Is the subject property the subject of a current application for consent under Section 53 of the *Planning Act*?

If yes, please provide the file number:

#### 8 ADDITIONAL INFORMATION

8.1	Number of Dwelling Units Existing:	2
8.2	Number of Dwelling Units Proposed:	1

#### 8.3 Additional Information (please include separate sheet if needed):

I have contacted COA, Zoning Division, Planning Division and Conservation of Hamilton to ensure I was adhering to all protocols. We are hoping to construct a pole barn on our property, primarily for personal use. Due to the lack of a basement, we require additional storage space and believe this barn would be a suitable solution. The proposed out building would be 40° x 60° with a peak height of 7.1 meters. We understand the requirement of max height being 6 meters however due to lack of storage and attic size we are hoping for is what brings us here today. We have no homes that would be affected by our height stretching 1.1 meters taller and to complement the construction, we plan to plant butterfly-friendly grasses and flowers to restore the natural areas, and we will be establishing beehives to support local biodiversity. Our hives will aid in the production of honey, contribute to the pollination of nearby crops, and help combat colony collapse disorder. Additionally, we plan to plant multiple trees to further rehabilitate the surrounding environment and community.

We have spoken with Mikiya Hobbs who confirmed via email "Thank you for your inquiry. I can confirm that a portion of the subject property is regulated by the Hamilton Conservation Authority (HCA) pursuant to the Conservation Authorities Act, R.S.O. 1990 and Ontario Regulation 41/24 (Prohibited Activities, Exemptions and Permits) due to the proximity of the property to a wetland. Any development activity (including construction, fill placement, and/or grading activities) that falls within HCA's regulated areas will require written permission from HCA. Based on the picture you included in your email (see attached) and mapping available to HCA staff, it appears that the development is proposed to be outside of the area regulated by HCA. Therefore, written permission from HCA is not required for the proposed works. HCA has no objections to the municipality issuing of a building permit for the proposed work. Please accept this email as confirmation of consultation with HCA regarding the proposed pole barn construction at 856 Concession 5 W, Flamborough."

I have attached all emails, drawings and site sketch. Anything else please reach out. We look forward to hearing from you!

# 11 COMPLETE APPLICATION REQUIREMENTS

- 11.1 All Applications
  - Application Fee
  - Site Sketch
  - Complete Application form
  - Signatures Sheet
- 11.4 Other Information Deemed Necessary

~	C
~	C

- Cover Letter/Planning Justification Report
- Authorization from Council or Director of Planning and Chief Planner to submit application for Minor Variance
- Minimum Distance Separation Formulae (data sheet available upon request)
- Hydrogeological Assessment
- Septic Assessment



- ] Noise Study
- Parking Study